# **Automated Detection of Salvin's Albatrosses: Improving Deep Learning Tools for Aerial Wildlife Surveys**

Mitchell Rogers<sup>1\*</sup> Theo Thompson<sup>2</sup> Isla Duporge<sup>3</sup> Johannes Fischer<sup>4</sup> Klemens Pütz<sup>5</sup> Thomas Mattern<sup>2,6,7</sup> Bing Xue<sup>1</sup> Mengjie Zhang<sup>1</sup>

<sup>1</sup>Centre for Data Science and Artificial Intelligence, Victoria University of Wellington, New Zealand

<sup>2</sup>Department of Zoology, University of Otago, New Zealand

<sup>3</sup>Department of Ecology and Evolutionary Biology, Princeton University, U.S.A

<sup>4</sup>Marine Bycatch and Threats – Department of Conservation, New Zealand

<sup>5</sup>Antarctic Research Trust, Bremervörde, Germany

<sup>6</sup>The Tawaki Trust, Dunedin, New Zealand

<sup>7</sup>Global Penguin Society, Puerto Madryn, Chubut, Argentina

## **Abstract**

Recent advancements in deep learning and aerial imaging have transformed wildlife monitoring, enabling researchers to survey wildlife populations at unprecedented scales. Unmanned Aerial Vehicles (UAVs) provide a costeffective means of capturing high-resolution imagery, particularly for monitoring densely populated seabird colonies. In this study, we assess the performance of a generalpurpose avian detection model, BirdDetector, in estimating the breeding population of Salvin's albatross (Thalassarche salvini) on the Bounty Islands, New Zealand. Using drone-derived imagery, we evaluate the model's effectiveness in both zero-shot and fine-tuned settings, incorporating enhanced inference techniques and stronger augmentation methods. Our findings indicate that while applying the model in a zero-shot setting offers a strong baseline, fine-tuning with annotations from the target domain and stronger image augmentation leads to marked improvements in detection accuracy. These results highlight the potential of leveraging pre-trained deep-learning models for species-specific monitoring in remote and challenging environments.

## 1. Introduction

Advances in machine learning and aerial imaging techniques have greatly enhanced the scale and efficiency at which ecological data can be analysed [38]. One of the most

significant applications is the automation of population counts, a traditionally time-consuming process [14, 17]. Automating population counts not only improves efficiency but also frees up resources for other critical forms of data collection during fieldwork.

It is possible to use very high-resolution satellite imagery to monitor animal populations at large spatial scales, as demonstrated for African elephants [12], Migratory wildebeest [41] and numerous species of whales [10, 16], amongst others. However, smaller species that cannot be individually identified in satellite imagery, such as penguins and other seabirds, often require indirect estimation methods. These include detecting environmental indicators like guano stains [4, 26] or counting white dots, which are inferred to be the nesting birds [6, 15, 35].

Unmanned Aerial Vehicles (UAVs) provide a valuable alternative to satellites for capturing high-resolution imagery of wildlife over large areas, offering a more flexible and cost-effective approach than traditional ground surveys while covering broader regions [13, 25]. Although UAVs cannot match the vast spatial coverage of satellites, they provide superior detail, making them particularly useful for monitoring wildlife populations that are difficult to detect from space.

Deep learning is essential in UAV surveys as it enables automated processing of the vast image datasets these surveys generate, facilitating timely and accurate assessments of populations [8, 9]. In addition, drone-based automated counts have been shown to surpass the accuracy of observer-based counts [21]. In the context of bird detection, the Bird-Detector model [40], a general-purpose detector trained on

<sup>\*</sup>Corresponding author: mitchell.rogers@vuw.ac.nz

datasets of many bird species, has demonstrated strong performance in both zero-shot settings, where birds are identified in a new environment without additional training, and fine-tuned settings using small amounts of domain-specific data. This generalisability reduces the annotation burden, making it easier to adapt the model for new ecological monitoring tasks, and makes BirdDetector more suitable for small bird datasets than training other common object detection models from scratch, such as the YOLO family of models [29, 32] or R-CNN models [22, 36].

This study improves on the BirdDetector model [40] and builds upon previous drone-based seabird population counting efforts [18, 30, 33] to develop a high-precision object detection model for estimating dense breeding populations of Salvin's albatross (Thalassarche salvini). Endemic to New Zealand, Salvin's albatross is classified as "Vulnerable" by the IUCN [23] facing persistent threats such as incidental bycatch in commercial fisheries [1, 37]. While existing models like BirdDetector perform well after fine-tuning, their accuracy can be further enhanced through stronger data augmentation strategies and optimised inference techniques. Developing improved drone-based population counting methods is essential to provide accurate and timely assessments of population size and trends, to ultimately support more effective conservation efforts for this threatened species [34]. This species presents a particularly strong use case for this method, as it inhabits remote islands that are difficult to access, limiting fieldwork opportunities. Accelerating data collection through automated approaches allows ecologists to focus on gathering other critical field data rather than conducting manual counts. The combination of UAVs and deep learning-based post-processing is especially valuable in these remote environments.

# 2. Data Overview

This study focuses on eight granite islets in the Bounty Islands archipelago: Depot, Funnel, MollyCap, Penguin, Proclamation, Ruatara, Spider, and Tunnel Islands. The locations of these islands are shown in Fig. 1b. Orthomosaic drone images of the Bounty Islands were collected by the Tawaki project [31], accompanied by manual point annotations for Salvin's albatrosses provided by multiple different annotators. For more details about the data collection process, see the previous work by Mattern et al. [30]. Different from this previous study, a single set of annotations was selected per island by visually identifying the set with the most comprehensive coverage (i.e., the fewest missed albatrosses). While individual albatrosses were rarely missed due to their size, some parts of the island images were inadvertently missed by some annotators. Random tiles were also checked for errors.

Point-based annotations were used due to their lower annotation effort compared to segmentation masks or bounding boxes, and their alignment with standard workflows of ecologists, in which individuals are manually counted using point annotations in image-based surveys. However, as observed in previous studies, inter-observer variability introduced some degree of noise [6]. Additionally, annotations were occasionally offset from the centre of the individuals, reflecting the variability associated with manual labelling. These annotations were not originally designed for training deep learning models, and producing more precise, model-ready bounding-box annotations at this scale would require extensive manual effort spanning multiple days [33].

To adapt these point annotations for object detection, pseudo-bounding boxes were generated by centring a  $50 \times 50$ -pixel square on each annotated point. This box size was selected to match the approximate size of albatrosses in the imagery. Figure 1c illustrates examples of these bounding boxes. While most ground-truth boxes closely align with individual birds, minor deviations occur in some cases. Each orthomosaic image was divided into non-overlapping supertiles measuring  $1500 \times 1500$  pixels. The non-overlapping tiling strategy was employed to prevent data leakage between training and test sets. Only supertiles containing at least one annotation were retained, resulting in a final dataset of 571 tiles encompassing 66,635 annotated birds.

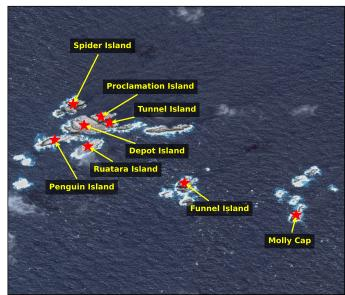
# 3. Models and Analysis

We used the BirdDetector model [40] as the detection model. BirdDetector is adapted from the DeepForest model [39], originally developed for detecting tree crowns in aerial imagery. Both models are built on RetinaNet [27] with a ResNet-50 backbone [19]. RetinaNet incorporates focal loss [27] to assign greater importance to difficult examples during training, thereby reducing the model overfitting to easily classified samples. Unless otherwise specified, the parameters used were the same as those used in the original BirdDetector paper. Two changes were made to this approach: inference was conducted using the Slicing-Aided Hyper-Inference (SAHI) method [2], and stronger augmentations were applied during training to improve the performance of the model on unseen images. SAHI aims to improve the performance of object detection models for smallobject detection in high-resolution images.

#### 3.1. Data Augmentation

A key challenge in training object detection models for aerial imagery is handling variations in UAV flight altitude, which directly affect the apparent size of individuals in the images. This issue becomes particularly problematic when the test dataset contains images captured at different altitudes than those in the training set. BirdDetector addresses this challenge by applying augmentation techniques during training to simulate changes in object





(a) New Zealand and Bounty Islands.

(b) Zoomed-in Bounty Islands.



(c) Example albatrosses observed from drone.

Figure 1. Location of the Bounty Islands relative to New Zealand, and example bounding boxes of the Salvin's Albatross.

size and improve model generalisability [40]. In addition to variations in scale, background lighting and colour differences across images—caused by factors such as time of day and weather conditions—can introduce further challenges for model generalisability. In the original BirdDetector pipeline, data augmentation included random horizontal flipping, random cropping of  $1000 \times 1000$  pixel regions, and random adjustments to brightness and contrast.

To enhance model generalisation, a more comprehensive augmentation strategy was implemented in this study. This revised approach incorporated additional transformations, including random modifications to brightness, contrast, and HSV (hue, saturation, and value) image values, as well as random flipping, and cropping and scaling operations. Specifically, the improved cropping strategy selected

a single bounding box within the image and cropped a rectangular region with a randomly chosen width between 700 and 1200 pixels and an aspect ratio between 0.8 and 1.2. The cropped region was then resized to a standardised input size of  $1000 \times 1000$  pixels. This cropping operation was applied to training images with a probability of 0.8.

## 3.2. Experimental Design

Starting with the initial general BirdDetector model weights, four experiments were conducted. First, the pretrained BirdDetector model was applied in a zero-shot setting without fine-tuning to benchmark the performance of the fine-tuned models, with and without SAHI for test inference. Second, the model was fine-tuned for 30 epochs using an initial learning rate of 0.0001 and the same aug-

	Island								
Model	Depot	Funnel	MollyCap	Penguin	Proclamation	Ruatara	Spider	Tunnel	Average
Zero-shot (-SAHI)	0.4828	0.5192	0.5319	0.5335	0.4824	0.5652	0.3752	0.5241	0.5018
Zero-shot	0.6983	0.7349	0.7215	0.6048	0.6297	0.696	0.506	0.6699	0.6576
Fine-tuned	0.7548	0.7867	0.8066	0.6245	0.6855	0.7123	0.6247	0.6412	0.7045
Fine-tuned (+Augmentations)	0.777	0.8244	0.8093	0.6678	0.754	0.7616	0.6421	0.767	0.7504

Table 1. Overall F1 Score for each model variant across the eight island datasets.

mentations and parameters as those of the original BirdDetector model. Third, the improved augmentation set was used, and the second experiment was repeated. For the finetuning experiments, 12.5% of the training images per island were used to measure validation performance. The detection performance was measured in terms of the F1 score, using Leave-One-Island-Out Cross-Validation (LOIOCV), where each model was trained on data from seven islands and evaluated on the held-out island to estimate the generalisation performance on the unseen island. The number of images per island varied between 34 for Tunnel Island and 189 for Depot Island. Rather than subsampling an equal number of supertiles per island like other albatross counting studies [6], all tiles from the islands were used to simulate the effect of applying the trained models to a newly collected set of island drone images, and for transparency, the cross-validation F1 score per held-out island is presented.

For evaluation, the intersection-over-union threshold, which defines the minimum acceptable intersection area between the true and predicted bounding boxes, was set to 0.1. This was set very low to account for possible inaccurate boxes generated from the annotated points. A low confidence score threshold (0.1) was used as many of the predicted boxes were assigned a low score, and a nonmaximum suppression threshold of 0.05 was used. These are fixed thresholds, as with the DeepForest package [39], used across all experiments, including the zero-shot experiments, and were not optimised using a validation set. For inference on the validation and test sets, tiling was performed using SAHI, where the images were sliced into 1000 × 1000-pixel overlapping patches, and the overlapping detections were merged back into the original image size. The zero-shot method was compared using SAHI for reference and based on resizing the  $1500 \times 1500$ -pixel tiles. Although this is not expected to make a significant difference for these small tiles, SAHI is expected to better handle detections in overlapping areas for full ortho-mosaiced images.

## 4. Results

Table 1 shows the F1 scores per island and experiment. The zero-shot results reflect the performance of the pre-trained model alone, while the others show results after fine-tuning on seven islands and testing on the eighth. The zero-shot

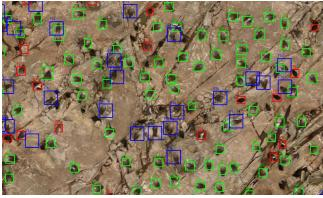
model performed substantially better using SAHI for inference, suggesting that tile resolution influences the reliability of the predictions. However, these results do not demonstrate how this inference strategy manages predictions in overlapping tile regions, which can result in double counting if not addressed properly [7]. It is expected that the SAHI post-processing logic for merging predictions in overlapping tiles will reduce the number of double counts in large orthomosaic images compared to a naïve tiling approach [2]. For future whole-island inference, applying the trained models to full orthomosaics using overlapping tiles in SAHI should improve the accuracy of population counts.

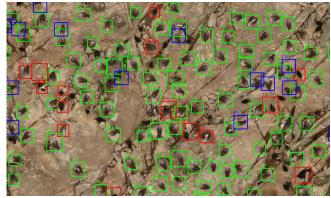
Despite performing reasonably well without training on the target domain, the zero-shot model produced significantly more false positives, with background objects, such as rocks, penguins and seals, being detected, and many albatrosses were missed. While penguins were not included in the current set of annotations, future work will aim to detect multiple species of birds.

As expected, the fine-tuned models performed markedly better overall than the zero-shot models. For some of the islands, fine-tuning using the normal augmentation strategy provided only a small improvement over the zero-shot model, and even in the case of Tunnel Island, the fine-tuned model performed worse. This was due to lower precision and more false positives from the fine-tuned model.

On most islands, the models trained with stronger augmentations achieved higher precision at the expense of a lower recall. Some islands posed greater challenges than others—for example, the strong contrast between rocks and shadows on Spider and Penguin Islands led to the frequent misidentification of terrain features as birds. In contrast, the performance was highest on the Funnel Island images, where shadows were less pronounced, and the albatross contrasted more clearly from the background. These results suggest that performance on new images may depend on their visual similarity to the pre-training data. Figure 2 compares the predictions of the model under zero-shot (with SAHI) and fine-tuned (with augmentations) settings for a portion of the Funnel Island. In both cases, the models struggled to separate overlapping bounding boxes and mistakenly detected multiple penguins.

By introducing greater variability during training, the





(a) Zero-shot detections.

(b) Improved fine-tuned model detections.

Figure 2. Example predictions for the zero-shot and improved fine-tuned experiments. The coloured boxes correspond to the true positives (green), false positives (red), and false negatives (blue), respectively.

stronger data augmentations help the model generalise better to new environmental conditions and reduce overfitting to features specific to the training samples.

## 5. Discussions and Conclusions

Overall, the improved fine-tuned models demonstrated strong performance, particularly when compared with both the zero-shot and baseline fine-tuned methods. When averaged over the eight islands, an average of 29.25% of the detections were false positives, and only 19.3% of birds were missed. Although there is room for improvement, this approach can substantially accelerate the current manual population-counting approach being used. We also expect the performance to improve further by retraining on the full dataset rather than holding out islands or using other unannotated images.

This study is part of a broader effort to develop better machine learning methods to monitor populations of nesting seabird colonies on remote islands surrounding New Zealand, using either very high-resolution satellite images [35] or drone surveys. Future work will extend this method to also detect other birds living among these albatrosses, such as the Erect-crested penguins (Eudyptes sclateri) and the Bounty Island shag (Leucocarbo ranfurlyi) which are visibly smaller, less distinguishable from the background, and more elusive, often hiding in rock niches. The Erectcrested penguins are one of the four penguin species worldwide classified as "Endangered" by the IUCN Redlist [24]. These penguins are difficult to spot manually, and even the zero-shot BirdDetector model rarely detects them. Following other wildlife detection approaches [5, 20, 28], we plan to first detect all birds as a single class, then apply a secondary classifier to distinguish the individual species and the background. This two-stage approach should help reduce false positives by filtering background objects more effectively.

An alternative to the object-detection approach followed in this study is a counting-based approach to directly estimate population survey counts. When combined with detection, these models can also generate object locations, thereby improving the interpretability of the results [3]. In future work, we aim to investigate the use of pretrained object counting methods such as CountGD [3] and animal-specific approaches such as HerdNet [11].

# References

- Edward R. Abraham and Katrin Berkenbusch. Preparation of data for protected species capture estimation, updated to 2017–18. Technical Report 234, New Zealand Ministry for Primary Industries, 2019.
- [2] Fatih Cagatay Akyon, Sinan Onur Altinuc, and Alptekin Temizel. Slicing aided hyper inference and fine-tuning for small object detection. In 2022 IEEE International Conference on Image Processing (ICIP), pages 966–970, 2022.
- [3] Niki Amini-Naieni, Tengda Han, and Andrew Zisserman. CountGD: Multi-modal open-world counting. In Advances in Neural Information Processing Systems, pages 48810– 48837. Curran Associates, Inc., 2024.
- [4] Shannon M. Barber-Meyer, Gerald L. Kooyman, and Paul J. Ponganis. Estimating the relative abundance of emperor penguins at inaccessible colonies using satellite imagery. *Polar Biology*, 30(12):1565–1570, 2007.
- [5] Sara Beery, Dan Morris, and Siyu Yang. Efficient pipeline for camera trap image review. arXiv preprint arXiv:1907.06772, 2019.
- [6] Ellen Bowler, Peter T. Fretwell, Geoffrey French, and Michal Mackiewicz. Using deep learning to count albatrosses from space: Assessing results in light of ground truth uncertainty. *Remote Sensing*, 12(12), 2020.
- [7] Ismael V. Brack, Andreas Kindel, and Luiz Flamarion B. Oliveira. Detection errors in wildlife abundance estimates from unmanned aerial systems (UAS) surveys: Synthesis,

- solutions, and challenges. *Methods in Ecology and Evolution*, 9(8):1864–1873, 2018.
- [8] Sylvain Christin, Éric Hervet, and Nicolas Lecomte. Applications for deep learning in ecology. *Methods in Ecology and Evolution*, 10(10):1632–1644, 2019.
- [9] Evangeline Corcoran, Megan Winsen, Ashlee Sudholz, and Grant Hamilton. Automated detection of wildlife using drones: Synthesis, opportunities and constraints. *Methods* in Ecology and Evolution, 12(6):1103–1114, 2021.
- [10] Hannah C. Cubaynes, Peter T. Fretwell, Connor Bamford, Laura Gerrish, and Jennifer A. Jackson. Whales from space: Four mysticete species described using new vhr satellite imagery. *Marine Mammal Science*, 35(2):466–491, 2019.
- [11] Alexandre Delplanque, Samuel Foucher, Jérôme Théau, Elsa Bussière, Cédric Vermeulen, and Philippe Lejeune. From crowd to herd counting: How to precisely detect and count african mammals using aerial imagery and deep learning? *ISPRS Journal of Photogrammetry and Remote Sensing*, 197:167–180, 2023.
- [12] Isla Duporge, Olga Isupova, Steven Reece, David W. Macdonald, and Tiejun Wang. Using very-high-resolution satellite imagery and deep learning to detect and count African elephants in heterogeneous landscapes. *Remote Sensing in Ecology and Conservation*, 7(3):369–381, 2021.
- [13] Isla Duporge, Maksim Kholiavchenko, Roi Harel, Scott Wolf, Dan Rubenstein, Meg Crofoot, Tanya Berger-Wolf, Stephen Lee, Julie Barreau, Jenna Kline, Michelle Ramirez, and Charles Stewart. BaboonLand Dataset: Tracking primates in the wild and automating behaviour recognition from drone videos, 2024.
- [14] Jasper A. J. Eikelboom, Johan Wind, Eline van de Ven, Lekishon M. Kenana, Bradley Schroder, Henrik J. de Knegt, Frank van Langevelde, and Herbert H. T. Prins. Improving the precision and accuracy of animal population estimates with aerial image object detection. *Methods in Ecology and Evolution*, 10(11):1875–1887, 2019.
- [15] Peter T. Fretwell, Paul Scofield, and Richard A. Phillips. Using super-high resolution satellite imagery to census threat-ened albatrosses. *Ibis*, 159(3):481–490, 2017.
- [16] Patrick C. Gray, Kevin C. Bierlich, Sydney A. Mantell, Ari S. Friedlaender, Jeremy A. Goldbogen, and David W. Johnston. Drones and convolutional neural networks facilitate automated and accurate cetacean species identification and photogrammetry. *Methods in Ecology and Evolution*, 10(9): 1490–1500, 2019.
- [17] Patrick C. Gray, Abram B. Fleishman, David J. Klein, Matthew W. McKown, Vanessa S. Bézy, Kenneth J. Lohmann, and David W. Johnston. A convolutional neural network for detecting sea turtles in drone imagery. *Methods* in Ecology and Evolution, 10(3):345–355, 2019.
- [18] Madeline C Hayes, Patrick C Gray, Guillermo Harris, Wade C Sedgwick, Vivon D Crawford, Natalie Chazal, Sarah Crofts, and David W Johnston. Drones and deep learning produce accurate and efficient monitoring of largescale seabird colonies. *Ornithological Applications*, 123(3): duab022, 2021.
- [19] Kaiming He, Xiangyu Zhang, Shaoqing Ren, and Jian

- Sun. Deep residual learning for image recognition. *CoRR*, abs/1512.03385, 2015.
- [20] Andres Hernandez, Zhongqi Miao, Luisa Vargas, Sara Beery, Rahul Dodhia, and Juan Lavista. Pytorch-Wildlife: A collaborative deep learning framework for conservation, 2024.
- [21] Jarrod C. Hodgson, Rowan Mott, Shane M. Baylis, Trung T. Pham, Simon Wotherspoon, Adam D. Kilpatrick, Ramesh Raja Segaran, Ian Reid, Aleks Terauds, and Lian Pin Koh. Drones count wildlife more accurately and precisely than humans. *Methods in Ecology and Evolution*, 9(5):1160–1167, 2018.
- [22] Suk-Ju Hong, Yunhyeok Han, Sang-Yeon Kim, Ah-Yeong Lee, and Ghiseok Kim. Application of Deep-Learning methods to bird detection using unmanned aerial vehicle imagery. *Sensors (Basel)*, 19(7), 2019.
- [23] BirdLife International. Thalassarche salvini. the IUCN red list of threatened species 2018: e.t22698388a132644161, 2018. Accessed on 10 March 2025.
- [24] BirdLife International. Eudyptes sclateri. the IUCN red list of threatened species 2020: e.t22697789a131879000, 2020. Accessed on 10 March 2025.
- [25] Maksim Kholiavchenko, Jenna Kline, Maksim Kukushkin, Otto Brookes, Sam Stevens, Isla Duporge, Alec Sheets, Reshma R. Babu, Namrata Banerji, Elizabeth Campolongo, Matthew Thompson, Nina Van Tiel, Jackson Miliko, Eduardo Bessa, Majid Mirmehdi, Thomas Schmid, Tanya Berger-Wolf, Daniel I. Rubenstein, Tilo Burghardt, and Charles V. Stewart. Deep dive into kabr: a dataset for understanding ungulate behavior from in-situ drone video. Multimedia Tools and Applications, 2024.
- [26] Michelle A. LaRue, Heather J. Lynch, Phil O. B. Lyver, Kerry Barton, David G. Ainley, Annie Pollard, William R. Fraser, and Grant Ballard. A method for estimating colony sizes of Adélie penguins using remote sensing imagery. *Polar Biology*, 37(4):507–517, 2014.
- [27] Tsung-Yi Lin, Priya Goyal, Ross Girshick, Kaiming He, and Piotr Dollár. Focal loss for dense object detection, 2018.
- [28] Guangkai Ma, Wenjiao Li, Heng Bao, Nathan James Roberts, Yang Li, Weihua Zhang, Kun Yang, and Guangshun Jiang. UAV equipped with infrared imaging for Cervidae monitoring: Improving detection accuracy by eliminating background information interference. *Ecological Informatics*, 81:102651, 2024.
- [29] Jianchao Ma, Jiayuan Guo, Xiaolong Zheng, and Chaoyang Fang. An improved bird detection method using surveillance videos from Poyang Lake based on YOLOv8. *Animals*, 14 (23), 2024.
- [30] Thomas Mattern, Kalinka Rexer-Huber, Graham Parker, Jacinda Amey, Cara-Paige Green, Alan J.D Tennyson, Paul M. Sagar, and David R. Thompson. Erect-crested penguins on the Bounty Islands: population size and trends determined from ground counts and drone surveys. *Notornis*, 68:37–50, 2021.
- [31] Thomas Mattern, Klemens Pütz, Hannah L. Mattern, David M. Houston, Robin Long, Bianca C. Keys, Jeff W. White, Ursula Ellenberg, and Pablo Garcia-Borboroglu. Accurate abundance estimation of cliff-breeding Bounty Island

- shags using drone-based 2D and 3D photogrammetry. *Avian Conservation and Ecology*, 18(2), 2023.
- [32] Dimitrios Mpouziotas, Petros Karvelis, Ioannis Tsoulos, and Chrysostomos Stylios. Automated wildlife bird detection from drone footage using computer vision techniques. Applied Sciences, 13(13), 2023.
- [33] Graham Parker and Kalinka Rexer-Huber. Drone-based Salvin's albatross population assessment: feasibility at the Bounty Islands. *Final report to Department of Conservation, Marine Species and Threats. Parker Conservation*, 126, 2020.
- [34] R.A. Phillips, R. Gales, G.B. Baker, M.C. Double, M. Favero, F. Quintana, M.L. Tasker, H. Weimerskirch, M. Uhart, and A. Wolfaardt. The conservation status and priorities for albatrosses and large petrels. *Biological Conservation*, 201:169–183, 2016.
- [35] Mitchell Rogers, Igor Debski, Johannes Fischer, Peter Mc-Comb, Peter Frost, Bing Xue, Mengjie Zhang, and Patrice Delmas. Genetic programming with convolutional operators for albatross nest detection from satellite imaging. In Advanced Concepts for Intelligent Vision Systems: 21st International Conference, ACIVS 2023 Kumamoto, Japan, August 21–23, 2023 Proceedings, page 287–298, Berlin, Heidelberg, 2023. Springer-Verlag.
- [36] Qi Song, Yu Guan, Xi Guo, Xinhui Guo, Yufeng Chen, Hongfang Wang, Jianping Ge, Tianming Wang, and Lei Bao. Benchmarking wild bird detection in complex forest scenes. *Ecological Informatics*, 80:102466, 2024.
- [37] David Thompson, Paul Sagar, Leigh Torres, and Matt Charteris. Salvin's albatrosses at the Bounty Islands: at-sea distribution. Report prepared for New Zealand Department of Conservation, 2014.
- [38] Devis Tuia, Benjamin Kellenberger, Sara Beery, Blair R. Costelloe, Silvia Zuffi, Benjamin Risse, Alexander Mathis, Mackenzie W. Mathis, Frank van Langevelde, Tilo Burghardt, Roland Kays, Holger Klinck, Martin Wikelski, Iain D. Couzin, Grant van Horn, Margaret C. Crofoot, Charles V. Stewart, and Tanya Berger-Wolf. Perspectives in machine learning for wildlife conservation. *Nature Communications*, 13(1):792, 2022.
- [39] Ben G. Weinstein, Sergio Marconi, Stephanie Bohlman, Alina Zare, and Ethan White. Individual tree-crown detection in RGB imagery using semi-supervised deep learning neural networks. *Remote Sensing*, 11(11), 2019.
- [40] Ben G. Weinstein, Lindsey Garner, Vienna R. Saccomanno, Ashley Steinkraus, Andrew Ortega, Kristen Brush, Glenda Yenni, Ann E. McKellar, Rowan Converse, Christopher D. Lippitt, Alex Wegmann, Nick D. Holmes, Alice J. Edney, Tom Hart, Mark J. Jessopp, Rohan H. Clarke, Dominik Marchowski, Henry Senyondo, Ryan Dotson, Ethan P. White, Peter Frederick, and S. K. Morgan Ernest. A general deep learning model for bird detection in high-resolution airborne imagery. *Ecological Applications*, 32(8):e2694, 2022.
- [41] Zijing Wu, Ce Zhang, Xiaowei Gu, Isla Duporge, Lacey F. Hughey, Jared A. Stabach, Andrew K. Skidmore, J. Grant C. Hopcraft, Stephen J. Lee, Peter M. Atkinson, Douglas J. McCauley, Richard Lamprey, Shadrack Ngene, and Tiejun

Wang. Deep learning enables satellite-based monitoring of large populations of terrestrial mammals across heterogeneous landscape. *Nature Communications*, 14(1):3072, 2023.