# Eddington ratios of faint AGN at intermediate redshift: Evidence for a population of half-starved black holes \*

I. Gavignaud<sup>1</sup>, L. Wisotzki<sup>1</sup>, A. Bongiorno<sup>2</sup>, S. Paltani<sup>3,4</sup>, G. Zamorani<sup>5</sup>, P. Møller<sup>6</sup>, V. Le Brun<sup>7</sup>, B. Husemann<sup>1</sup>, F. Lamareille<sup>8</sup>, M. Schramm<sup>1</sup>, O. Le Fèvre<sup>7</sup>, D. Bottini<sup>9</sup>, B. Garilli<sup>9</sup>, D. Maccagni<sup>9</sup>, R. Scaramella<sup>10,11</sup>, M. Scodeggio<sup>9</sup>, L. Tresse<sup>7</sup>, G. Vettolani<sup>10</sup>, A. Zanichelli<sup>10</sup>, C. Adami<sup>7</sup>, M. Arnaboldi<sup>12</sup>, S. Arnouts<sup>7</sup>, S. Bardelli<sup>5</sup>, M. Bolzonella<sup>5</sup>, A. Cappi<sup>5</sup>, S. Charlot<sup>13</sup>, P. Ciliegi<sup>5</sup>, T. Contini<sup>8</sup>, S. Foucaud<sup>14</sup>, P. Franzetti<sup>9</sup>, L. Guzzo<sup>15</sup>, O. Ilbert<sup>16</sup>, A. Iovino<sup>15</sup>, H.J. McCracken<sup>13,17</sup>, B. Marano<sup>18</sup>, C. Marinoni<sup>8</sup>, A. Mazure<sup>8</sup>, B. Meneux<sup>9,15</sup>, R. Merighi<sup>5</sup>, R. Pellò<sup>8</sup>, A. Pollo<sup>8</sup>, L. Pozzetti<sup>5</sup>, M. Radovich<sup>12</sup>, E. Zucca<sup>5</sup>, M. Bondi<sup>10</sup>, G. Busarello<sup>12</sup>, O. Cucciati<sup>15,18</sup>, S. de la Torre<sup>8</sup>, L. Gregorini<sup>10</sup>, Y. Mellier<sup>13,17</sup>, P. Merluzzi<sup>12</sup>, V. Ripepi<sup>12</sup>, D. Rizzo<sup>2</sup>, and D. Vergani<sup>9</sup>

(Affiliations can be found after the references)

Received ..., ....; accepted ..., ....

#### **Abstract**

We use one of the deepest spectroscopic samples of broad line active galactic nuclei (AGN) currently available, extracted from the VIMOS VLT Deep Survey (VVDS), to compute Mg II and C IV virial masses estimate of 120 super-massive black holes in the redshift range 1.0 < z < 1.9 and 2.6 < z < 4.3. We find that the mass-luminosity relation shows considerably enhanced dispersion towards low AGN luminosities ( $\log L_{\rm bol} \sim 45$ ). At these luminosities, there is a substantial fraction of black holes accreting far below their Eddington limit ( $L_{\rm bol}/L_{\rm Edd} < 0.1$ ), in marked contrast to what is generally found for AGN of higher luminosities. We speculate that these may be AGN on the decaying branch of their light-curves, well past their peak activity. This would agree with recent theoretical predictions of AGN evolution.

In the electronic Appendix of this paper we publish an update of the VVDS type-1 AGN sample, including the first and most of the second epoch observations. This sample contains 298 objects of which 168 are new.

**Key words.** catalogs – surveys – galaxies: active – galaxies: Seyfert – quasars:general

# 1. Introduction

The mass scaling relations of super-massive black holes in present-day galaxies (e.g., Gebhardt et al. 2000; Ferrarese & Merritt 2000) imply that black hole growth must be closely connected to the overall formation and evolution of galaxies. Most of the mass locked up in black holes today was probably accumulated through accretion in discrete phases of nuclear activity, as suggested by the consistency between the estimate of the black hole mass density at  $z\approx 0$  and that derived from the integrated AGN luminosity density (Soltan 1982; Yu & Tremaine 2002; Marconi et al. 2004).

Accretion histories of individual black holes are essentially unconstrained from observations. By looking at AGN one may at least catch snapshots of the black hole growth process, especially when black hole masses and thus accretion rates can be estimated. There has been significant progress in this direction over the last years, and it has been demonstrated that single-epoch spectroscopic and photometric measurements of AGN with broad emission lines (type 1 AGN) allow one to estimate black hole masses to an accuracy of the order of ±0.5 dex (Vestergaard 2002; McLure & Jarvis 2002; Collin et al. 2006). With this approach it has been possible to

Send offprint requests to: I. Gavignaud, e-mail: igavignaud @aip.de

\* Based on data obtained with the European Southern Observatory
Very Large Telescope, Paranal, Chile, program 070.A-9007(A), 272.A5047, 076.A-0808, and partially on data obtained at the Canada-France-Hawaii Telescope.

explore the distribution of Eddington ratios for large AGN surveys (McLure & Dunlop 2004; Kollmeier et al. 2006).

These studies have shown that powerful type 1 AGN appear to accrete at rates close to the Eddington limit with remarkable uniformity. Yet, periods of activity must be followed by a transition from high-luminosity near-Eddington states to almost quiescent black holes. Unless this transition is rather abrupt, there should therefore also be a population of AGN with significantly lower Eddington ratios, but still recognizable as bona-fide AGN. In this paper we report on observations of such a population at intermediate redshifts, based on black hole mass estimates that we derive for a new sample of faint AGN with complete spectroscopic identification.

In this work, absolute luminosities are computed assuming a flat universe with cosmological parameters  $\Omega_m = 0.3$ ,  $\Omega_{\Lambda} = 0.7$  and  $H_0 = 70 \text{km s}^{-1}$ .

# 2. The sample

The VVDS (VLT-VIMOS Deep Survey) is a purely I-band flux limited spectroscopic survey designed to study the evolution of galaxies, AGN, and large scale structure. It comprises two subsets: a 'deep' survey with a limit of  $I_{AB} \le 24$  (Le Fèvre et al. 2005) and a 'wide' and a shallower survey with  $I_{AB} \le 22.5$  (Garilli et al. 2008). Both surveys utilize the VIMOS multiobject spectrograph on the ESO-VLT to take spectra of objects above the flux limit, irrespective of their morphological properties or colors, albeit with sparse target sampling rate (for details see the above mentioned papers).

About 1 % of all VVDS targets can be classified as type 1 AGN on the basis of their broad emission lines. From the VVDS we can therefore construct AGN samples that have two advantages over most other surveys: (i) The very faint limiting magnitude, which is even deeper than that of the multi-color photometric COMBO-17 survey (Wolf et al. 2003); and (ii) the simple selection criterion, which requires only the presence of a broad emission line ( $FWHM \ge 1000 \text{km s}^{-1}$ ) in any given spectrum. This way, we have recently constructed a well-defined sample of type1 AGN which is described in detail by Gavignaud et al. (2006). In that paper we demonstrated that, since the sample is unaffected by morphological or color pre-selection biases, it is also much less prone to incompleteness due to host galaxy contamination. The sample has already been used to investigate the AGN luminosity function and its evolution (Bongiorno et al. 2007). Here we exploit the spectroscopic properties of that sample, containing 130 broad-line AGN, supplemented by 168 AGN of the VVDS second epoch data. The merged updated catalog of AGN is published in Appendix B of this paper. It contains 222 and 76 AGN from the 'wide' and the 'deep' survey respectively. The median redshift is  $z \sim 1.8$  (roughly equal for the wide and deep subsets), with a broad distribution of redshifts within  $1 \lesssim z \lesssim 3$ .

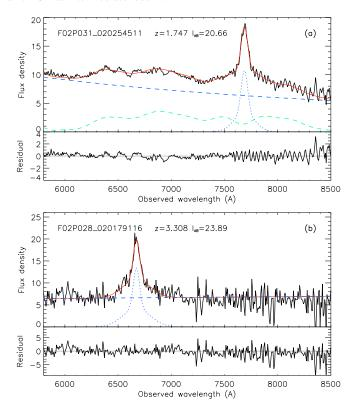
# 3. Black hole masses and Eddington ratios

In order to estimate the black hole masses in type 1 AGN from single epoch spectroscopy, it must be assumed that the line-emitting 'clouds' are roughly in virial equilibrium, and that the size of the broad-line region (BLR) is closely correlated with the luminosity of the AGN. The black hole mass is then given by the virial relation (Collin et al. 2006),  $M_{\rm BH} = f(R \Delta V^2)/\mathcal{G}$ , where  $\mathcal{G}$  is the gravitational constant, R is the size of the BLR, which in turn is estimated from the continuum luminosity, f is a dimensionless factor close to unity which reflects the unknown geometry and inclination of the BLR, and  $\Delta V$  represents the velocity broadening of a given broad emission line.  $\Delta V$  can be estimated using either the line FWHM or the line velocity dispersion  $\sigma_1$ .

We have applied this approach to our sample of 298 type 1 AGN. The spectral range available for measuring line widths is 5700 Å–8200 Å. Consequently, for  $1.0 \lesssim z \lesssim 1.9$ , the spectra contain the Mg II  $\lambda$ 2798 emission line, while C IV  $\lambda$ 1550 is accessible for  $2.6 \lesssim z \lesssim 4.3$ .

In the case of Mg  $\pi$ , we applied an iterative procedure to subtract the Fe II contamination from the AGN continuum using a template kindly provided by M. Vestergaard (see Vestergaard & Wilkes 2001). Since this template is derived from the observed spectrum of a narrow line Seyfert I, it is difficult to deblend the Fe  $\pi$  pseudo-continuum emission from other emission lines. In particular, the template contains no flux under the Mg  $\pi$  line itself although some amount of flux is expected from theoretical models (Sigut & Pradhan 2003). The effect of adding flux to the empirical template has been recently quantified by Fine et al. (2008) and is found to be negligible in view of the other errors. In this work we used the unmodified template.

The Mg II and C IV emission line profiles were modeled by a superposition of two Gaussian components; the line widths were obtained from these fits. The measurements were then corrected for the finite spectrograph resolution assuming that  $\Delta\lambda_{\text{obs}}^2 = \Delta\lambda_{\text{intrinsic}}^2 + \Delta\lambda_{\text{res}}^2$ . The mean instrumental resolution of the VVDS spectra corresponds to  $\Delta\sigma_{\text{res}} = 350 \text{ km s}^{-1}$ . Errors on the velocity measurements are obtained by combining the nominal errors of the fit parameters and the uncertainties due to the



**Figure 1.** Two examples of emission line fits to the spectra. In (a) we show an object from our low-redshift sample with the Mg II line and in (b) an example of the high-redshift sample with the C IV line. The observed spectra are displayed in black, the fits are overplotted in red. Each fit is a combination of a power-law continuum (blue dashed line), a double-Gaussian model of the broad-emission line (blue dotted line) and, only for the Mg II sample, a broadened empirical template of the Fe II pseudo-continuum emission (green dashed-line).

adopted continuum level. Fig. 1 shows two examples of fits to the spectra (continuum + emission lines) representative for the two redshift intervals.

Objects with a mean signal-to-noise (S/N) ratio per pixel lower than 7, in the vicinity of the emission line, were excluded from further analysis (this concerns 8 Mg II and 8 C IV objects). 20 of the high-redshift C IV line profiles and 4 of the low-redshift Mg II were heavily affected by associated absorption or instrumental problems, and these were also eliminated. After these cuts we remained with a sample of 120 objects, 91 of which feature the Mg II, and 29 of which feature the C IV line. The median redshift is 1.5 for the Mg II subsample and 3.1 for the C IV subsample, respectively.

We flux-calibrated our spectra by scaling them to the I band photometry in the CFHT images used as input to the VVDS. Monochromatic luminosities at given rest-frame wavelengths were then directly measured from the spectra.

In order to apply the virial relation to measurements of the Mg  $\pi$  emission line we used the empirical calibration by McLure & Dunlop (2004)

$$\log \frac{M_{BH}}{M\odot} = \log \left( \text{FWHM}_{1000}^2 \left( (\lambda L)_{44,3000} \right)^{0.62} \right) + 6.51 \tag{1}$$

where FWHM<sub>1000</sub> is the FWHM of the line in units of 1000 km s<sup>-1</sup>, and  $\lambda L_{44,3000}$  is the monochromatic luminosity at  $\lambda = 3000$  Å, expressed in units of  $10^{44}$  erg s<sup>-1</sup>.

For AGN where only C IV could be measured, we employed the recent relation by Vestergaard & Peterson (2006),

$$\log \frac{M_{BH}}{M_{\odot}} = \log \left( \sigma_{1000}^2 ((\lambda L)_{44,1350})^{0.53} \right) + 6.73 \tag{2}$$

where  $\sigma_{1000}$  is the emission line velocity dispersion in units of 1000 km s<sup>-1</sup> and  $(\lambda L)_{44,1350}$  is the monochromatic luminosity at 1350 Å, expressed in units of  $10^{44}$  erg s<sup>-1</sup>.

Bolometric luminosities were derived from the monochromatic ones, multiplied by a correction factor  $f_{\rm bol}$ . It is now established that, on average, at UV and optical wavelengths this correction factor increases towards lower luminosities (e.g. Richards et al. 2006; Steffen et al. 2006). Hopkins et al. (2007) provide an empirical model of AGN SED which varies with bolometric luminosity and is calibrated from a large number of observational studies<sup>1</sup>. Following this model,  $f_{\rm bol}(3000\text{\AA})$  decreases from 6.8 to 5.6 over the luminosity range  $\log L_{\rm bol} = [44.8, 46.2]$ , while  $f_{\rm bol}(1350\text{\AA})$  varies between 4.2 and 3.7 for  $\log L_{\rm bol} = [45.2, 46.4]$ .

Together with black hole masses and bolometric luminosities we also estimated the dimensionless 'Eddington ratios'  $\epsilon = L_{\text{bol}}/L_{\text{Edd}}$ , where  $L_{\text{Edd}}$  is the Eddington luminosity of the black hole assuming spherically symmetric accretion.

#### 4. Results

The distribution of the inferred BH masses versus bolometric luminosities is shown Fig. 2a. As expected, there is a trend of  $M_{\rm BH}$  increasing with  $L_{\rm bol}$ . The overall mean and associated error of the BH masses for the full sample is  $\log M_{\rm BH} = 8.28 \pm 0.04$ . We split our sample at  $\log L = 45.7$  into a 'low luminosity' and a 'high luminosity' subset, containing respectively 62 and 58 objects. The corresponding mean BH masses are  $8.00 \pm 0.05$  and  $8.57 \pm 0.04$ , respectively. However, the trend is not consistent with the assumption of  $L_{\rm bol} \propto M_{\rm BH}$ , i.e. with an Eddington ratio  $\epsilon$  independent of AGN luminosity. This is highlighted in Fig. 2b, where we plot  $\epsilon$  versus  $L_{\rm bol}$  for the same objects. The mean  $\log \epsilon$  for the full sample is  $-0.71 \pm 0.03$  and has a dispersion of 0.33 dex. For the 'low luminosity' sample the mean is  $\log \epsilon = -0.81 \pm 0.04$ , and for the 'high luminosity' subset  $\log \epsilon = -0.61 \pm 0.03$ .

The dispersion of  $\epsilon$  differs even more strongly between low and high luminosity subsets: for  $\log L_{\rm bol} > 45.7$ , there is little spread in  $\epsilon$  (1st and 3rd quartiles in  $\log \epsilon$  are -0.79 and -0.44). For  $\log L_{\rm bol} < 45.7$ , however, the spread is larger, with 1st and 3rd quartiles being -1.06 and -0.55, respectively. A similar behavior is observed for other percentiles. A Kolmogorov-Smirnov test comparing the distribution of  $\epsilon$  in the two subsets gives a probability of only 1.8 % that both subsets were drawn from the same parent population; thus, the two subsets have significantly different distributions in their Eddington ratios.

Most of the difference between the two  $\epsilon$  distributions is due to the existence of a significant tail of low  $\epsilon$  values for the low luminosity AGN. In fact, the fraction of slowly accreting black holes with  $\epsilon < 0.1$  for the AGN with  $\log L_{\rm bol} < 45.7$  (16/62) is five times larger than the same fraction for those with  $\log L_{\rm bol} > 45.7$  (3/58). The significance of the difference in this tail, derived on the basis of a Fisher exact test on a  $2 \times 2$  contingency table, is at about the  $3\sigma$  level.

The large number of low- $\epsilon$  AGN at low luminosities produces an apparent trend of  $\epsilon$  increasing with  $L_{\rm bol}$ . A formal regression gives  $\log \epsilon = -0.89 + 0.30$  ( $\log L_{\rm bol} - 45$ ). We caution however against an overinterpretation of that trend, as our sample covers only a limited range of luminosities. A much wider luminosity range would be needed to establish a robust  $\epsilon(L_{\rm bol})$  relation (but see the discussion in Sect. 5.1 and Fig. 4). Moreover, as also discussed below, the slope of this relations depends on the choice of the exponent of the empirical luminosity-size relation adopted in the virial scaling relations. The linear-Pearson (r) and Spearman-rank ( $\rho$ ) correlation coefficients between  $\log L_{\rm bol}$  and  $\log \epsilon$  taken alone indicate a mild correlation (r=0.40 and  $\rho=0.37$ , respectively).

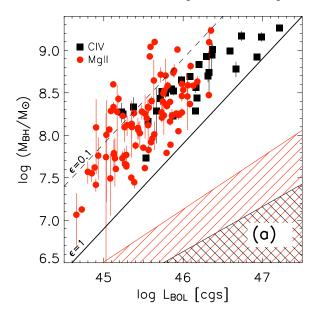
About 75% of the AGN in our sample belong to the low-redshift, Mg II subsample at an average redshift of  $\sim 1.5$ . Since higher redshift AGN in the sample have, on average, higher luminosities, the C IV sample is populating mostly the 'high luminosity' region of Fig. 2. In the overlapping luminosity range (45.5  $\lesssim \log L_{\rm bol} \lesssim 46.4$ ), the AGN in the two redshift intervals have similar mean Eddington ratios or BH masses. However the high redshift objects seem to follow a steeper and tighter  $\log \epsilon = \alpha \log L_{\rm bol} + {\rm const.}$  relation ( $\alpha = 0.40$ , r = 0.75) than the low redshift sample ( $\alpha = 0.22$ , r = 0.24). Interestingly, the difference in the best fit slope  $\alpha$  between the two subsamples disappears if one adopts scaling relations with the same sizeluminosity exponent  $\gamma$ . However, also in this case, the correlation would have a smaller scatter for the C IV AGN than for the Mg II AGN.

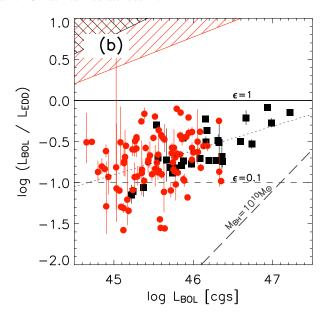
We now consider possible sources of systematic errors, starting with sample incompleteness. Obviously, a selection bias against low mass black holes with high Eddington ratios would depopulate the lower left part of the left panel in Fig. 2, where AGN with high  $\epsilon$  would be located. AGN with low  $M_{\rm BH}$  and high  $\epsilon$  are characterized by relatively narrow emission lines. As the VVDS AGN sample is defined through the detection of broad emission lines in low-resolution spectra, such a selection bias can in principle exist. However, from the spectral resolution of 350 km s<sup>-1</sup> we expect the sample to be reasonably complete for lines intrinsically broader than  $\sim 1000$  km s<sup>-1</sup>. This is shown in Fig. 2 where the areas of incompleteness corresponding to  $FWHM \leq 1000$  km s<sup>-1</sup> are marked as hashed regions. It is clear that the lack of high  $\epsilon$  objects among the low luminosity AGN cannot predominantly be due to limited spectral resolution.

Since we are probing the AGN population down to low luminosities, host galaxy contamination could cause us to overestimate AGN continuum luminosities. This would lead to an overestimation of BH masses ( $M_{\rm BH} \propto L^{\gamma}$ ) as well as Eddington ratios ( $\epsilon \propto L^{1-\gamma}$ ). We use here the result of the SED analysis presented in Bongiorno et al. (2007) to estimate the host galaxy contribution to the total continuum flux. The multi-wavelength coverage necessary for this analysis is available for about a fourth of the objects of our sample. Most of them (23/28) are in the low redshift range. Fig. 3 is a version of Fig. 2b, corrected for this effect. We find that host contamination at 1500 Å is negligible for all our objects. At 3000 Å, this correction exceeds 0.1 dex in term of bolometric luminosities for 6 out of 23 AGN. These six objects are all in our 'low luminosity' sample and therefore our conclusions are reinforced: ~ 30% of the low luminosity AGN are likely to have somewhat smaller Eddington ratios than our above estimates.

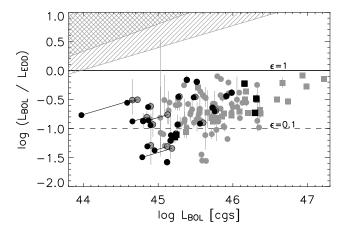
Finally, we verified that the result presented here would have not been significantly different if we had included also the 16 low S/N objects.

<sup>1</sup> see http://www.cfa.harvard.edu/~phopkins/Site/qlf.html and references therein





**Figure 2.** Distribution of inferred BH masses (left) and Eddington ratios (right) versus AGN bolometric luminosities for the VVDS sample. The solid line and the dashed line correspond to Eddington ratios of  $\epsilon = 1$  and  $\epsilon = 0.1$ , respectively. Different symbols denote the emission line used for the mass estimate: Red filled circles indicate that the black hole masses were derived from Mg II, while the black squares correspond to C IV. Error bars correspond to our uncertainties on the line width measurements. Inside the hashed regions, AGN would have emission lines with FWHM < 1000 km s<sup>-1</sup> implying that they would have been missed in our sample. The dotted line in panel b shows a linear regression relation. [See the online edition of the Journal for a color version of this figure.]



**Figure 3.** Effect of host galaxy contamination on the distribution of AGN Eddington ratios versus bolometric luminosities. All points of Fig. 2 are reported in grey with the same symbol convention. Objects for which an estimate of their host galaxy contamination is available are shown with an open black symbol linked to a filled black symbol, corresponding to the position of these objects, respectively before and after correction.

#### 5. Discussion

### 5.1. Comparison with other studies

Kollmeier et al. (2006) determined black hole masses for a sample of  $\sim 400$  AGN with optical magnitudes  $R \leq 21.5$ , in the context of the AGES survey. Their compilation shows a nearly constant Eddington ratio of  $\sim 0.25$ , with a dispersion of only  $\sim 0.3$  dex, over a wide range of luminosities and redshifts. Our

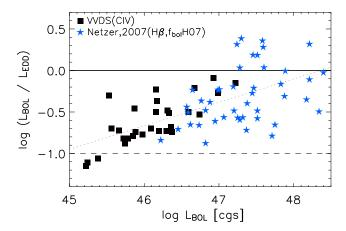
lower redshift sample overlaps with their Mg II virial masses in the luminosity range 45  $\lesssim \log L_{\rm bol} \lesssim 46~\rm erg~s^{-1}$ . If we superficially compare their results with ours in this range, we find them to be marginally inconsistent. The probability returned from a KS-test for the two samples to have their Eddington ratios drawn from the same distribution is P=9% . However, this difference is only caused by the different recipes used to estimate bolometric luminosities and, in particular, black hole masses. If we recompute the BH masses and bolometric luminosities of the Kollmeier et al. (2006) sample with the same recipes used in the present paper, we find that the two samples are fully consistent with each other.

In particular, Kollmeier et al. (2006) adopted a very steep exponent for the empirical luminosity-size relation for the Mg II emission line,  $\gamma = 0.88$  ( $R \propto L^{\gamma}$ ), whereas we employed  $\gamma = 0.62$  which is directly taken from the calibration by McLure & Dunlop (2004). A larger  $\gamma$  makes the  $L_{\rm bol}$ - $M_{\rm BH}$  relation appear steeper and results in smaller  $M_{\rm BH}$  and higher  $\epsilon$  values for the lower luminosity AGN.

However, we believe that there are good reasons against such a high value of  $\gamma$ . Recent reverberation mapping studies (Paltani & Türler 2005; Kaspi et al. 2007) suggest a rather flat luminosity-size relation also at high luminosities with  $\gamma$  even approaching 0.5 (corresponding to an approximately luminosity-independent ionization parameter in the broad-line region of AGN). A low value of  $\gamma \sim 0.5$  is also indicated for low redshift AGN after correction for host galaxy contributions (Bentz et al. 2006). Our adopted value of  $\gamma = 0.62$  may therefore even be considered conservative.

More recently, Netzer et al. (2007) also found a positive trend of  $\epsilon$  with luminosity for AGN with redshift 2.3–3.4.

They derived virial black hole masses from the redshifted  $H\beta$  line observed in the near infrared, thus applying directly the



**Figure 4.** Distribution of Eddington ratios versus bolometric luminosities of VVDS high redshift and Netzer et al. (2007) sample. For comparison purpose, Eddington ratios and bolometric luminosities of the latter sample have been recomputed with a luminosity dependent correction factor (9.6 <  $f_{\rm bol}$ (5100Å) < 10.5, Hopkins et al. (2007)). The dotted line shows a linear regression relation ( $\log \epsilon \propto 0.29 \log L_{\rm bol}$ ).

reverberation mapping based calibration (although some extrapolation towards high luminosities was required).

Given the match in redshift range, we decided to combine the results by Netzer et al. with our C IV sample. The results are shown in Fig. 4 where, for consistency, we have recomputed the bolometric luminosities and Eddington ratios of the AGN in Netzer's sample using the same bolometric corrections we employed for our data, i.e. applying the Hopkins et al. (2007) luminosity-dependent SED model. The combined sample covers now more than three orders of magnitude in luminosity, with most of our objects being much fainter than those in Netzer's sample. For the luminosity range common to both samples, the values of  $\epsilon$  are in very good agreement, despite the fact that we could only use the less trustworthy C IV lines.

Looking at the combined dataset there is again evidence for a correlation of Eddington ratios. In fact, the best-fit regression (dotted line in Fig. 4) returns  $\log \epsilon = -0.97 + 0.28 \log(L_{\rm bol} - 45)$ , which is almost indistinguishable from the fit to only the combined VVDS Mg II + C IV sample. Thus the slow increase of Eddington ratios with bolometric luminosities seems to be a remarkably continuous property of high-redshift type 1 AGN, from the very low luminosities of the VVDS AGN to the highly luminous quasars in the sample of Netzer et al. (On the other hand, the dispersion of Eddington ratios in the Netzer sample is larger than in the VVDS, in particular due to the significant number of super-Eddington objects in the former.)

Very recently, Shen et al. (2008) employed a very large sample of SDSS quasar spectra to investigate systematic effects and biases in the derivation of relations between luminosities and black hole masses. They essentially confirm the low apparent dispersion in  $\epsilon$  of  $\leq$  0.3 found already by Kollmeier et al. (2006), however with the exception of their lowest luminosity (and also lowest redshift, z < 1) bin where the dispersion increases to 0.42 dex. Thus, while there is essentially no overlap in the luminosity-redshift plane between SDSS and VVDS, the trends observed in our VVDS sample seems to be consistent with the SDSS results.

Babić et al. (2007) argue that an apparent trend of  $\epsilon$  as a function of luminosity is expected if one convolves a double

power-law black hole mass function with a relatively broad distribution of Eddington ratios truncated at  $\epsilon=1$ . We note however that the observed distribution of  $\epsilon$  is too symmetric and too narrow for this to be a strong effect: The apparent upper bound of  $\epsilon$  evolves along with  $L_{\rm bol}$  from  $\log \epsilon < -0.5$  at  $\log L_{\rm bol} \sim 45$  to  $\log \epsilon < 0.5$  for the high-luminosity objects in the sample by Netzer et al. (2007). In other words, there is no clear evidence for a physical truncation at a fixed  $\epsilon$ . It is of course still possible that AGN accretion physics imposes some unknown biases on the distribution of Eddington ratios, which may even depend on luminosity or black hole mass, in which case an effect such as described by Babić et al. (2007) may become relevant at some level. Much larger samples and a better understanding of the underlying physical processes would be required to investigate such effects.

## 5.2. Relation to the AGN luminosity function

At fixed redshift, the AGN luminosity function (AGNLF) is generally described as a double power-law. It has now become clear that its shape evolves with redshift, with a marked break for z>1 which almost disappears at lower redshift, as the faint-end slope steepens towards later cosmic times (e.g. Hasinger et al. 2005; Hopkins et al. 2007; Bongiorno et al. 2007). The luminous part of the AGNLF is dominated by black holes that appear to be typically accreting close to the Eddington limit ( $\epsilon \sim 0.1$ –1), with relatively little dispersion, so that luminosities are roughly proportional to black hole masses, and this part of the AGNLF closely mirrors the black hole mass function.

The flat part of the AGNLF, on the other hand, could be composed of either low mass black holes also accreting close to Eddington, or of high-mass black holes with very low accretion rates, or of a mixture. In the context of a simple model where black hole growth and nuclear activity is triggered by galaxy mergers, Cattaneo (2001) first suggested that the faint end slope of the AGNLF could be dominated by objects observed in the decaying phase of their light curve, well past their peak of activity. This idea was recently followed up by numerical simulations of galaxy mergers incorporating AGN feedback. For example Hopkins et al. (2006) find that the observed redshift evolution of the faint-end slope of the AGN luminosity function (flatter at higher redshift) is well reproduced with the luminosity-dependent quasar lifetime that they derive from extensive numerical simulation of galaxy mergers.

Our observations show that while some of the low-luminosity AGN in our sample have just low  $M_{\rm BH}$ , many have instead the properties (i.e. high  $M_{\rm BH}$ , low  $\epsilon$ ) predicted by these models. This is consistent with the suggested picture in which the faint end of the AGN luminosity function is populated with black holes that have exhausted a substantial fraction of their fuel. We speculate that at these redshifts we see glimpses of a population of AGN with black hole masses similar to those of luminous quasars, but already half starved and on their way to get extinguished.

From an analysis of a heterogeneous sample of low redshift AGN, Woo & Urry (2002) find that small Eddington ratios are found mainly for AGN with log  $L_{\rm bol} \leq 44.5$ , which in their sample are represented only by local Seyfert galaxies at  $z \leq 0.1$  (see their Fig. 8). Comparing their results with our measurements at  $z \gtrsim 1$  suggests that the luminosity below which such small Eddington ratios are found may evolve with redshift. This is, at least qualitatively, consistent with the observed redshift evolution of the break of the AGN luminosity function.

#### 6. Conclusions

The VVDS is the first large spectroscopic AGN survey to probe luminosities as low as  $\log L_{\rm bol} \lesssim 45$  at redshifts z>1. We estimated black hole masses and Eddington ratios for 120 AGN. The main result of our study is a marked increase of the dispersion in Eddington ratios towards lower AGN bolometric luminosities. A substantial fraction of black holes in low-L AGN accretes at less than 10 % of their Eddington limits, whereas such low accretors are rare among AGN with higher L.

Our data also suggest that on average, the Eddington ratios systematically increase with nuclear luminosity. In the presence of substantial scatter and limited luminosity coverage, this trend is not easy to quantify; the slope of a relation  $\epsilon \propto L^{\alpha}$  depends on the adopted exponent in the empirical luminosity-size relation needed for virial scaling relations. Tentatively combining our data with those of Netzer et al. (2007), however, leads to fully consistent results and underlines the indicated trend of  $\epsilon$  increasing with  $L_{\rm bol}$ .

It is currently widely discussed how accurate the black hole masses and Eddington ratios based on single-epoch spectra can be. The best line is clearly H $\beta$  as here the luminosity-size relation has been directly calibrated with reverberation mapping. Mg IIbased estimates can be cross-calibrated with H $\beta$  measurements and correlate quite well (McLure & Jarvis 2002; Shen et al. 2008). The C<sub>IV</sub> line, on the other hand, is under suspicion of representing gas that is not necessarily in or even close to virial equilibrium. One strong indication for such non-gravitational effects is the systematic blueshift of C IV with respect to low ionization lines (Gaskell 1982; Tytler & Fan 1992), which in combination with often asymmetric profiles (Richards et al. 2002) can be interpreted as the result of obscuration or radiative pressure. Consequently, the C<sub>IV</sub> emission line is often considered as not well suited to estimate black hole masses. Baskin & Laor (2005) and Netzer et al. (2007) found only a weak correlation between virial black hole mass estimates based on H $\beta$  and C iv. Similarly, Shen et al. (2008) noted a much tighter correlation between H $\beta$  and Mg II than between Mg II and C IV. For our VVDS sample, however, the observed trends between Mg II and C IV based subsamples (and also the H $\beta$  sample by Netzer et al. 2007) are highly consistent. In fact, the observed scatter in the  $L_{\text{bol}}$ - $\epsilon$ relation is *lower* for the C<sub>IV</sub> objects than for the Mg<sub>II</sub> ones. It may be that radiation pressure and outflows are relevant in particular for high-luminosity QSOs (as has been also suggested by Marconi et al. 2008), and that therefore virial mass estimates based on C iv are more reliable for the faint AGN sampled in the VVDS than for other surveys.

While the 'virial estimator' is likely to remain for some time the only practical method to obtain statistics on black hole masses at substantial redshifts, the present dependency of all measurements on the small number of low-z reverberation-mapped AGN is unsatisfactory. It would be highly desirable if directly calibrated luminosity-size relations could be established also for higher redshifts and other lines than H $\beta$ .

Acknowledgements. We thank the referee, Marco Salvati, for his constructive comments that have led to improve this publication. We are grateful to Marianne Vestergaard for providing us with her UV Fe II templates, as well as to Juna Kollmeier and Hagai Netzer for communicating us the data table of their publications for our comparison purpose. We thank Suzy Collin and Asmus Böhm for helpful discussions.

#### References

Baskin, A. & Laor, A. 2005, MNRAS, 356, 1029 Bentz, M. C., Peterson, B. M., Pogge, R. W., Vestergaard, M., & Onken, C. A. 2006, ApJ, 644, 133 Bongiorno, A., Zamorani, G., Gavignaud, I., et al. 2007, A&A, 472, 443 Cattaneo, A. 2001, MNRAS, 324, 128 Collin, S., Kawaguchi, T., Peterson, B. M., & Vestergaard, M. 2006, A&A, 456, Croom, S. M., Smith, R. J., Boyle, B. J., et al. 2004, MNRAS, 349, 1397 Ferrarese, L. & Merritt, D. 2000, ApJ, 539, L9 Fine, S., Croom, S. M., Hopkins, P. F., et al. 2008, ArXiv e-prints, 807 Garilli, B., Le Fèvre, O., Guzzo, L., et al. 2008, ArXiv e-prints, 804 Gaskell, C. M. 1982, ApJ, 263, 79 Gavignaud, I., Bongiorno, A., Paltani, S., et al. 2006, A&A, 457, 79 Gebhardt, K., Bender, R., Bower, G., et al. 2000, ApJ, 539, L13 Hasinger, G., Miyaji, T., & Schmidt, M. 2005, A&A, 441, 417 Hopkins, P. F., Hernquist, L., Cox, T. J., et al. 2006, ApJ, 639, 700 Hopkins, P. F., Richards, G. T., & Hernquist, L. 2007, ApJ, 654, 731 Kaspi, S., Brandt, W. N., Maoz, D., et al. 2007, ApJ, 659, 997 Kollmeier, J. A., Onken, C. A., Kochanek, C. S., et al. 2006, ApJ, 648, 128 Le Fèvre, O., Vettolani, G., Garilli, B., et al. 2005, A&A, 439, 845 Marconi, A., Axon, D. J., Maiolino, R., et al. 2008, ApJ, 678, 693 Marconi, A., Risaliti, G., Gilli, R., et al. 2004, MNRAS, 351, 169 McCracken, H. J., Radovich, M., Bertin, E., et al. 2003, A&A, 410, 17 McLure, R. J. & Dunlop, J. S. 2004, MNRAS, 352, 1390 McLure, R. J. & Jarvis, M. J. 2002, MNRAS, 337, 109 Netzer, H., Lira, P., Trakhtenbrot, B., Shemmer, O., & Cury, I. 2007, ApJ, 671, 1256 Paltani, S. & Türler, M. 2005, A&A, 435, 811 Richards, G. T., Fan, X., Newberg, H. J., et al. 2002, AJ, 123, 2945 Richards, G. T., Strauss, M. A., Fan, X., et al. 2006, AJ, 131, 2766 Schlegel, D. J., Finkbeiner, D. P., & Davis, M. 1998, ApJ, 500, 525 Shen, Y., Greene, J. E., Strauss, M. A., Richards, G. T., & Schneider, D. P. 2008, ApJ, 680, 169 Sigut, T. A. A. & Pradhan, A. K. 2003, ApJS, 145, 15 Soltan, A. 1982, MNRAS, 200, 115 Steffen, A. T., Strateva, I., Brandt, W. N., et al. 2006, AJ, 131, 2826 Szokoly, G. P., Bergeron, J., Hasinger, G., et al. 2004, ApJS, 155, 271 Tytler, D. & Fan, X.-M. 1992, ApJS, 79, 1 Vestergaard, M. 2002, ApJ, 571, 733 Vestergaard, M. & Peterson, B. M. 2006, ApJ, 641, 689 Vestergaard, M. & Wilkes, B. J. 2001, ApJS, 134, 1

Babić, A., Miller, L., Jarvis, M. J., et al. 2007, A&A, 474, 755

<sup>1</sup> Astrophysikalisches Institut Potsdam, An der Sternwarte 16, D-14482 Potsdam, Germany

Wolf, C., Wisotzki, L., Borch, A., et al. 2003, A&A, 408, 499

Woo, J.-H. & Urry, C. M. 2002, ApJ, 579, 530

Yu, Q. & Tremaine, S. 2002, MNRAS, 335, 965

- <sup>2</sup> Max-Planck-Institut für Extraterrestrische Physik, Giessenbachstr., D-85741, Garching, Germany
- <sup>3</sup> Integral Science Data Centre, ch. d'Écogia 16, CH-1290 Versoix
- <sup>4</sup> Geneva Observatory, ch. des Maillettes 51, CH-1290 Sauverny
- <sup>5</sup> INAF-Osservatorio Astronomico di Bologna Via Ranzani,1, I-40127, Bologna, Italy
- <sup>6</sup> European Southern Observatory, Karl-Schwarzschild-Strasse 2, D-85748 Garching bei München, Germany
- <sup>7</sup> Laboratoire d'Astrophysique de Marseille (UMR6110), CNRS-Université de Provence, 38 rue Frederic Joliot-Curie, F-13388 Marseille Cedex 13
- <sup>8</sup> Laboratoire d'Astrophysique de Toulouse-Tarbes, Université de Toulouse, CNRS, 14 avenue Edouard Belin, F-31400 Toulouse, France.
- <sup>9</sup> IASF-INAF via Bassini 15, I-20133, Milano, Italy
- $^{\rm 10}~$  IRA-INAF Via Gobetti,101, I-40129, Bologna, Italy
- <sup>11</sup> INAF-Osservatorio Astronomico di Roma Via di Frascati 33, I-00040, Monte Porzio Catone, Italy
- <sup>12</sup> INAF-Osservatorio Astronomico di Capodimonte Via Moiariello 16, I-80131, Napoli, Italy
- <sup>13</sup> Institut d'Astrophysique de Paris, UMR 7095, 98 bis Bvd Arago, 75014 Paris, France
- <sup>14</sup> School of Physics & Astronomy, University of Nottingham, University Park, Nottingham, NG72RD, UK INAF-Osservatorio Astronomico di Brera - Via Brera 28, Milan, Italy

Canada France Hawaii Telescope corporation, Mamalahoa Hwy,
 Kamuela, HI-96743, USA
 Observatoire de Paris, LERMA, 61 Avenue de l'Observatoire,

- 75014 Paris, France

  17 Università di Bologna, Dipartimento di Astronomia Via Ranzani,1, I-40127, Bologna, Italy

  18 Universitá di Milano-Bicocca, Dipartimento di Fisica Piazza delle Scienze, 3, I-20126 Milano, Italy

# Appendix A: Mbh tables

Table A.1. Black hole masses and Eddington ratios estimated from the Mg  $\pi$  emission line

Ob ject ID	z	$I_{AB}$	S/N	$\log \lambda L_{3000}$	$\log L_{\rm bol}$	FWHM	$\log \frac{M_{BH}}{M\odot}$	$\log \epsilon$
(1)	(2)	(3)	(4)	(5)	(6)	(7)	(8)	(9)
220551387	1.881	21.55	11.5	45.00	45.83	3277	8.16	-0.43
140265284	1.855	21.45	16.7	44.89	45.73	3730	8.21	-0.58
220082140	1.848	20.68	18.2	45.23	46.05	3903	8.46	-0.50
100113463	1.844	20.52	34.0	45.27	46.09	5720	8.81	-0.82
220090821	1.833	20.49	15.5	45.26	46.09	3442	8.37	-0.38
140520998	1.829	20.89	26.5	45.06	45.89	6286	8.76	-0.98
140363408	1.826	21.87	11.3	44.97	45.81	5448	8.58	-0.88
100110223 140495178	1.826 1.824	21.35 20.80	7.9 29.6	44.92 45.24	45.76 46.06	3770 4525	8.23 8.59	-0.58 -0.63
020461459	1.824	21.60	20.8	44.89	45.73	4016	8.27	-0.64
220308643	1.801	21.89	11.2	44.79	45.63	6649	8.64	-1.11
100122852	1.801	19.90	54.1	45.52	46.33	6649	9.09	-0.87
100507363	1.784	21.69	14.1	44.79	45.64	3195	8.01	-0.47
100451895	1.781	20.08	28.9	45.51	46.32	3257	8.47	-0.25
220438495	1.774	21.93	10.7	44.67	45.52	4606	8.25	-0.83
100232259	1.765	21.13	10.2	44.88	45.72	6749	8.71	-1.10
140433507	1.765	21.13	13.2	44.95	45.78	6356	8.70	-1.02
020278210	1.757	21.36	26.4	44.76	45.60	5144	8.40	-0.90
020254511	1.747	20.66	49.8	45.08	45.91	3442	8.26	-0.44
220370320	1.745	20.22	25.2	45.36	46.18	4352	8.63	-0.55
220409734	1.742 1.722	21.90 22.12	10.2 9.1	44.77	45.61	3071	7.96	-0.45
220159199 020177875	1.722	22.12	8.0	44.58 44.32	45.43 45.18	4067 7263	8.09 8.43	-0.76 -1.34
220427244	1.681	20.40	16.5	45.31	46.13	4281	8.58	-0.56
220371301	1.645	22.18	12.2	44.72	45.57	4830	8.32	-0.86
020232397	1.628	22.69	11.2	44.25	45.13	3637	7.79	-0.76
000033629	1.621	22.14	14.7	44.50	45.35	4362	8.10	-0.84
020114448	1.614	22.24	8.5	44.37	45.24	5539	8.23	-1.09
020120394	1.612	20.38	64.6	45.16	45.98	3308	8.27	-0.38
020466135	1.581	21.13	63.6	44.94	45.77	4342	8.37	-0.69
020147295	1.556	22.59	14.0	44.30	45.17	6175	8.28	-1.21
100290682	1.549	21.49	17.7	44.75	45.60	2957	7.92	-0.42
220566905	1.528	22.38	13.9	44.49	45.35	2211	7.50	-0.25
020210524 220610034	1.515 1.513	20.41 20.66	82.2 42.3	45.18 45.12	46.00 45.94	4444 3298	8.53 8.24	-0.63 -0.39
020176565	1.504	23.24	11.5	44.01	44.90	2822	7.42	-0.59
220327763	1.501	21.36	36.2	44.96	45.80	4159	8.34	-0.65
220568559	1.498	22.21	12.3	44.49	45.35	4566	8.13	-0.88
220609820	1.479	21.64	18.9	44.71	45.56	3832	8.12	-0.66
220419246	1.479	20.73	20.2	45.05	45.88	6155	8.74	-0.96
220376198	1.469	21.75	18.5	44.63	45.48	4891	8.28	-0.90
220377744	1.465	21.18	15.4	44.80	45.64	11129	9.10	-1.56
100046262	1.463	20.96	39.1	44.93	45.76	5255	8.53	-0.86
220469918	1.460	21.89	11.2	44.40	45.27	2822	7.66	-0.49
140338689 140441955	1.442 1.429	20.74 22.06	37.6 16.6	44.96	45.79 45.43	2211 3934	7.79	-0.10
020367106	1.429	22.42	10.7	44.58 44.19	45.43	5235	8.06 8.07	-0.73 -1.10
220326578	1.391	22.23	11.6	44.19	45.15	2884	7.60	-0.55
020463196	1.388	23.27	8.5	43.74	44.65	2275	7.06	-0.51
020179225	1.386	22.39	28.5	44.25	45.12	9293	8.60	-1.58
140305471	1.370	21.08	16.5	44.69	45.54	4261	8.20	-0.76
220554600	1.369	20.78	27.6	44.91	45.74	4606	8.40	-0.76
020467628	1.358	21.35	30.7	44.65	45.50	2957	7.85	-0.46
020258622	1.339	22.74	16.1	44.04	44.93	4097	7.76	-0.93
100198426	1.337	22.14	9.5	44.15	45.03	3719	7.74	-0.81
220093875	1.337	21.94	10.0	44.37	45.23	3133	7.73	-0.60
020165108 020163018	1.322 1.321	23.09 23.11	9.6 13.3	43.82 43.95	44.72 44.85	2317 3432	7.13 7.55	-0.50 -0.80
220542377	1.321	23.11	24.5	43.93	44.85 45.58	9574	7.55 8.93	-0.80 -1.45
140222324	1.305	21.72	20.0	44.73	45.28	2759	7.65	-0.47
220525793	1.294	19.13	98.3	45.54	46.35	7655	9.23	-0.98
220247296	1.285	21.52	22.2	44.52	45.38	5154	8.26	-0.98
020118483	1.261	22.86	12.0	43.90	44.80	3637	7.57	-0.87
000028880	1.257	22.71	18.5	43.99	44.89	3607	7.62	-0.83
220613346	1.253	20.51	37.4	45.00	45.84	4271	8.39	-0.66
100139500	1.248	21.01	20.1	44.71	45.56	4911	8.33	-0.88
020213000	1.225	21.44	20.7	44.40	45.26	4667	8.09	-0.93
220081925	1.217	21.79	11.9	44.42	45.28	3154	7.77	-0.58
020237445 220375302	1.214 1.208	22.43 21.82	8.0 13.1	44.01 44.43	44.90 45.29	6124 4688	8.09 8.12	-1.29 -0.93
140433055	1.208	21.82	27.0	44.43	45.29 45.14	3360	7.73	-0.93 -0.69
100048462	1.203	20.48	42.5	44.27	45.75	5093	8.49	-0.84
220255701	1.193	19.77	63.9	45.11	45.94	2655	8.05	-0.21

Table A.1. continued.

Ob ject ID	z	$I_{AB}$	S/N	$\log \lambda L_{3000}$	$\log L_{\mathrm{bol}}$	FWHM	$\log \frac{M_{BH}}{M\odot}$	$\log \epsilon$
020086859	1.192	20.97	27.7	44.67	45.52	2211	7.61	-0.20
140306523	1.190	20.10	60.6	45.16	45.98	4880	8.60	-0.72
100210521	1.172	21.63	18.8	44.40	45.26	3174	7.76	-0.60
220567825	1.160	21.19	23.8	44.72	45.56	2728	7.83	-0.36
100338914	1.158	19.78	57.2	45.16	45.98	4138	8.46	-0.58
020364478	1.157	21.74	25.5	44.25	45.12	6830	8.33	-1.31
140192158	1.127	22.12	17.1	44.15	45.03	5012	8.00	-1.07
220561414	1.124	20.11	49.8	45.01	45.84	2381	7.89	-0.15
220357650	1.123	22.34	14.2	44.21	45.08	2675	7.49	-0.51
020243922	1.120	21.29	44.8	44.42	45.28	2696	7.63	-0.45
140443623	1.120	21.48	16.7	44.26	45.13	3555	7.77	-0.74
100241696	1.111	22.00	11.3	44.21	45.09	6628	8.29	-1.30
220458211	1.105	20.69	36.8	45.03	45.86	3473	8.23	-0.47
220463317	1.066	19.62	43.8	45.10	45.93	8098	9.01	-1.18
020329650	1.050	20.84	36.0	44.53	45.38	2018	7.45	-0.16
140278593	1.046	20.50	36.7	44.74	45.59	10828	9.04	-1.55
220152300	1.038	20.69	19.2	44.54	45.40	3277	7.88	-0.58
220586430	1.028	20.45	26.8	44.60	45.45	3719	8.02	-0.67

- (1) Object identification number of the VVDS database; (2)Redshift;
- (3) I magnitudes in the AB system;
- (4)Mean S/N per pixel in the vicinity of the broad-emission line;
- (5)Monochromatic luminosity at 3000 Å in erg s<sup>-1</sup>; (6)Corresponding bolometric luminosity in erg s<sup>-1</sup>; (7)FWHM of the Mg II in km s<sup>-1</sup>;

- (8)Estimate of the virial black hole Mass as obtained from Equation 1;
- (9)Eddington ratio.

Table A.2. Black hole masses and Eddington ratios estimated from the C IV emission line

Ob ject ID	z	$I_{AB}$	S/N	$\log \lambda L_{1350}$	$\log L_{\mathrm{bol}}$	$\sigma$	$\log \frac{M_{BH}}{M\odot}$	$\log \epsilon$
(1)	(2)	(3)	(4)	(5)	(6)	(7)	(8)	(9)
220183694	4.193	20.27	33.1	46.34	46.93	2976	8.92	-0.09
020254576	3.853	21.15	35.5	45.71	46.31	3406	8.70	-0.48
220267678	3.833	21.44	11.9	45.72	46.33	3534	8.74	-0.51
020277536	3.626	23.55	16.7	44.58	45.24	4032	8.25	-1.11
220055529	3.594	21.52	9.6	45.76	46.37	4708	9.01	-0.74
100471137	3.494	20.12	39.6	46.07	46.67	2994	8.78	-0.21
020179116	3.308	23.89	10.4	44.56	45.22	4191	8.27	-1.15
140465826	3.290	20.16	60.3	46.14	46.74	4486	9.17	-0.53
020465339	3.285	21.09	65.2	45.69	46.30	4476	8.93	-0.73
100049642	3.192	20.55	41.7	45.75	46.36	4385	8.94	-0.68
140191403	3.170	22.15	19.1	45.36	45.98	3988	8.65	-0.77
220359141	3.158	22.64	10.5	44.72	45.38	4079	8.33	-1.06
220157547	3.152	22.26	8.1	45.03	45.66	3211	8.29	-0.72
220133794	3.147	22.29	17.9	45.24	45.87	2623	8.23	-0.46
220617869	3.133	22.36	12.8	45.08	45.72	3673	8.43	-0.82
220309346	3.090	22.22	21.8	45.10	45.74	3987	8.52	-0.88
220391155	3.087	21.07	31.5	45.56	46.17	2759	8.44	-0.37
100245809	3.079	21.67	19.1	45.25	45.88	3650	8.52	-0.74
220205172	3.076	19.17	83.7	46.40	46.99	3789	9.16	-0.27
220133609	3.051	20.40	39.7	45.99	46.59	3994	8.99	-0.50
220056847	3.001	21.47	26.4	45.59	46.20	4275	8.83	-0.73
220044408	2.910	21.28	17.4	45.15	45.78	3806	8.50	-0.82
140493205	2.865	21.66	24.2	45.23	45.85	3821	8.54	-0.79
220181962	2.856	18.72	125.1	46.64	47.22	3706	9.26	-0.15
140040016	2.838	21.55	39.8	45.47	46.09	3896	8.69	-0.70
140432542	2.800	21.85	17.2	45.55	46.16	3210	8.56	-0.50
020268754	2.719	20.59	63.0	45.54	46.16	2332	8.28	-0.23
100168207	2.715	22.46	24.4	44.89	45.53	1840	7.73	-0.30
220001963	2.680	22.28	13.5	44.92	45.56	2968	8.16	-0.70

- (1) Object identification number of the VVDS database;
- (2)Redshift;
- (3) *I* magnitudes in the AB system; (4) Mean *S/N* per pixel in the vicinity of the broad-emission line;
- (5)Monochromatic luminosity at 1350 Å in erg s<sup>-1</sup>;

- (6)Corresponding bolometric luminosity in erg s<sup>-1</sup>; (7)Emission line velocity dispersion,  $\sigma$  of the C IV in km s<sup>-1</sup>; (8)Estimate of the virial black hole Mass as obtained from Equation 2; (9)Eddington ratio.

# Appendix B: Catalog of VVDS broad-line AGN (first and second-epoch data)

Table B.1. Catalog of broad-line AGN with secure redshift.

Ob ject ID	α <sub>J2000</sub>	$\delta_{J2000}$	z	Flag	Epoch	$B_{AB}$	$V_{AB}$	$R_{AB}$	$I_{AB}$	Morphology	Remark
(1)	(2)	(3)	(4)	(5)	(6)	(7)	(8)	(9)	(10)	(11)	(12)
CDFS:	deep mode	10 AGN	2 0010			22.54	24.62	2100	22.01		
000018607	$03^h 32^m 18.26^s$ $03^h 32^m 59.85^s$	$-27^{o}52^{m}41.42^{s}$ $-27^{o}47^{m}48.42^{s}$	2.8010	14	1	23.94 22.09	24.62	24.08	23.91	• • •	• • • •
000025363 000023526	$03^{h}32^{m}43.25^{s}$	$-27^{\circ}47^{m}48.42^{s}$ $-27^{\circ}49^{m}14.38^{s}$	2.5673 1.9199	14 14	1 1	22.53	21.66 22.70	21.92 22.65	21.95 22.17	• • •	Sz.
000023320	$03^{h}32^{m}25.17^{s}$	$-27^{\circ}42^{m}19.05^{s}$	1.6207	14	1	24.33	23.90	22.94	22.17		
000033629	$03^{h}32^{m}02.47^{s}$	$-27^{\circ}46^{m}00.53^{s}$	1.6199	14	1	25.34	24.59	23.95	23.62		Sz.
000028880	$03^h 33^m 03.62^s$	$-27^{o}45^{m}18.97^{s}$	1.2574	14	1	23.78	23.30	22.98	22.71		Sz.
000031947	$03^h 32^m 00.37^s$	$-27^{o}43^{m}19.85^{s}$	1.0401	14	1	22.99	22.25	22.13	22.12		Sz.
000037399	$03^h 32^m 38.14^s$	$-27^{o}39^{m}45.02^{s}$	0.8366	14	1	20.84	20.43	20.41	20.44		
000029274	$03^h 32^m 30.23^s$	$-27^{\circ}45^{m}04.75^{s}$	0.7352	14	1	22.67	22.30	22.05	21.62		
000037103	$03^h 32^m 37.47^s$	$-27^{o}40^{m}00.33^{s}$	0.6656	14	1	23.11	22.93	22.46	21.84		
0226-04	deep mode	58 AGN	2.0525	1.1	-	22.25	21.00	21.46	21.15	* . 1*1	
020254576 020277536	$02^{h}25^{m}27.23^{s}$ $02^{h}27^{m}53.85^{s}$	$-04^{o}26^{m}31.02^{s}$ $-04^{o}23^{m}20.10^{s}$	3.8527 3.6260	14 14	1	23.35 25.26	21.80 23.89	21.46 23.61	21.15 23.56	point-like	• • • •
020277536	$02^{h}25^{m}45.04^{s}$	$-04^{\circ} 23^{m} 20.10^{s}$ $-04^{\circ} 37^{m} 35.95^{s}$	3.5893	14 14	1 1	23.26 24.67	22.96	22.65	22.15	point-like	FORS
020103810	$02^{h}26^{m}30.84^{s}$	$-04^{\circ}13^{m}26.09^{s}$	3.5680	14	1	25.06	23.71	23.24	22.13	point-like 	FORS
020467962	$02^{h}26^{m}59.17^{s}$	$-04^{o}16^{m}55.89^{s}$	3.3247	13	1	25.23	23.97	23.80	23.59		
020179116	$02^{h}25^{m}34.98^{s}$	$-04^{o}36^{m}16.46^{s}$	3.3080	14	1	25.19	23.95	23.85	23.90		FORS
020118986	$02^h 26^m 54.53^s$	$-04^{o}44^{m}37.72^{s}$	3.3018	14	1	25.43	23.99	23.98	23.58		
020465339	$02^{h}27^{m}06.44^{s}$	$-04^{o}19^{m}24.30^{s}$	3.2852	14	1	21.78	21.32	21.00	21.10	point-like	
020461765	$02^{h}26^{m}35.95^{s}$	$-04^{o}23^{m}21.81^{s}$	3.2831	14	1	24.62	23.01	22.87	22.89		
020180665	$02^{h}26^{m}45.46^{s}$	$-04^{o}36^{m}15.43^{s}$	3.2619	14	1	21.09	19.32	19.03	18.15	point-like	
020164607	$02^{h}25^{m}32.46^{s}$	$-04^{o}38^{m}18.63^{s}$	2.9220	14	1	23.93	23.46	23.21	23.11		
020205812 020131908	$02^{h}27^{m}23.84^{s}$ $02^{h}26^{m}51.04^{s}$	$-04^{o}32^{m}31.69^{s}$ $-04^{o}42^{m}56.55^{s}$	2.8922	14	1	24.77	24.37	24.52	23.87		• • • •
020131908	$02^{h}25^{m}50.40^{s}$	$-04^{\circ}42^{m}56.55^{\circ}$ $-04^{\circ}33^{m}24.00^{s}$	2.7813 2.7373	14 13	1 1	23.09 21.96	22.76 22.10	22.77 21.73	22.34 21.92	extended	• • •
020200020	$02^{h}26^{m}44.48^{s}$	$-04^{\circ}33^{\circ}24.00^{\circ}$ $-04^{\circ}19^{m}16.76^{s}$	2.7373	13	1	24.15	23.95	23.82	23.58	point-like	• • • •
020268754	$02^{h}26^{m}09.63^{s}$	$-04^{\circ}24^{m}37.74^{s}$	2.7372	14	1	20.57	20.60	20.76	20.59	point-like	
020272573	$02^{h}26^{m}26.13^{s}$	$-04^{\circ}24^{m}03.19^{s}$	2.6823	14	1	24.30	23.93	23.59	23.63		
020195823	$02^{h}27^{m}24.10^{s}$	$-04^{o}33^{m}55.72^{s}$	2.4250	14	1	24.20	23.62	23.85	23.38		FORS
020239945	$02^{h}27^{m}31.14^{s}$	$-04^{o}28^{m}22.83^{s}$	2.4247	14	1	23.66	23.13	23.14	22.90		FORS
020208084	$02^{h}27^{m}29.24^{s}$	$-04^{o}32^{m}27.51^{s}$	2.2850	214	1	19.34	19.10	19.12	19.04	point-like	FORS
020302785	$02^{h}26^{m}24.63^{s}$	$-04^{o}20^{m}02.14^{s}$	2.2357	14	1	21.43	21.27	21.35	21.01	point-like	
020218399	$02^{h}27^{m}31.34^{s}$	$-04^{o}30^{m}50.26^{s}$	2.2255	14	1	22.92	22.40	22.54	22.19	point-like	FORS
020212038	$02^{h}26^{m}08.40^{s}$	$-04^{o}31^{m}43.15^{s}$	2.2082	14	1	22.91	22.28	22.02	21.46	extended	FORS
020234610 020188089	$02^{h}26^{m}58.99^{s}$ $02^{h}25^{m}25.68^{s}$	$-04^{o}29^{m}06.02^{s}$ $-04^{o}35^{m}09.45^{s}$	2.1645	13 14	1 1	26.05	25.11	24.74	23.87		• • •
020188089	$02^{h}27^{m}24.52^{s}$	$-04^{\circ}35^{\circ}09.45^{\circ}$ $-04^{\circ}14^{m}40.01^{s}$	2.1384 2.0464	14 14	1	21.13 24.99	20.96 24.85	20.96 24.53	20.66 23.90	point-like	• • • •
020342478	$02^{h}26^{m}22.17^{s}$	$-04^{\circ}14^{\circ}40.01$ $-04^{\circ}22^{m}21.62^{s}$	2.0060	14	1	19.29	19.12	19.06	18.51	point-like	
020291309	$02^{h}26^{m}31.23^{s}$	$-04^{\circ}21^{m}28.87^{s}$	1.9930	14	1	23.96	23.57	23.82	22.89		
020159510	$02^{h}27^{m}09.85^{s}$	$-04^{o}39^{m}02.21^{s}$	1.9309	14	1	22.73	22.41	22.45	21.98	point-like	
020461459	$02^{h}27^{m}04.25^{s}$	$-04^{o}23^{m}37.77^{s}$	1.8211	13	1	23.50	22.93	22.42	21.60	point-like	
020278210	$02^{h}27^{m}40.00^{s}$	$-04^{o}23^{m}17.43^{s}$	1.7574	13	1	22.69	21.88	22.29	21.37	point-like	
020254511	$02^{h}27^{m}36.93^{s}$	$-04^{o}26^{m}31.30^{s}$	1.7466	14	1	20.77	20.85	20.86	20.66	point-like	
020177875	$02^{h}26^{m}53.87^{s}$	$-04^{o}36^{m}27.21^{s}$	1.6821	13	1	24.02	23.66	23.37	22.54	• • •	
020232397	$02^{h}26^{m}26.04^{s}$	$-04^{o}29^{m}27.88^{s}$	1.6280	14	1	23.72	23.32	23.15	22.69		FORS
020114448	$02^{h}27^{m}00.99^{s}$ $02^{h}26^{m}59.92^{s}$	$-04^{o}45^{m}16.83^{s}$	1.6140	13	1	23.40	23.36	22.98	22.24	point-like	
020120394 020466135	$02^{h}26^{m}46.99^{s}$	$-04^{o}44^{m}30.32^{s}$ $-04^{o}18^{m}37.56^{s}$	1.6120 1.5806	14 14	1 1	21.27 21.30	20.97 21.57	20.78 21.06	20.38 21.14	point-like point-like	VIMOS
020466133	$02^{h}25^{m}29.19^{s}$	$-04^{\circ}18^{\circ}37.36^{\circ}$ $-04^{\circ}40^{m}44.16^{s}$	1.5562	14	1	23.87	23.44	22.85	22.59	point-like	FORS
020147293	$02^{h}27^{m}07.55^{s}$	$-04^{\circ}32^{m}02.98^{s}$	1.5150	14	1	21.03	20.90	20.64	20.41	point-like	FORS
020176565	$02^{h}25^{m}28.06^{s}$	$-04^{o}36^{m}41.59^{s}$	1.5039	14	1	23.63	23.62	23.27	23.24		FORS
020223153	$02^{h}26^{m}17.52^{s}$	$-04^{o}30^{m}29.27^{s}$	1.4777	214	1	21.19	21.05	20.94	20.66	point-like	FORS
020367106	$02^{h}26^{m}34.71^{s}$	$-04^{o}11^{m}33.98^{s}$	1.3973	14	1	23.27	23.02	22.55	22.42	extended	FORS
020463196	$02^{h}27^{m}00.65^{s}$	$-04^{o}21^{m}49.00^{s}$	1.3875	14	1	24.50	24.43	23.92	23.28		
020179225	$02^{h}27^{m}02.15^{s}$	$-04^{o}36^{m}15.96^{s}$	1.3860	13	1	23.91	23.51	23.02	22.39	point-like	
020467628	$02^{h}27^{m}04.06^{s}$	$-04^{o}17^{m}09.77^{s}$	1.3582	13	1	21.98	21.82	21.62	21.36	point-like	• • • •
020258622 020165108	$02^{h}26^{m}20.06^{s}$ $02^{h}26^{m}59.85^{s}$	$-04^{o}25^{m}54.51^{s}$ $-04^{o}38^{m}12.68^{s}$	1.3386	14 13	1 1	24.45 24.71	23.85	23.47 23.79	22.74 23.09	• • •	• • •
020163108	$02^{h}26^{m}45.20^{s}$	$-04^{\circ}38^{m}12.68^{s}$ $-04^{\circ}38^{m}30.58^{s}$	1.3219 1.3208	13 14	1	23.89	24.05 23.62	23.79	23.12	• • •	FORS
020103018	$02^{h}27^{m}36.06^{s}$	$-04^{\circ}38^{\circ}30.38^{\circ}$ $-04^{\circ}44^{m}41.89^{s}$	1.3208	13	1	23.89	23.44	23.29	22.86		
020118483	$02^{h}26^{m}47.88^{s}$	$-04^{\circ}44^{\circ}41.89$ $-04^{\circ}31^{m}35.20^{s}$	1.2250	13	1	22.30	22.02	21.76	21.44	point-like	
020237445	$02^{h}25^{m}57.38^{s}$	$-04^{\circ}28^{m}46.04^{s}$	1.2138	14	1	23.93	23.54	23.06	22.43	extended	
020086859	$02^{h}26^{m}29.62^{s}$	$-04^{o}49^{m}14.41^{s}$	1.1921	13	1	22.99	21.98	21.44	20.97	point-like	
020364478	$02^{h}26^{m}49.41^{s}$	$-04^{o}11^{m}53.30^{s}$	1.1573	14	1	22.94	22.74	22.25	21.74	extended	
020243922	$02^{h}27^{m}47.33^{s}$	$-04^{o}27^{m}53.20^{s}$	1.1203	14	1	22.03	21.72	21.60	21.29	point-like	
020329650	$02^{h}26^{m}08.71^{s}$	$-04^{o}16^{m}34.53^{s}$	1.0498	14	1	21.53	21.15	20.97	20.85	point-like	• • • •
020158952	$02^{h}26^{m}17.81^{s}$	$-04^{o}39^{m}08.50^{s}$	0.8738	14	1	22.82	22.16	22.00	21.41	extended	

 Table B.1. Catalog of broad-line AGN with secure redshift (continued).

Ob ject ID	α <sub>J2000</sub>	$\delta_{J2000}$	Z	Flag	Epoch	$I_{AB}$	$B_{AB}$	$V_{AB}$	$R_{AB}$	Morphology	Remark
020351277	$02^{h}25^{m}57.41^{s}$	$-04^{o}13^{m}39.43^{s}$	0.6061	14	1	20.61	20.40	20.32	19.84	extended	
020190479	$02^{h}25^{m}45.55^{s}$	$-04^{o}34^{m}45.18^{s}$	0.1524	14	1	21.99	21.56	21.65	21.33	point-like	
1003+01	wide mode $10^h 04^m 38.83^s$	34 AGN +02°12 <sup>m</sup> 33.88 <sup>s</sup>	5.0065	14	2	10.25	19.37	10.46	10.24		
100481003 100561715	$10^{h}04^{m}26.84^{s}$	$+02^{\circ}12^{m}33.88^{\circ}$ $+02^{\circ}24^{m}44.82^{s}$	5.0065 4.3600	14 14	2 2	18.35	23.47	19.46 22.67	18.34 21.89	extended point-like	• • • •
100361713	$10^{h}03^{m}38.72^{s}$	$+02^{\circ}24^{\circ}44.82^{\circ}$ $+01^{\circ}56^{m}41.61^{s}$	3.6805	14	2	22.93	21.39	21.45	20.75	point-like	• • • •
100339330	$10^{h}03^{m}46.33^{s}$	$+01^{\circ}19^{m}11.04^{s}$	3.5553	13	1		21.39	21.43	21.15	point-like	
100471137	$10^{h}02^{m}56.58^{s}$	$+02^{o}11^{m}58.78^{s}$	3.4938	14	2	21.51	20.46	20.46	20.08	point-like	
100049642	$10^{h}03^{m}42.42^{s}$	$+01^{o}07^{m}55.37^{s}$	3.1918	13	2				20.51	point-like	
100245809	$10^h 04^m 00.36^s$	$+01^{o}40^{m}45.74^{s}$	3.0789	14	1	22.71	22.01	21.94	21.62	point-like	
100049420	$10^h 07^m 13.20^s$	$+01^{o}07^{m}53.62^{s}$	2.9450	14	2				21.57	point-like	
100168207	$10^h 04^m 36.55^s$	$+01^{o}30^{m}05.86^{s}$	2.7152	14	1	22.38	21.84	22.14	22.40	point-like	
100343840	$10^h 04^m 32.08^s$	$+01^{o}54^{m}24.12^{s}$	2.3666	14	1	20.68	20.40	20.15	19.76	point-like	FORS
100126868	$10^h 03^m 08.80^s$	$+01^{o}23^{m}16.56^{s}$	2.3302	14	1				20.34	point-like	
100578140	$10^h 04^m 29.89^s$	$+02^{o}28^{m}21.44^{s}$	2.2884	13	2	22.13	22.08	22.50	21.71	point-like	
100566130	$10^h 04^m 15.12^s$	$+02^{o}25^{m}42.17^{s}$	2.2030	14	2	22.73	22.37	22.48	21.69	point-like	
100123590	$10^h 04^m 46.72^s$	$+01^{o}22^{m}39.10^{s}$	2.0963	13	1				21.47	point-like	
100530812	$10^{h}04^{m}48.64^{s}$	$+02^{o}19^{m}44.38^{s}$	2.0201	14	2	21.00	20.53	20.75	20.39	point-like	• • •
100447217	$10^{h}03^{m}12.70^{s}$	$+02^{o}08^{m}50.66^{s}$	1.8900	13	2	22.71	22.50	22.51	21.91	point-like	
100113463	$10^{h}04^{m}07.25^{s}$ $10^{h}02^{m}48.14^{s}$	$+01^{o}20^{m}38.90^{s}$ $+01^{o}20^{m}02.29^{s}$	1.8436	14	1	• • •	• • •	• • •	20.47	point-like	2QZ
100110223 100122852	$10^{h}02^{m}48.14^{s}$ $10^{h}02^{m}11.17^{s}$	$+01^{\circ}20^{m}02.29^{s}$ $+01^{\circ}22^{m}28.58^{s}$	1.8255 1.8007	13 14	1 1	•••	•••		21.29 19.86	point-like point-like	207
100122852	$10^{h}02^{m}11.17^{s}$ $10^{h}04^{m}50.02^{s}$	$+01^{\circ} 22^{m} 28.58^{\circ} +02^{\circ} 16^{m} 42.21^{s}$	1.8007	14 14	2	22.71	22.47	22.18	21.64	extended	2QZ
100307363	$10^{h}04^{m}38.01^{s}$	$+02^{o}10^{m}42.21^{s}$ $+02^{o}09^{m}25.07^{s}$	1.7842	13	1	20.46	20.31	20.36	20.03	point-like	
100431893	$10^{h}03^{m}30.37^{s}$	$+02^{\circ}09^{\circ}23.07$ $+01^{\circ}38^{m}51.18^{s}$	1.7647	14	1	21.37	21.30	21.33	21.09	point-like	FORS
100292682	$10^{h}03^{m}11.33^{s}$	$+01^{\circ}47^{m}01.56^{s}$	1.5487	14	1				21.45	extended	FORS
100046262	$10^h 07^m 34.87^s$	$+01^{o}07^{m}13.95^{s}$	1.4627	14	2				20.89	point-like	SDSS
100198426	$10^h 03^m 42.73^s$	$+01^{o}34^{m}12.51^{s}$	1.3372	14	1	23.32	22.96	22.82	22.09	point-like	
100139500	$10^h02^m57.37^s$	$+01^{o}25^{m}40.38^{s}$	1.2478	13	1				20.96	point-like	
100327652	$10^h 03^m 13.81^s$	$+01^{o}52^{m}13.97^{s}$	1.2173	14	1	23.85	23.43	22.90	22.39	extended	FORS
100048462	$10^h 03^m 13.77^s$	$+01^{o}07^{m}41.06^{s}$	1.2028	13	2				20.43	point-like	
100184041	$10^h 03^m 49.53^s$	$+01^{o}32^{m}12.26^{s}$	1.2028	14	1	23.44	22.94	22.88	21.87	point-like	
100210521	$10^h 03^m 27.33^s$	$+01^{o}35^{m}50.91^{s}$	1.1723	14	1	22.05	21.73	21.56	21.58	point-like	
100338914	$10^h 04^m 13.45^s$	$+01^{o}53^{m}41.38^{s}$	1.1584	14	1	20.15	19.80	19.78	19.73	extended	
100241696	$10^{h}04^{m}11.84^{s}$	$+01^{o}40^{m}06.47^{s}$	1.1112	13	1	22.59	21.89	22.19	21.95	point-like	• • • •
100190464	$10^{h}04^{m}25.14^{s}$	$+01^{o}33^{m}07.74^{s}$	1.0760	14	1	22.98	22.38	22.41	21.66	extended	• • •
100641029	10 <sup>h</sup> 04 <sup>m</sup> 00.44 <sup>s</sup>	+02°41 <sup>m</sup> 22.83 <sup>s</sup>	0.8322	14	2	22.18	21.52	21.70	21.08	extended	•••
1400+05 140431249	wide mode $13^h 55^m 47.47^s$	28 AGN +05°11 <sup>m</sup> 21.63 <sup>s</sup>	3.8452	14	2				21.42		
140451249	$13^h 58^m 37.30^s$	$+05^{\circ}17^{m}14.44^{s}$	3.2900	14	2	20.92	19.92	19.89	20.11	• • • •	•••
140191403	$13^h 57^m 44.60^s$	$+04^{\circ}34^{m}42.28^{s}$	3.1704	14	2	20.72		21.60	22.10		• • •
140156421	$13^h 57^m 54.50^s$	$+04^{\circ}29^{m}28.69^{s}$	3.1464	14	2	22.76	21.78	21.80	21.74		
140493205	$13^h 57^m 36.79^s$	$+05^{\circ}21^{m}53.11^{s}$	2.8650	14	2		21.82	21.69	21.61		
140040016	$13^h 58^m 30.18^s$	$+04^{o}10^{m}08.54^{s}$	2.8379	13	2	21.29	21.44	21.45	21.49		
140432542	$13^h 55^m 41.68^s$	$+05^{o}11^{m}36.10^{s}$	2.8000	14	2				21.80		
140523286	$13^h 58^m 30.57^s$	$+05^{o}27^{m}02.35^{s}$	2.7100	13	2	20.50	20.24	19.95	19.92		
140373668	$13^h 55^m 52.45^s$	$+05^{o}01^{m}24.81^{s}$	2.3130	14	2				20.98		
140338871	$13^h 55^m 40.98^s$	$+04^{o}56^{m}17.57^{s}$	2.1084	14	2				22.23		
140166360	$13^h 55^m 55.44^s$	$+04^{o}31^{m}07.70^{s}$	2.1000	14	2				21.30		
140166951	$13^h 55^m 54.92^s$	$+04^{o}31^{m}14.32^{s}$	1.9912	14	2				21.79		
140265284	$13^h 55^m 42.76^s$	$+04^{o}45^{m}46.62^{s}$	1.8549	13	2				21.41	• • •	• • •
140520998	13 <sup>h</sup> 57 <sup>m</sup> 53.93 <sup>s</sup>	$+05^{o}26^{m}39.07^{s}$	1.8293	13	2	22.12	21.09	21.10	20.84	• • • •	• • •
140363408	13 <sup>h</sup> 58 <sup>m</sup> 36.16 <sup>s</sup>	$+04^{o}59^{m}49.74^{s}$	1.8260	13	2	22.12	21.86	21.72	21.81	•••	• • •
140495178	$13^h 59^m 33.29^s$	$+05^{\circ}22^{m}09.08^{s}$	1.8241	13	2	21.77	21.05	20.71	20.75	•••	• • •
140433507	$14^{h}00^{m}33.04^{s}$ $14^{h}01^{m}34.46^{s}$	$+05^{o}11^{m}48.09^{s} +04^{o}56^{m}17.27^{s}$	1.7645	13 14	2	21.20	21.14	21.56	21.09	•••	• • •
140338689 140441955	$13^h 58^m 28.26^s$	$+04^{\circ}36^{\circ}17.27^{\circ}$ $+05^{\circ}13^{m}11.92^{s}$	1.4420 1.4290	13	2 2	22.01 23.15	21.44 21.94	21.03 21.47	20.69 22.01	•••	• • • •
140441933	$13^h 58^m 16.55^s$	$+03^{\circ}13^{\circ}11.92^{\circ}$ $+04^{\circ}51^{m}35.36^{s}$	1.4290	13	2	23.13	21.94	21.47	21.02	•••	•••
140303471	$13^h57^m56.92^s$	$+04^{\circ}31^{\circ}35.30$ $+04^{\circ}39^{m}20.01^{s}$	1.3053	13	2	21.04	22.01	21.47	21.66		
140433055	$13^h 56^m 49.40^s$	$+05^{\circ}11^{m}43.77^{s}$	1.2077	13	2			21.91	22.28		
140306523	$13^h 56^m 49.91^s$	$+04^{\circ}51^{m}37.87^{s}$	1.1902	13	2			19.72	20.06		
140192158	$13^h 58^m 35.43^s$	$+04^{o}34^{m}49.21^{s}$	1.1265	13	2	22.79	22.34	21.97	22.06		
140443623	$13^h 58^m 13.27^s$	$+05^{o}13^{m}28.45^{s}$	1.1195	14	2	22.44	21.98	22.05	21.43		
140278593	$13^h 59^m 44.60^s$	$+04^{o}47^{m}40.37^{s}$	1.0460	13	2	20.68	20.18	20.68	20.45		
140215102	$13^h 56^m 39.41^s$	$+04^{o}38^{m}14.32^{s}$	0.5487	14	2			21.14	20.94		
140360727	$13^h 55^m 44.37^s$	$+04^{o}59^{m}15.10^{s}$	0.1236	14	2				18.58		
2217+00	wide mode	105 AGN									
220567224	$22^{h}16^{m}44.02^{s}$	$+00^{o}13^{m}48.54^{s}$	5.0042	14	1		22.90	21.66	20.07	point-like	
220437943	$22^{h}20^{m}50.80^{s}$	$+00^{o}19^{m}59.53^{s}$	4.6694	14	2		21.83	20.60	20.10	point-like	
220490264	$22^h 17^m 05.70^s$	$-00^{o}13^{m}07.28^{s}$	4.6677	14	2		21.94		20.42	point-like	

 $\textbf{Table B.1.} \ \textbf{Catalog of broad-line AGN with secure redshift (continued)}.$ 

2202067678   22°073247   +00°275381   4   2   2   23.09   21.33   20.11   20.14   point-like	Ob ject ID	$\alpha_{J2000}$	$\delta_{J2000}$	Z	Flag	Epoch	$I_{AB}$	$B_{AB}$	$V_{AB}$	$R_{AB}$	Morphology	Remark
22020767678   2**2**1**95.2**   -10**10**0**10**3**1.3**1.1**1.4*   2												
220010871   22019	220267678	$22^{h}21^{m}32.55^{s}$	$+01^{o}00^{m}05.84^{s}$		14	2				21.34		
220005572   221   ms   ms   ms   ms   ms   ms   ms   m	220270600	$22^{h}21^{m}50.78^{s}$	$+01^{o}01^{m}02.34^{s}$		14							
220055592		$22^h 14^m 28.40^s$	$+00^{\circ}27^{m}32.40^{s}$	3.6952	214	1				21.78	point-like	
2202099162   22  19-94.56	220055529	$22^h 15^m 54.10^s$	$+00^{o}40^{m}55.47^{s}$	3.5941	13	1				21.42	point-like	
2202099742   2204   Primer   2204   2204   2205	220300661	$22^h 19^m 32.96^s$	$+01^{o}10^{m}46.87^{s}$	3.5879	214	2				19.59	extended	
220153747   22*18**19.40*   01*1**11.53*   3.13*18   14   2	220576935	$22^h 17^m 22.27^s$	$+00^{o}16^{m}40.41^{s}$	3.3650	14	2	22.10	20.86	20.92	20.79	point-like	
220157477   22*118**0*140*   0*1*1**11.53*   3.1518   14   2	220359141	$22^h 19^m 54.56^s$	$-00^{o}15^{m}46.22^{s}$	3.1582	214	2				22.64	extended	
220137904   22*18*70.04*   -010*19*0.72*2   3.1373   14   2	220157547	$22^h 13^m 51.40^s$	$+01^{o}11^{m}11.53^{s}$	3.1518	14					22.19	extended	
220015860   22°18"8521"   00°34"85072"   3.1334	220133794	$22^h 18^m 00.48^s$	$+01^{o}04^{m}07.32^{s}$	3.1473	14					22.16	point-like	
2202093916   2219°09417	220617869	$22^h 18^m 52.17^s$	$+00^{o}34^{m}50.72^{s}$	3.1334	14	2	24.11		22.27	22.25	point-like	
220391155   220209763   220209763   220397	220215380	$22^h 19^m 43.32^s$	$+00^{\circ}41^{m}19.18^{s}$	3.1300	14	2	19.91	19.09	18.98	19.01	point-like	
220301155   22*19**84.28*	220576817	$22^h 15^m 09.17^s$	$+00^{\circ}16^{m}42.38^{s}$	3.0957	14	1				21.81	point-like	
220051728   2211786581	220309346	$22^{h}20^{m}43.12^{s}$	$+01^{o}13^{m}51.19^{s}$	3.0899	14	2				22.11	point-like	
220575888   22419786.55	220391155	$22^h 18^m 54.28^s$	$-00^{\circ}00^{m}58.53^{s}$	3.0870	14	2	21.78	21.03	20.98	20.89	point-like	
220133699   22\$\tau\$1978.66   \tau\$1 \tau\$1 \tau\$1   \tau\$1   \tau\$2   \tau\$1.   \tau\$2   \tau\$1.   \tau\$2   \tau\$1.   \tau\$2   \tau\$1.   \tau\$2   \tau\$2.   \tau\$3.   \tau\$2.   \tau\$3.   \tau\$3.	220205172		$+00^{\circ}37^{m}10.08^{s}$	3.0759	14	2	19.94	19.30	19.06	19.06	point-like	
2205680912   22°\$18"85.95°   +00°1"195.28°   3.0435   14   2   23.15   22.48   22.03   21.70   point-like   220041690   22°\$11"844.77   +00°4"116.67°   3.0015   14   1	220575888		$+00^{\circ}16^{m}23.09^{s}$	3.0755	14	1	22.16	21.50	21.23	21.25	point-like	
2200164109   22 <sup>h</sup> 14"88.78   +000"0"12.45   3.035	220133609		$+01^{o}04^{m}02.27^{s}$	3.0507	14	2				20.31	extended	
220046647   22\$\tau\$178477   \tau\$10787325   2.9096   2.14   1	220580912			3.0432	13	1				22.10	point-like	
22014408   22\$\(^{1973}\) 34.7\(^{19}\)   +00^2\(^{1973}\) 35.8\(^{19}\)   +00^2\(^{1973}\) 35.8\(^{19}\)   +20^2\(^{1973}\) 35.8\(^{19}\)   +20^2\(^{1973}\) 35.8\(^{19}\)   +20^2\(^{1973}\) 35.8\(^{19}\)   +20^2\(^{1973}\) 35.8\(^{19}\)   +20^2\(^{1973}\)	220410190	$22^h 18^m 58.92^s$	$+00^{o}07^{m}12.45^{s}$	3.0335	14	2	23.15	22.48	22.03	21.70	point-like	
220181902   22 <sup>h</sup> 197936.35   +00°24794.85   2.8558   14   2   2.33   2.264   2.174   2.15   2.202814118   22 <sup>h</sup> 197934.55   -00°39710.88°   2.8136   14   2   2.33   2.264   2.174   2.14   point-like     2.20372036   22 <sup>h</sup> 2070.73°   -00°10°0.28°   2.7422   14   1   20.52   20.29   19.63   19.45   point-like     2.20372036   22 <sup>h</sup> 2070.73°   -00°10°0.28°   2.7081   14   2   20.5   20.29   19.63   19.45   point-like     2.20372036   22 <sup>h</sup> 2070.73°   -00°10°0.28°   2.7081   14   2   20.5   20.29   19.63   19.45   point-like     2.2001963   22 <sup>h</sup> 19793.47°   -00°250°0.28°   2.6899   13   2       2.219   point-like     2.2001963   22 <sup>h</sup> 19793.47°   -00°250°0.28°   2.6989   13   2       2.219   point-like     2.2001963   22 <sup>h</sup> 1870.15°   -00°250°0.28°   2.6989   13   2       2.171   point-like     2.2001963   22 <sup>h</sup> 1870.15°   -00°250°0.28°   2.6980   13   2       2.171   point-like     2.2001963   22 <sup>h</sup> 1870.15°   -00°250°0.28°   2.5940   14   1         2.171   point-like   FORS   22046330   22 <sup>h</sup> 2070.73°   -00°250°0.23°   2.4875   14   1   2.197   2.161   2.100   2.091   point-like     22040194   22 <sup>h</sup> 207973.47°   -00°250°0.23°   2.2934   14   1   2.197   2.161   2.100   2.091   point-like     22040194   22 <sup>h</sup> 207973.47°   -00°250°0.23°   2.2934   14   1   2.197   2.161   2.100   2.091   point-like     22040194   22 <sup>h</sup> 207973.37°   -00°26973°   2.2934   14   1   2.197   2.161   2.100   2.091   point-like     22040194   22 <sup>h</sup> 207973.47°   -00°269747°   2.1610   14   1       2.110   2.099   point-like     2.2016060   22 <sup>h</sup> 1979.59°   -00°249775°   2.0405   2.100   2.1919   2.100   2.1919   2.100   2.1919   2.100   2.1919   2.100   2.1919   2.100   2.1919   2.100   2.1919   2.100   2.1919   2.100   2.1919   2.100   2.1919   2.100   2.1919   2.100   2.1919   2.100   2.1919   2.100   2.1919   2.100   2.1919   2.100   2.1919   2.100   2.1919   2.100   2.1919   2.100   2.1919   2.100   2.100   2.1919   2.100   2.100   2.100   2.100	220056847			3.0015	14	1				21.38	point-like	
220208314   22\( 22\) 1-79\( 3.4\) 22\( 0.7\) 1-70\( 0.5\) 3   -00\( 0.7\) 1-70\(0.7\) 1-70\( 0.7\) 1-70\( 0.7\) 1-70\( 0.7\) 1-70\( 0.7\) 1-70\(0	220044408		$+00^{\circ}37^{m}33.52^{s}$	2.9096	214	1	21.65	21.54	21.46	21.18	point-like	FORS
220154118   22* 17**a4.45*	220181962			2.8558	14			18.76	18.60		extended	
220556037   22*117**05.53*   +00**10**19.85*   2.7422   14	220208314		$+00^{\circ}38^{m}40.82^{s}$	2.8204	14				21.74		point-like	
2201472036   22*0702.78*   -00*16*'09.28*   2.7081	220514118		$-00^{\circ}03^{m}10.88^{s}$		14	2					point-like	
220141562   22 <sup>0</sup>  17 <sup>m4</sup> 1,15  +0 106 <sup>m2</sup> 6,48 <sup>8</sup>   2.6899   13   2					14		20.52	20.29	19.63		point-like	
22001963   22 <sup>h</sup>   13 <sup>m</sup> 51.58 <sup>k</sup>   400 <sup>n</sup> 25 <sup>m</sup> 01.30 <sup>l</sup>   2.6890   14   1         22.19   point-like												
220457748   22 <sup>5</sup> 14"09.13'   -00°2"17.14'   2.6490   13   2       2.070   point-like   FORS   22008629   22 <sup>5</sup> 18"01.51'   +00°53"19.83'   2.7590   14   1         2.171   point-like     Considerable												
220986629   22 <sup>h</sup> 18"01.51											point-like	
220404101   22 <sup>h</sup> 21"29.86' +00"04"30.35'   2.4827   14   2   19.27   19.09   19.08   19.19   point-like												
220446330   22\(^{\alpha}\)   270\(^{\alpha}\)   275\(^{\alpha}\)   40\(^{\alpha}\)   2.2944   14   1   2.197   21.61   21.00   20.91   extended   FORS   220441794   22\(^{\alpha}\)   270\(^{\alpha}\)   2.2943   44   1   2.197   21.61   21.00   20.91   extended   FORS   220441794   22\(^{\alpha}\)   270\(^{\alpha}\)   2.3243   44   2   21.01   20.92   20.97   20.74   point-like     22035977   22\(^{\alpha}\)   270\(^{\alpha}\)   2.1919   14   2   21.06   20.92   20.97   20.74   point-like     220350783   22\(^{\alpha}\)   270\(^{\alpha}\)   2.1919   14   2   21.06   20.92   20.97   20.74   point-like     2204507863   22\(^{\alpha}\)   17\(^{\alpha}\)   2.1919   14   2   21.06   20.92   20.97   20.74   point-like     2204507863   22\(^{\alpha}\)   17\(^{\alpha}\)   2.1200   14   2       21.03   point-like     2204507863   22\(^{\alpha}\)   17\(^{\alpha}\)   2.1200   14   2       21.03   point-like     220450868   22\(^{\alpha}\)   17\(^{\alpha}\)   2.0405   14   2       21.03   point-like     220450868   22\(^{\alpha}\)   17\(^{\alpha}\)   2.0125352   22\(^{\alpha}\)   17\(^{\alpha}\)   2.0125352   2.0125352   2.014\(^{\alpha}\)   2.0128   14   2       21.15   point-like     220531803   22\(^{\alpha}\)   17\(^{\alpha}\)   2.001\(^{\alpha}\)   2.0128   14   2       21.75   point-like     220531803   22\(^{\alpha}\)   27\(^{\alpha}\)   200\(^{\alpha}\)   200\(^{\alpha}\)   200\(^{\alpha}\)   200\(^{\alpha}\)   200\(^{\alpha}\)   21.44   2       21.75   point-like     220531803   22\(^{\alpha}\)   27\(^{\alpha}\)   27\(^												FORS
220544855   22\$\frac{h}{17\mathrm{m}} 27,71\$   +00\circ 06\sigma 52.80\$   2.2934   14   1   21.97   21.61   21.00   20.91   extended   FORS   220401794   22\sigma 20\sigma 52.76\$   +00\circ 49\sigma 18.10\$   2.1919   14   2   21.06   20.92   20.97   20.74   point-like     22035977   22\sigma 52\sigma 67\sigma 52\sigma 16\sigma 27.06\$   +00\circ 14\sigma 62.39\$   2.1610   14   1   21.00   20.97   point-like     22030245   22\sigma 17\sigma 52.14\$   +01\circ 00\circ 29.22\$   2.1502   14   2       21.10   20.79   point-like     220459566   22\sigma 17\sigma 52.14\$   +01\circ 00\circ 29.12\$   2.1502   14   2       21.03   point-like     220470488   22\sigma 13\sigma 55.40\$   -00\circ 21\sigma 40.75\$   2.0405   14   2       21.03   point-like     220453658   22\sigma 17\sigma 55.54\$   +00\circ 20\circ 21\sigma 40.20\$   2.0128   14   2       21.03   point-like     22055233   22\sigma 14\sigma 30.6\$   +01\sigma 17\sigma 30.5\$   2.0128   14   2       2.1.55   point-like     22055230   22\sigma 17\sigma 55.52\$   +00\circ 02\sigma 43.75\$   1.9932   14   2       2.1.55   point-like     22055230   22\sigma 17\sigma 55.52\$   +00\circ 02\sigma 43.75\$   1.9932   14   2       2.1.55   point-like     22055230   22\sigma 17\sigma 55.52\$   +00\circ 02\sigma 43.75\$   1.9932   14   2       2.1.55   point-like     220552308   22\sigma 17\sigma 55.52\$   +00\circ 02\sigma 43.75\$   1.9932   14   2       2.1.55   point-like     220552308   22\sigma 17\sigma 55.52\$   +00\circ 02\sigma 43.75\$   1.9932   14   2       2.1.55   point-like     220552308   22\sigma 17\sigma 55.52\$   +00\circ 02\sigma 43.75\$   1.8810   13   2   2.1.23   21.69   21.04   21.42   point-like     220552308   22\sigma 13\sigma 14   2   2.1.23   21.69   21.04   21.42   point-like     220082140   22\sigma 13\sigma 14   1.8000   13   2   2.1.23   21.69   21.04   21.24   20.14   20.14   20.14   20.14   20.14   20.14   20.14   20.14   2												
220401794   22\(^{\textsf{D}}20\) = 27.43\(^{\textsf{S}} \) + 00\(^{\textsf{O}}3\) = 3.33\(^{\textsf{S}} \) = 22.1919   14   2   21.06   20.92   20.97   20.74   point-like												
220235977   22\(^{3}\)2078-52.76\(^{5}\) +00\(^{9}\)^{9}\)18.10\(^{5}\) 2.1919   14   2   21.06   20.92   20.97   20.74   point-like												FORS
2201567863   22 <sup>9</sup> 16""27.06'   +00°14"02.32'   2.1610   14   1     21.10   20.79   point-like   220130245   22 <sup>1</sup> 17"52.14'   +01°02"59.22'   2.1502   14   2       19.65   point-like     22045956   22 <sup>1</sup> 17"51.07'   -00°26"19.47'   2.1220   14   2       21.20   point-like     220470488   22 <sup>1</sup> 13"55.40'   -00°21"40.75'   2.0405   14   2       21.20   point-like     220463685   22 <sup>1</sup> 17"59.99'   -00°24"40.20'   2.0300   14   2       21.19   point-like     22015352   22 <sup>1</sup> 14"30.06'   +01°10"33.05'   2.0128   14   2       21.19   point-like     220531803   22 <sup>1</sup> 13"55.52'   +00°02"44.37'   1.9932   14   2       21.75   point-like     22056230   22 <sup>1</sup> 12"4"55.52'   +00°02"44.37'   1.9932   14   2       21.69   point-like     2205653187   22 <sup>1</sup> 16"35.64'   +00°09"04.83'   1.8810   13   2   21.23   21.69   21.04   21.42   point-like     220825140   22 <sup>1</sup> 15"32.40'   +00°48"36.29'   1.8484   14   1       20.59   point-like     220308643   22 <sup>2</sup> 20"02.34'   +01°13"37.14'   1.8007   13   2     2.10.5   2.182   point-like     220308643   22 <sup>2</sup> 20"00.34'   +01°13"37.14'   1.8007   13   2     2.10.5   2.182   point-like     220409734   22 <sup>1</sup> 18"16.60'   +00°07"17.30'   1.7738   13   2   2.32   2.25   2.25   2.182   point-like     2204709734   22 <sup>1</sup> 18"16.60'   +00°07"01.37'   1.7415   13   2   2.32   2.25   2.25   2.25   2.25   2.25   2.25   2.20   2.21   2.20   2.21   2.20   2.21   2.20   2.21   2.20   2.21   2.20   2.20   2.21   2.20   2.21   2.20   2.20   2.21   2.20   2.20   2.20   2.21   2.20												
220130245   22 <sup>h</sup> 17 <sup>m</sup> 52.14 <sup>s</sup>   +01°02 <sup>m</sup> 59.22 <sup>s</sup>   2.1502   14   2       19.65   point-like							21.06	20.92				
220459956   22 <sup>h</sup> 17 <sup>m</sup> 11.07 <sup>s</sup>   -00°26 <sup>m</sup> 19.47 <sup>s</sup>   2.1220   14   2       21.03   point-like									21.10			
220470488   22 <sup>h</sup> 13 <sup>m</sup> 55.40 <sup>s</sup>   -00°21 <sup>m</sup> 40.75 <sup>s</sup>   2.0405   14   2       21.03   point-like												
$ \begin{array}{c ccccccccccccccccccccccccccccccccccc$							• • •					
220125352   22\(^{\textsf{h}} 14\)   2							• • •					
220531803         22h15m55.52s + 00002m44.37s   1.9932   14   2           21.75   point-like     220562230   22h17m47.95s   +000°12m23.74s   1.9711   13   2   21.95   21.81   21.94   21.32   point-like												
220562230												
220365504         22h2m52.40³ -00°13m02.95⁵ 1.9447         13         2           21.69 point-like point-like point-like           220551387         22h1sm32.40⁵ +00°09m04.83⁵ 1.8810         13         2         21.23         21.69         21.04         21.42         point-like point-like           220082140         22h1sm32.40⁵ +00°48m36.29⁵ 1.8484         14         1           20.59 point-like point-like           220308643         22h2m02.34⁵ +01°13m37.14⁵ 1.8007         13         2           21.75 point-like           220438495         22h2m04.64⁵ +00°20m17.30⁵ 1.7738         1.7388         13         2         22.5         22.5         21.82 point-like           2204370320         22h18m13.11⁵ -00°11m00.04⁵ 1.7445         13         2         2          20.50         20.06 point-like           22049734         22h18m16.60⁵ +00°07m01.37⁵ 1.7415         13         2         2          22.04 point-like           22055999         22h18m28.66° +00°07m01.37⁵ 1.7415         13         2         2          22.04 point-like           220559199         22h18m36.60° +00°07m01.37⁵ 1.7415         13         2         2												
220551387         22h16m35.64s         +00°09m04.83s         1.8810         13         2         21.23         21.69         21.04         21.42         point-like            220082140         22h15m32.40s         +00°48m36.29s         1.8484         14         1           20.59         point-like         FORS           220090821         22h15m46.25s         +00°50m58.51s         1.8326         13         1           20.40         point-like            22030843         22h20m0.34s         +01°13m37.14s         1.8007         13         2          21.75         point-like            220438495         22h20m0.46.4s         +00°20m17.30s         1.7738         13         2         23.02         22.54         22.25         21.82         point-like            220437320         22h18m31.11s         -00°11m0.04s         1.7445         13         2         23.22         22.54         22.25         21.82         point-like            220159199         22h1sm51.6s         +00°11m4.01s         1.6815         13         2         23.23         22.90         22.41         21.74         point-like							21.95	21.81	21.94		1	
220082140         22h15m32.40s         +00°48m36.29s         1.8484         14         1           20.59         point-like         FORS           220090821         22h15m46.25s         +00°50m58.51s         1.8326         13         1          20.40         point-like            220308643         22h20m02.34s         +01°13m37.14s         1.8007         13         2           21.75         point-like            220438495         22h20m04.64s         +00°20m17.30s         1.7738         13         2         23.02         22.54         22.25         21.82         point-like            220409734         22h18m13.11s         -00°11m00.04s         1.7445         13         2         20.50          20.06         point-like            22041934         22h18m57.05s         +01°11m40.39s         1.7217         13         2           22.04         point-like            220151919         22h18m57.05s         +00°14m44.01s         1.6815         13         2         20.33         20.28         point-like            220371301         22h2m86.57s												
220090821												
$\begin{array}{cccccccccccccccccccccccccccccccccccc$												
$\begin{array}{cccccccccccccccccccccccccccccccccccc$												
220370320												
220409734         22h18m16.60s         +00°07m01.37s         1.7415         13         2         23.23         22.90         22.41         21.74         point-like            220159199         22h15m57.0ss         +01°11m40.39s         1.7217         13         2           22.04         point-like            220427244         22h21m28.67s         +00°14m44.01s         1.6815         13         2         20.83         20.57         20.33         20.28         point-like            220371301         22h20m28.72s         -00°10m28.43s         1.6452         13         2           22.06         point-like            220566905         22h14m02.39s         +00°13m49.58s         1.5285         13         1           22.27         point-like            220610034         22h18m14.20s         +00°20m49.73s         1.5135         14         1         20.77         20.86         20.60         20.54         extended         FORS           220568559         22h14m32.32s         +00°41m16.29s         1.4980         13         1           22.10         point-like <td></td>												
220159199         22h15m57.05s         +01e11m40.39s         1.7217         13         2           22.04         point-like            220427244         22h21m28.67s         +00e14m44.01s         1.6815         13         2         20.83         20.57         20.33         20.28         point-like            220371301         22h2e0m28.72s         -00e01em28.43s         1.6452         13         2           22.06         point-like            220566905         22h1m20.39s         +00e01m28.43s         1.5285         13         1           22.27         point-like            220610034         22h18m14.20s         +00e02em49.73s         1.5135         14         1         20.77         20.86         20.60         20.54         extended         FORS           220327763         22h18m29.94s         -00e03em35.89s         1.5007         13         2           21.21         point-like            220669820         22h14m3.23s         +00e04m16.29s         1.4980         13         1           22.10         point-like												
$\begin{array}{cccccccccccccccccccccccccccccccccccc$												
$ \begin{array}{cccccccccccccccccccccccccccccccccccc$												
$\begin{array}{cccccccccccccccccccccccccccccccccccc$												
$ \begin{array}{cccccccccccccccccccccccccccccccccccc$												
$\begin{array}{cccccccccccccccccccccccccccccccccccc$												
$\begin{array}{cccccccccccccccccccccccccccccccccccc$												
$\begin{array}{cccccccccccccccccccccccccccccccccccc$												
$\begin{array}{cccccccccccccccccccccccccccccccccccc$												
$\begin{array}{cccccccccccccccccccccccccccccccccccc$												
$ \begin{array}{cccccccccccccccccccccccccccccccccccc$												
$\begin{array}{cccccccccccccccccccccccccccccccccccc$												
$\begin{array}{cccccccccccccccccccccccccccccccccccc$												
$ \begin{array}{cccccccccccccccccccccccccccccccccccc$												
$ \begin{array}{cccccccccccccccccccccccccccccccccccc$												
220093875 $22^{h}17^{m}48.64^{s} +00^{o}51^{m}50.39^{s} 1.3365$ 14 1 21.83 point-like FORS 220542377 $22^{h}17^{m}10.42^{s} +00^{o}06^{m}04.72^{s} 1.3097$ 13 1 22.24 21.95 21.53 21.12 point-like												
$220542377$ $22^{h}17^{m}10.42^{s}$ $+00^{o}06^{m}04.72^{s}$ $1.3097$ $13$ 1 $22.24$ $21.95$ $21.53$ $21.12$ point-like												
200054105 20015747775 .0004070005 12057 14 1												
	220054185		$+00^{\circ}40^{m}29.96^{s}$	1.3057	14	1				21.59	point-like	

**Table B.1.** Catalog of broad-line AGN with secure redshift (continued).

Ob ject ID	α <sub>J2000</sub>	$\delta_{J2000}$	Z	Flag	Epoch	$I_{AB}$	$B_{AB}$	$V_{AB}$	$R_{AB}$	Morphology	Remark
220591287	$22^h 16^m 49.05^s$	$+00^{\circ}20^{m}46.27^{s}$	1.2968	14	1	23.47	23.32	22.67	22.30	extended	FORS
220525793	$22^h 14^m 05.51^s$	$+00^{o}00^{m}39.28^{s}$	1.2940	13	2				19.01	point-like	
220154139	$22^h 14^m 33.65^s$	$+01^{o}10^{m}09.87^{s}$	1.2903	13	2				22.23	extended	
220247296	$22^{h}21^{m}00.32^{s}$	$+00^{\circ}53^{m}20.89^{s}$	1.2846	13	2				21.41	point-like	
220613346	$22^h 18^m 33.73^s$	$+00^{\circ}27^{m}09.76^{s}$	1.2530	14	1	21.63	21.25	20.41	20.39	extended	FORS
220081925	$22^h 18^m 00.42^s$	$+00^{o}48^{m}31.41^{s}$	1.2167	13	1	22.79	22.40	21.80	21.68	extended	
220375302	$22^{h}21^{m}32.17^{s}$	$-00^{o}08^{m}43.44^{s}$	1.2082	13	2				21.70	extended	
220255701	$22^h 19^m 10.54^s$	$+00^{\circ}56^{m}06.93^{s}$	1.1932	14	2				19.64	point-like	
220567825	$22^h 15^m 08.48^s$	$+00^{o}14^{m}04.38^{s}$	1.1601	13	1				21.07	point-like	
220561414	$22^h 17^m 38.41^s$	$+00^{o}12^{m}07.01^{s}$	1.1243	14	2	20.60	20.24	20.09	19.98	point-like	
220357650	$22^h 19^m 58.50^s$	$-00^{o}16^{m}23.97^{s}$	1.1228	13	2				22.21	point-like	
220458211	$22^h 17^m 58.70^s$	$-00^{\circ}27^{m}07.43^{s}$	1.1049	13	2				20.54	point-like	
220107230	$22^h 16^m 56.10^s$	$+00^{\circ}56^{m}00.77^{s}$	1.0937	13	1				21.63	point-like	
220463317	$22^h 13^m 56.02^s$	$-00^{\circ}24^{m}55.47^{s}$	1.0655	13	2				19.45	point-like	
220152300	$22^h 15^m 04.35^s$	$+01^{o}09^{m}35.55^{s}$	1.0380	13	2				20.61	point-like	
220586430	$22^h 14^m 34.82^s$	$+00^{o}19^{m}24.18^{s}$	1.0285	14	1				20.35	point-like	
220125074	$22^h 17^m 56.93^s$	$+01^{o}01^{m}19.87^{s}$	0.8640	14	2				18.04	extended	
220149257	$22^h 17^m 24.33^s$	$+01^{o}08^{m}41.68^{s}$	0.8477	14	2				21.10	point-like	
220294100	$22^h 18^m 15.60^s$	$+01^{o}08^{m}42.69^{s}$	0.7411	14	2				18.13	point-like	
220504239	$22^h 16^m 23.77^s$	$-00^{\circ}07^{m}28.36^{s}$	0.7290	14	2				20.07	point-like	
220215958	$22^h 19^m 51.28^s$	$+00^{\circ}41^{m}35.99^{s}$	0.6559	14	2	22.07	21.87	21.38	21.20	point-like	
220212912	$22^h 19^m 07.95^s$	$+00^{\circ}40^{m}23.90^{s}$	0.6146	14	2	20.43	20.15	19.80	19.60	extended	
220464758	$22^h 17^m 50.50^s$	$-00^{\circ}24^{m}25.59^{s}$	0.5991	14	2				18.50	extended	
220272017	$22^{h}21^{m}33.76^{s}$	$+01^{o}01^{m}19.75^{s}$	0.5340	14	2				18.99	extended	
220608343	$22^h 18^m 22.66^s$	$+00^{o}17^{m}15.43^{s}$	0.5240	14	2	21.01	20.92	20.51	20.25	extended	
220536609	$22^h 15^m 31.65^s$	$+00^{o}04^{m}18.31^{s}$	0.4970	14	1				21.09	extended	
220554336	$22^h 14^m 44.17^s$	$+00^{o}10^{m}02.54^{s}$	0.4470	14	1				21.02	point-like	
220355666	$22^h 18^m 37.47^s$	$-00^{o}17^{m}31.44^{s}$	0.4394	14	2				18.01	point-like	
220209990	$22^h 19^m 34.17^s$	$+00^{\circ}39^{m}12.28^{s}$	0.4062	14	2	20.60	20.50	19.69	19.65	extended	
220493749	$22^h 16^m 08.78^s$	$-00^{\circ}11^{m}42.07^{s}$	0.3263	14	2				20.52	point-like	
220346642	$22^h 18^m 52.40^s$	$-00^{o}21^{m}33.62^{s}$	0.3145	14	2				18.88	extended	
220257203	$22^h 18^m 54.37^s$	$+00^{\circ}56^{m}28.06^{s}$	0.2513	14	2				18.23	extended	

- (1) Object identification number of the VVDS database;
- (2),(3) Right ascension and declination J2000.0;
- (4) Redshift;
- (5) Redshift quality flag. Flag 14 AGN have a 100% secure redshift based on at least two emission lines. Flag 13 AGN have a redshift which is based on one broad emission line with a confident identification: either no other identification is verisimilar given our spectral wavelength coverage, or some faint additional features are supporting the chosen redshift;
- (6) VVDS observation epoch;
- (7),(8),(9),(10) *B*,*V*,*R*,*I* magnitudes in the AB system. Photometry in the CDFS field is extracted from the EIS catalog (Arnouts et al. 2001) while in the 4 other fields it corresponds to the VVDS imaging survey (McCracken et al. 2003). These magnitudes are corrected for galactic extinction using the dust map provided by Schlegel et al. (1998);
- (11) Morphological classification in the *I*-band, based on the half-light radius of the object. Object with with  $I_{AB} > 22.5$  or in the CDFS and VVDS-1400+05 field are not classified (See Gavignaud et al. 2006, Sect. 7);
- (12) We indicate here, AGN for which a single broad emission line is detected in the VVDS original spectrum but for which a second line is detected at shorter wavelength either in our VIMOS and FORS follow-up programs, or in one of these spectroscopic survey: 2Qz (Croom et al. 2004), SDSS DR6 (Adelman-McCarthy & the SDSS Collaboration 2007), and the spectroscopic catalog of the CDFS (Szokoly et al. 2004).

**Table B.2.** AGN with a single emission line detected (flag 19).

CDIS	Ob ject ID				$\lambda_{BL}$						Morphology
200001725   0972*915*14   -2743*5012*   1   7319.   0.1150*16159*   23.81   23.65   23.44   23.52				(4)	(5)	(6)	(7)	(8)	(9)	(10)	(11)
				- 1	7210	0.1150g 1.6150h	22.01	22.65	22.44	22.52	
1.002037550   0.022748.099											
200295388   0925*0899   -0+10*2804   1   5963, 11300*21240*28509*   23.25   22.98   23.05   22.54     200280135   092*08*12.20*   -0+22*91.63*   1   6805, 0.0370*1.4310*2.2650*3.390*   24.07   24.36   24.28   22.35     200280135   092*08*12.20*   -0+22*91.63*   1   6805, 0.0370*1.4310*2.2650*3.390*   25.07   24.39   24.07   23.93     200280257   02*27*06.22*   -0+30*2*1.24*   1   6558, 1.3340*2.4350*   24.65   24.26   24.28   23.25     200280339   070*7*389*   -0+30*0*1.24*   1   6558, 1.3340*2.4350*   24.65   24.26   24.28   24.25   24.07   24.06   20023379   070*7*389*   -0+10*5*8.60*   2   7534, 0.1510*1.7000*   2.0510*3.250*   24.65   24.75				1	6500.	1.3220 2.4050 3.1900	24.78	24.51	23.93	23.70	•••
202093838   0226m2392   -042711273   1   7335   0.1180   1.6210   -0.4180   2.450				1	5063	1 1300b 2 1240c 2 8500d	23.25	22.08	23.05	22.54	
202046950   2226*49.92*   -04*22*51.3*   1   6805.   0.0370*1.4310*2.5667   3.0390   2.507   24.59   24.07   24.05   2.50   0.02025567   0.0222*677.06*   -04*30*1.44*   1   6558.   1.3430*2.4350*   24.65   24.26   24.26   24.27   23.78     1.00310*1.   wide mode   5.06N   1.00093239   0.0070*3839*   -04*00*2.005*   2.50*00*3.000*   2.50*00*   2											
202049550   02°26°4942°   -04°15°17.44   1 6701   0.0210°13940° 25100°3.3260°   24.59   24.15   24.17   23.07											
200215567   02°27"06.42°   -04°30°14.44°   1   6558, 13.430°2.4350°   24.55   24.15   24.17   23.78       200313773   02°26"07.76°   -04°20°14.516°   2   670.     20031373   07°07"8.89°   -01°16"83.60°   2   7554,   0.1510"1.7000°   21.80°   21.80°   21.82°   21.92°   22.91°											
10034015   wide mode   SAGN											
100093239   0'0073-8397   0'01673-869   2   7554   0.15107170007         20.29   point-like   10004830   10'037-8370   -0'1673-869   2   7554   0.15107170007         20.29   point-like   100034379   0'037-86117   -0'2770-320*   2   6564   1.3460*2-4380   22.49   22.34   22.69   22.10   extended   100033370   10'037-86117   -0'2707-320*   2   6584   1.3460*2-4380   22.49   22.34   22.68   22.16   point-like   100033370   10'037-86117   -0'2707-320*   2   6881   1.2810*2-23400*   22.49   22.34   22.68   22.16   point-like   100033370   10'047-86117   -0'2707-320*   2   6881   1.2810*2-23400*   22.86   22.21   2.173   2.178   extended   1400405*   wide mode   1.2 AGN   2   1.2810*2-23400*   22.86   22.21   2.178   2.178   extended   1400405*   wide mode   1.2 AGN   2   6155   1.2000*2-2240*2-9740*   1.99   1.972   1.960   1.9.85     140042021   1.975*8-950*   40'427-12.07   2   6881   0.0370*1-4220*2-5640*   2   2.84   2   2.41   2   2.15     1.40304390   1.407-12.544*   40'427-12.36*   2   6356   1.2600*2-2240*2-9740*   2   2.84   2   2.44   2   2.0   1.9     1.40304390											•••
100041830   0'007*8399											
Oxford   O				2	7554.	$0.1510^a 1.7000^b$				20.29	point-like
100393479   10079*43.19*   -0175*703.28*   2   6564,   1.3460*2.4380*   22.49   22.49   22.49   22.10*   extended   100573419   10079*14.34*   +0272*17.66*   2   6581,   1.2810*2.3440*   22.26*   22.26*   22.13*   21.78*   extended   100573419   10079*14.34*   +0272*17.66*   2   6581,   1.2810*2.3430*   22.88*   22.26*   22.21*   22.13*   21.78*   extended   12.000*14.000*14.100*14.											
1400-195:   wide mode   12 AGN		$10^h03^m43.19^s$				$1.3460^b \ 2.4380^c$					
H0041262   wide mode	100393370	$10^{h}03^{m}36.11^{s}$	$+02^{o}01^{m}30.20^{s}$	2	6383.	$1.2810^{b} \ 2.3440^{c}$	22.49	22.34	22.68	22.16	
140242524   13*58**93.67	100573419	$10^h 04^m 14.34^s$	$+02^{o}27^{m}17.66^{s}$	2	6381.	$1.2810^b \ 2.3430^c$	22.86	22.21	22.13	21.78	extended
14034329   3755°9.062   +04-42°21.20°   2   6804   0.0370°1.4320°2.5640°   22.84   22.42   22.00   2.19   1.10361276   13750°2.999   +04-759°3.28°   2   5775   1.0640°2.0250°   21.89   21.51   21.73   21.55   1.10400°2.103   14000°2.303   27.20   2.19   1.10400°2.303   27.20   2.19   1.10400°2.303   27.20   2.19   1.10400°2.303   27.20   2.19   1.10400°2.303   27.20   2.19   1.10400°2.303   27.20   2.19   1.10400°2.303   27.20   2.104   1.10400°2.303   27.20   2.104   1.10400°2.303   27.20   2.104   1.10400°2.303   27.20   2.104   1.10400°2.303   27.20   2.104   2.10400°2.303   27.20   2.10400°2.303   27.20   2.10400°2.303   27.20   2.10400°2.303   27.20   2.10400°2.303   27.20   2.10400°2.303   27.20   2.10400°2.303   27.20   2.10400°2.303   27.20   27.	1400+05:	wide mode	12 AGN								
H40341296	140421262	13h58m39.67s	$+05^{\circ}09^{m}40.06^{s}$		6155.	$1.2000^b \ 2.2240^c \ 2.9740^d$	19.92	19.72	19.60	19.85	
H40621676   13*59"9.999	140242524									21.59	
140342100								22.44			
140450459   13*88*172.55*   +04*59*55.90*   2   6773.   0.0320*1.4210*2.5480*   2.066   20.27*   2.000   2.048   140450459   13*58*9*24.93*   +05*10*10*10*2.15*   2.055.55*   13*58*9*4.93*   2.056.50*   0.040*1.3550*2.4520*   2.171   2.1.36   2.1.11   2.1.12   1											
140387670   13*58**93.08*   +05**14**40.05*   2   6657.   0.0140**1.3790**2.4870*   21.64   21.58   21.35   21.15   1.12   1.40387670**   13*59**94.93*   +06**46**14.84*   2   6598.   0.0040**1.3550**2.4520*   21.7   21.36   21.11   21.12   1.12											
1402887670   13*59**94.93   +06**03**83.44   2   6594   0.0040**1.3550**2.4520**   21.71   21.36   21.11   21.12   -1.1402887671   14*00**26.72**   +04*47**19.30**   2   6584   0.0030**1.3330**2.440**   19.87   19.69   19.90   19.85   -1.140373173   13*58**37.46   +05**01**2.298**   2   6090   1.170**2.1900**2.9320**   22.56   21.75   21.55   21.75   21.65   21.76   -1.200**2.200**2.200**   22.56   21.75   21.69   21.41   21.44   22.0052641   2216**05**05**   22.0052641   2216**05**05**   404**52**33.24**   2   6041   1.150**2.1640**   21.77   21.69   21.41   21.44   point-like   2202526685   22**02**05.58**   +00**99**48.73**   2   6840   0.0420**1.4450**2.5880**3.4160**   -											
140276121   13\(^{1}9\)\(^{1}9\)\(^{1}6\)\(^{1											
140371371   13*05***07461.**  1404**7**19.30**  2   6564   1.3460**2.4390**  19.87   19.69   19.90   19.85       140312115   13*57**41.81*   404**52**33.24*   2   6041   1.1590**2.1640**      21.75   21.65   21.76       220525641   22*16**31.69*   +00**00**38.07*   2   6874   0.0470**1.4570**2.6010**  21.77   21.69   21.41   21.44   point-like   220266865   22*20**050.58*  +00**09**948.73*  2   6840   0.0420**1.4450**2.5830**3.4160*        20.91   point-like   220247524   4.010**3**0.07*  2   6364   1.2750**2.3340*        22.24   point-like   220430837*  22*19**954.81*  +00**10**0.07*  2   6364   1.2750**2.3340*        22.24   point-like   220430837*  3   4.00**41**06.90*  1   6100   1.1790**2.1950*        22.05*  22.16*  220456500   22*17**2.492*  -00**27**49.19*  2   8524   0.2990**2.0460*        22.15*  point-like   220456500   22*16**0.578*  +00**09**12.66*  1   8056   0.2270**1.8780*    21.73   21.72   21.14   21.12   point-like   220455138   22*16**3.07*  -00**02**75.72   2   7387   0.1260**1.6300*      21.20   point-like   220453188   22*16**3.00**  -00**02**75.02*  2   7387   0.1260**1.6300*      21.20   point-like   220453188   22*16**3.00**  -00**02**75.02*  2   7387   0.1260**1.6300*      21.20   point-like   220453188   22*16**3.00**  -00**02**15.31*  2   7387   0.1260**1.6300*        21.20   point-like   220453188   22*16**3.00**  -00**02**15.31*  2   7387   0.1260**1.6300*  .											
140312115   13*58**37.46*   +0.9**01**22.89*   2   6001.   1.1709**2.1900**2.9320*   22.56   21.75   21.56   21.76											
2012115   13*15***P41.81*   +04***52**33.24*   2   6041											
2217+00:											
220525641   22*16*31.69'   +00*00*38.07'   2   6874   0.0420*1.1450*2.6300*   21.77   21.69   21.41   21.44   point-like   220267825   22*20*50.48"   +00*00*30*10.78"   2   6840   0.0420*1.1450*2.5830*3.4160*         20.91   point-like   220418240   22*14*06.83"   +00*10*630.20"   2   6364   1.2750*2.3340*         22.24   point-like   22043837   22*19*84.83"   +00*10*630.20"   2   6364   1.2750*2.3340*         22.24   point-like   22043837   22*19*854.81"   +00*04*06.90"   1   6100   1.1790*2.1950*     22.15   extended   220456500   22*13*53.81"   +00*04*06.90"   1   6100   1.1790*2.1950*       22.25   point-like   220456500   22*17*24.92"   -00*27*49.19"   2   8524   0.2990*2.0460*         22.35   point-like   22045780*2   22*16*05.74"   +00*09*12.66"   1   8056   0.2270*1.8780*   21.73   21.72   21.14   21.12   point-like   22045780*2   22*16*05.74"   +00*09*12.66"   1   8056   0.2270*1.8780*   21.73   21.72   21.14   21.12   point-like   22045780*2   22*16*05.74"   +00*09*12.66"   1   7552   0.1200*1.6370*       21.20   point-like   22045780*2   22*16*05.74"   +00*09*54.38*   2   7280   0.1090*1.6020*       21.20   point-like   220415034   22*19*10*1.42"   +00*09*1.33"   2   7206   0.0980*1.5750*   21.73   21.68   21.40   21.08   point-like   220415034   22*19*10*1.42"   +00*09*1.33"   2   7380   0.090*1.5560*   22.15   22.21   21.64   21.47   point-like   220442138   22*19*10*1.21"   +00*09*1.33"   2   7380   0.090*1.6020*       22.10   20.18*2.21*2.11*2.11*2					0041.	1.1590" 2.1640"			21.72	22.10	•••
20056865   22½0°50.58   +00°50°48.73°   2   6840   0.0420°1.4450° 2.5830° 3.4160³       19.73   point-like   2020177254   22½°10°54.48°   +01°03°*10.78°   2   6850   1.3050° 2.3780°       20.91   point-like   2021430837   22½°13°54.81°   +01°07°29.30°   2   6193   1.2130° 2.2440°       2.224   point-like   202056092   22½°13°53.81¹   +00°41°630.20°   2   6193   1.2130° 2.2440°       2.200   point-like   202056092   22½°13°53.81¹   +00°41°60.00°   1   6100.   1.1790° 2.1950°       2.200   point-like   202056092   22½°13°53.81¹   +00°41°60.00°   2   5956   1.1290° 2.1200°       2.2.16   extended   22045600   22½°17°24.92°   -00°27°2719.19°   2   8524   0.2990° 2.0460°       2.2.55   point-like   220450780   22½°16°37.41°   -00°30°27.37°   2   7543   0.1490° 1.6900°       2.1.11   2010t-like   220514141   22½°15°30.67°   -00°02°57.02°   2   7387   0.1260°   1.6900°       2.1.20   point-like   220514147   22½°15°30.67°   -00°02°57.02°   2   7387   0.1260°   1.6900°       2.1.20   point-like   220514187   22½°15°30.67°   -00°02°57.02°   2   7387   0.1260°   1.620°       2.1.20   point-like   220415034   22½°11°04.42°   +00°09°11.33°   2   7206   0.0980° 1.5750°   2.133   2.168   2.140   2.100   point-like   220415034   22½°11°04.94°   +00°09°11.33°   2   7206   0.0980° 1.5750°   2.133   2.168   2.140   2.140   point-like   220423836   22½°17°46.44°   +00°21°26.58°   1   66956   0.0600° 1.4850° 2.6440°   24.33   23.25   22.14   2.140   point-like   22043836   22½°17°46.44°   +00°31°26.58°   1   66956   0.0600° 1.4850° 2.6440°   24.33   23.25   22.14   2.140   point-like   220458678   22½°15°65.93°   -00°53°39.78°   2   6787   0.0340° 1.4260° 2.5550°     2.1.29   point-like   220458678   22½°15°65.93°   -00°53°39.78°   2   6787   0.0050° 1.4360° 2.6410°   2.15   2.221   2.164   2.140   point-like   220458678   22½°15°6.69°   22½°15°6.69°   22½°15°6.69°   2.25°59.79°   2.25°59.79°   2.25°59.79°   2.25°59.79°   2.25°590°   2.25				2	6874	0.0470a 1.4570b 2.6010c	21.77	21.60	21.41	21.44	point like
2201777254   22 <sup>h</sup> 20 <sup>m</sup> 54.48 <sup>st</sup> +01 <sup>m</sup> 03 <sup>m</sup> 10.78 <sup>st</sup>   2   6450   1.3050 <sup>b</sup> 2.3780 <sup>c</sup>											
220145240   22 <sup>h</sup> 14"06.83"   +01"07"29.30"   2   6364   1.2750"2.3340"											
220430837   22 <sup>h</sup> 19 <sup>m</sup> 58.43 <sup>st</sup>   +00 <sup>n</sup> 16 <sup>m</sup> 30.20 <sup>st</sup>   2   6193,   1.2130 <sup>h</sup> 2.2440 <sup>st</sup>   21.35   21.14   21.06   20.72   extended   220450690   22 <sup>h</sup> 17 <sup>m</sup> 24.92 <sup>st</sup>   -00 <sup>n</sup> 30 <sup>m</sup> 01.29 <sup>st</sup>   2   5956.   1.1290 <sup>h</sup> 2.1200 <sup>st</sup>           22.16   extended   220456500   22 <sup>h</sup> 17 <sup>m</sup> 24.92 <sup>st</sup>   -00 <sup>n</sup> 27 <sup>m</sup> 49.19 <sup>st</sup>   2   8524.   0.2990 <sup>st</sup> 2.0460 <sup>h</sup>           22.35   point-like   220450780   22 <sup>h</sup> 16 <sup>m</sup> 37.41 <sup>st</sup>   -00 <sup>n</sup> 30 <sup>m</sup> 27.37 <sup>st</sup>   2   7543.   0.1490 <sup>st</sup> 1.6960 <sup>h</sup>         21.13   extended   220450780   22 <sup>h</sup> 16 <sup>m</sup> 37.41 <sup>st</sup>   -00 <sup>m</sup> 30 <sup>m</sup> 27.37 <sup>st</sup>   2   7387.   0.1260 <sup>st</sup> 1.6960 <sup>h</sup>       21.20   point-like   220450780   22 <sup>h</sup> 16 <sup>m</sup> 37.41 <sup>st</sup>   -00 <sup>m</sup> 30 <sup>m</sup> 27.37 <sup>st</sup>   2   7387.   0.1260 <sup>st</sup> 1.6960 <sup>h</sup>       21.20   point-like   220450780   22 <sup>h</sup> 16 <sup>m</sup> 37.40 <sup>st</sup>   -00 <sup>m</sup> 30 <sup>m</sup> 27.37 <sup>st</sup>   2   7387.   0.1260 <sup>st</sup> 1.6970 <sup>h</sup>       21.20   point-like   220450780   22 <sup>h</sup> 16 <sup>m</sup> 37.40 <sup>st</sup>   -00 <sup>m</sup> 842.01 <sup>st</sup>   1   7352.   0.1200 <sup>st</sup> 1.6920 <sup>h</sup>       21.20   point-like   22045034   22 <sup>h</sup> 12 <sup>m</sup> 47.40 <sup>st</sup>   -00 <sup>m</sup> 842.01 <sup>st</sup>   1   7352.   0.1200 <sup>st</sup> 1.6020 <sup>h</sup>       21.89   point-like   22045034   22 <sup>h</sup> 12 <sup>m</sup> 41.42 <sup>st</sup>   +00 <sup>m</sup> 954.38 <sup>st</sup>   2   7280.   0.1090 <sup>st</sup> 1.6920 <sup>h</sup>       21.68   21.40   21.08   point-like   220417000   22 <sup>h</sup> 12 <sup>m</sup> 16.89 <sup>st</sup>   -00 <sup>m</sup> 16.13 <sup>st</sup>   2   7780.   0.0980 <sup>st</sup> 1.5750 <sup>h</sup>   22.15   22.21   21.64   21.47   point-like   220458678   22 <sup>h</sup> 14 <sup>m</sup> 11.61 <sup>st</sup>   +00 <sup>m</sup> 21 <sup>m</sup> 29.15 <sup>st</sup>   6893.   0.0500 <sup>st</sup> 1.4630 <sup>b</sup> 2.6110 <sup>st</sup>       21.28   extended   220458678   22 <sup>h</sup> 14 <sup>m</sup> 11.61 <sup>st</sup>   +00 <sup>m</sup> 21 <sup>m</sup> 29.15 <sup>st</sup>   1   6893.   0.0500 <sup>st</sup> 1.4630 <sup>b</sup> 2.6110 <sup>st</sup>       21.17   point-like   22053613   22 <sup>h</sup> 14 <sup>m</sup> 11.61 <sup>st</sup>   +00 <sup>m</sup> 21 <sup>m</sup> 29.15 <sup>st</sup>   1   6893.   0.0500 <sup>st</sup> 1.4630 <sup>b</sup> 2.6110 <sup>st</sup>       21.19   point-like   220536163   22 <sup>h</sup> 14 <sup>m</sup> 11.61 <sup>st</sup>   +00 <sup>m</sup> 21 <sup>m</sup> 29.15 <sup>st</sup>   1   6893.   0.0500 <sup>st</sup> 1.4630 <sup>b</sup> 2.610 <sup>st</sup>       21.19   point-like   220536163   22 <sup>h</sup> 14 <sup>m</sup> 14.99 <sup>st</sup>   +00 <sup>m</sup> 36.79 <sup>st</sup>   2   6682.   0.0180 <sup></sup>											
220056092   22\$\text{\$\text{\$12\$}\text{\$38\$}\$\$\text{\$1\$}\text{\$-00\$}\text{\$00\$}\text{\$2\$}\text{\$1\$}\text{\$1\$}\text{\$00\$}\text{\$2\$}\text{\$1\$}\text{\$2\$}\text{\$15\$}\text{\$2\$}\text{\$18\$}\text{\$2\$}\text{\$15\$}\text{\$3\$}\text{\$15\$}\text{\$15\$}\text{\$2\$}\text{\$15\$}\text{\$15\$}\text{\$2\$}\text{\$15\$}\text{\$15\$}\text{\$2\$}\text{\$15\$}\text{\$15\$}\text{\$2\$}\text{\$15\$}\text{\$15\$}\text{\$2\$}\text{\$15\$}\text{\$15\$}\text{\$15\$}\text{\$2\$}\text{\$2\$}\text{\$15\$}\text{\$15\$}\text{\$2\$}\text{\$2\$}\text{\$15\$}\text{\$35\$}\text{\$2\$}\text{\$15\$}\text{\$35\$}\text{\$2\$}\text{\$15\$}\text{\$15\$}\text{\$2\$}\text{\$2\$}\text{\$15\$}\text{\$35\$}\text{\$2\$}\text{\$15\$}\text{\$15\$}\text{\$2\$}\text{\$2\$}\text{\$2\$}\text{\$15\$}\text{\$15\$}\text{\$2\$}\text											
220514141   22*15"28.78"   -00°03"01.29"   2   5956.   1.1290° 2.1200°											
220456500   22½17"24.92½   -00°27"41.919   2   8524   0.2990° 2.0460°     22.55   point-like   220450780   22½18"05.78½   +00°09"12.66°   1   8056   0.2270° 1.8780°   21.73   21.72   21.14   21.12   point-like   220450780   22½15"30.67½   -00°02"57.02½   2   7387   0.1260° 1.6400°     21.20   point-like   220583713   22½15"34.70½   +00°18"42.01½   1   7352   0.1260° 1.6270°     21.20   point-like   220583713   22½15"42.00°   +00°18"42.01½   1   7352   0.1260° 1.6270°     22.00   point-like   220415034   22½12"01.42½   +00°09"11.33¾   2   7280   0.1090° 1.6020°     22.40   21.08   point-like   220417004   22½1"16.89½   +00°09"11.33¾   2   7181   0.0940° 1.5660°   22.87   22.40   21.88   21.40   point-like   220417000   22½1"16.89½   +00°09"16.58½   1   6956   0.0600° 1.4850° 2.6440°   22.87   22.40   21.88   21.40   point-like   220593613   22½17"46.44½   +00°21"29.15½   1   6893   0.0500° 1.4630° 2.6110°   22.550°     21.75   point-like   220548678   22½15"02.71½   +00°08"10.56%   1   6766   0.0310° 1.4170° 2.5440°       21.89   point-like   220440644   22½18"0.31½   +00°08"10.56°   1   6766   0.0310° 1.380° 2.5400°       21.98   point-like   220367657   22½19"5.93¾   -00°24"12.15½   2   6627   0.0180° 1.380° 2.4700°   2.089     20.44   extended   220340940   22½19"55.93¾   -00°24"12.15½   2   6627   0.0100° 1.360° 2.4700°   21.70   21.70   21.42   extended   22023272   22½19"55.93¾   -00°24"12.15½   2   6627   0.0100° 1.360° 2.4700°   21.70   21.70   21.70   21.42   extended   2202340940   22½19"55.93¾   -00°24"12.15½   2   6627   0.0100° 1.360° 2.4700°   21.87   21.50   21.50   21.84   point-like   220457985   22½17"48.67¾   +00°018"3.419½   2   6600   0.0060° 1.350° 2.450°       21.84   point-like   220457985   22½17"48.67¾   +00°018"3.419½   2   6601   0.0000° 1.350° 2.450°         21.20   point-like   220457985   22½17"3.50 %   -00°028"3.42½   2   6627   0.0000° 1.360° 2.450°         21.70   21.42   extend	220514141	$22^{h}15^{m}28.78^{s}$	$-00^{\circ}03^{m}01.29^{s}$	2	5956.	$1.1290^b \ 2.1200^c$				22.16	
$ \begin{array}{c ccccccccccccccccccccccccccccccccccc$	220456500	$22^h 17^m 24.92^s$	$-00^{\circ}27^{m}49.19^{s}$	2	8524.	$0.2990^a \ 2.0460^b$				22.35	point-like
$ \begin{array}{c ccccccccccccccccccccccccccccccccccc$	220551735	$22^{h}18^{m}05.78^{s}$	$+00^{o}09^{m}12.66^{s}$	1	8056.	$0.2270^a \ 1.8780^b$	21.73	21.72	21.14	21.12	point-like
220583713   22 <sup>h</sup> 15 <sup>m</sup> 34.70°   +00°18 <sup>m</sup> 42.01°   1   7352   0.1200° 1.6270 <sup>h</sup>         21.89   point-like   220153188   22 <sup>h</sup> 15 <sup>m</sup> 42.00°   +01°09°54.38°   2   7280   0.1090° 1.6020 <sup>h</sup>       2.2.00   point-like   220417000   22 <sup>h</sup> 21 <sup>m</sup> 16.89°   +00°10°01.43°   2   7181   0.0940° 1.5560 <sup>h</sup>   22.87   22.40   21.88   21.40   point-like   220442138   22 <sup>h</sup> 21 <sup>m</sup> 02.71°   +00°22°06.71°   2   7037   0.0720° 1.5150 <sup>h</sup>   22.15   22.11   21.64   21.47   point-like   220442138   22 <sup>h</sup> 12 <sup>m</sup> 46.44°   +00°31°26.58°   1   6893   0.0500° 1.4630° 2.5640°   24.33   23.25   22.14   21.71   point-like   220538613   22 <sup>h</sup> 12 <sup>m</sup> 16.89°   +00°53°39.78°   2   6787   0.0340° 1.4260° 2.5550°       21.89   extended   22048236   22 <sup>h</sup> 20°35.99°   +00°53°39.78°   2   6787   0.0340° 1.4260° 2.5550°       21.75   point-like   220450644   22 <sup>h</sup> 14 <sup>m</sup> 59.31°   -00°30°32.88°   2   6682   0.0180° 1.3880° 2.5000°     20.89     20.44   extended   220450644   22 <sup>h</sup> 14 <sup>m</sup> 59.31°   -00°30°32.88°   2   6662   0.0180° 1.3560°   2.4700°   2.089     20.44   extended   220349040   22 <sup>h</sup> 19°55.93°   -00°24 <sup>m</sup> 12.15°   2   6625   0.0090° 1.3660° 2.4700°   21.70   21.70   21.70   21.70   21.70   21.70   20.90   point-like   220528506   22 <sup>h</sup> 17 <sup>m</sup> 14.92°   +00°09°51.78°   2   6662   0.0000° 1.3560° 2.4700°   21.70   21.70   21.70   21.42   extended   220450790   22 <sup>h</sup> 19°55.03°   +00°09°51.78°   2   6656   0.0040° 1.3560° 2.4500°   21.87   21.70   21.63   21.41   point-like   220450790   22 <sup>h</sup> 19°55.03°   +00°09°51.78°   2   6656   0.0040° 1.3540° 2.4500°   21.87   21.70   21.63   21.41   point-like   220450790   22 <sup>h</sup> 19°55.03°   +00°09°51.78°   2   6566   0.0040° 1.3540° 2.4500°   21.70   21.70   21.70   21.23   point-like   220450790   22 <sup>h</sup> 19°55.03°   +00°09°51.78°   2   6566   0.0040° 1.3540° 2.4500°   21.70   21.70   21.70   21.23   point-like   220450790   22 <sup>h</sup> 19°55.03°   +00°09°51.78°   2   6566   0.0040° 1.3540° 2.4500°   21.70   21.70   21.84   point-like   2205257985   22 <sup>h</sup> 17 <sup>m</sup> 48.67°   +00°010°25.97°   2   6574	220450780		$-00^{\circ}30^{m}27.37^{s}$		7543.	$0.1490^a \ 1.6960^b$				21.31	extended
220153188   22\(^{\text{h}} 15^{\text{m}} 42.00\(^{\text{s}} \) + \(^{\text{o}} 10^{\text{m}} 63.8\(^{\text{s}} \) 2   7280. \(^{\text{0}} 1.090^{\text{e}} 1.6020^{\text{b}} \) \(  \) \(										21.20	point-like
220415034										21.89	point-like
220417000   22\(^{\text{b17}\)   18.8\(^{\text{c}} \)   +00\(^{\text{c}} \)   10\(^{\text{c}} \)   13\(^{\text{c}} \)   2   7181.   0.094\(^{\text{c}} \)   1.566\(^{\text{b}} \)   22.87   22.40   21.88   21.40   point-like   22042183   22\(^{\text{b17}\)   146.44\(^{\text{c}} \)   +00\(^{\text{c}} \)   27037.   0.072\(^{\text{c}} \)   1.515\(^{\text{b}} \)   22.15   22.11   21.64   21.47   point-like   22023481   22\(^{\text{b17}\)   46.44\(^{\text{c}} \)   +00\(^{\text{c}} \)   21\(^{\text{c}} \)   1   6893.   0.050\(^{\text{c}} \)   1.463\(^{\text{c}} \)   2.611\(^{\text{c}} \)   1.622\(^{\text{c}} \)   22.14\(^{\text{c}} \)   1.632\(^{\text{c}} \)   1.632\(^{											
220442138											
$\begin{array}{cccccccccccccccccccccccccccccccccccc$											
220593613											
$\begin{array}{cccccccccccccccccccccccccccccccccccc$											
$\begin{array}{cccccccccccccccccccccccccccccccccccc$											
$\begin{array}{cccccccccccccccccccccccccccccccccccc$											
$\begin{array}{cccccccccccccccccccccccccccccccccccc$											
$\begin{array}{cccccccccccccccccccccccccccccccccccc$											•
$\begin{array}{cccccccccccccccccccccccccccccccccccc$								20.07			
$\begin{array}{cccccccccccccccccccccccccccccccccccc$							21.70	21.70	21.70		
$\begin{array}{cccccccccccccccccccccccccccccccccccc$											
$\begin{array}{cccccccccccccccccccccccccccccccccccc$		$22^{h}21^{m}00.87^{s}$									point-like
$\begin{array}{cccccccccccccccccccccccccccccccccccc$	220450790					$0.0020^a \ 1.3490^b \ 2.4440^c$					
$\begin{array}{cccccccccccccccccccccccccccccccccccc$			$+00^{o}10^{m}25.42^{s}$			$0.0020^a \ 1.3490^b \ 2.4430^c$					
$\begin{array}{cccccccccccccccccccccccccccccccccccc$			$+00^{o}01^{m}25.97^{s}$	2	6546.		21.97	22.02	21.50	21.82	
$\begin{array}{cccccccccccccccccccccccccccccccccccc$			$+00^{\circ}57^{m}40.38^{s}$		6467.					21.98	point-like
$\begin{array}{cccccccccccccccccccccccccccccccccccc$							23.40	22.55	21.99		
$\begin{array}{cccccccccccccccccccccccccccccccccccc$											•
$ \begin{array}{cccccccccccccccccccccccccccccccccccc$											
$ \begin{array}{cccccccccccccccccccccccccccccccccccc$											
$220608923  22^{h}18^{m}33.29^{s}  +00^{o}18^{m}35.17^{s} \qquad 2 \qquad 6007.  1.1470^{b}2.1470^{c} \qquad \qquad 22.01  21.58  21.14  21.58  \text{point-like}$											
2203/1/10 22 10 13.40 -00/10 19.03 2 3904. 1.1390 2.1390 21.93 21.0/ point-like											
	2203/1/18	44 10 13.46"	-00 10 19.03		J704.	1.1370 4.1330	• • • •	41.93		41.07	ропп-шке

<sup>(1)</sup> Object identification number of the VVDS database;
(2),(3) Right ascension and declination J2000.0;
(4) VVDS observation epoch;
(5),(6) Observed wavelength of the broad-emission line and possible redshifts. Superscript indicate the identifications for the emission line: *a,b,c,d* respectively correspond to Ha., Mg II, C III], and C IV;
(7),(8),(9),(10) *B,V,R,I* magnitudes in the AB system (see Table B.1);
(11) Morphological classification in the *I*-band (see Table B.1).