Fuel treatment planning: fragmenting high fuel load areas while maintaining availability and connectivity of faunal habitat

Ramya Rachmawati<sup>a,b</sup>, Melih Ozlen<sup>a</sup>, John Hearne <sup>a,\*</sup>, Karin Reinke<sup>a</sup>

<sup>a</sup>School of Science, RMIT University, Melbourne, Australia <sup>b</sup>Mathematics Department Faculty of Mathematics and Natural Sciences, University of Bengkulu, Bengkulu, Indonesia

### Abstract

Reducing the fuel load in fire-prone landscapes is aimed at mitigating the risk of catastrophic wildfires but there are ecological consequences. Maintaining habitat for fauna of both sufficient extent and connectivity while fragmenting areas of high fuel loads presents land managers with seemingly contrasting objectives. Faced with this dichotomy, we propose a Mixed Integer Programming (MIP) model that can optimally schedule fuel treatments to reduce fuel hazards by fragmenting high fuel load regions while considering critical ecological requirements over time and space. The model takes into account both the frequency of fire that vegetation can tolerate and the frequency of fire necessary for fire-dependent species. Our approach also ensures that suitable alternate habitat is available and accessible to fauna affected by a treated area. More importantly, to conserve fauna the model sets a minimum acceptable target for the connectivity of habitat at any time. These factors are all included in the formulation of a model that yields a multi-period spatially-explicit schedule for treatment planning. Our approach is then demonstrated in a series of computational experiments with hypothetical landscapes, a single vegetation type and a group of faunal species with the same habitat requirements. Our experiments show that it is possible to reduce the risk of wildfires while ensuring sufficient connectivity of habitat over both space and time. Furthermore, it is demonstrated that the habitat connectivity constraint is more effective than neighbourhood habitat constraints. This is critical for the conservation of fauna and of special concern for vulnerable or endangered species.

Keywords: Environmental modelling, Wildfire, Landscape management, Habitat conservation, Optimisation

<sup>\*</sup>Corresponding author

Email addresses: ramya\_unib@yahoo.co.id (Ramya Rachmawati), melih.ozlen@rmit.edu.au (Melih Ozlen ), john.hearne@rmit.edu.au (John Hearne ), karin.reinke@rmit.edu.au (Karin Reinke)

### 1. Introduction

Fire plays an important role in maintaining ecological integrity in many natural ecosystems (Keane and Karau, 2010) but wildfires also pose a risk to human life and economic assets (King et al., 2008). Climate change is expected to aggravate these risks (Kates et al., 2012) but they can be reduced through fuel management (Agee and Skinner, 2005; Martell, 2015; Ascoli et al., 2012). This is the process of altering the structure and amount of fuel accumulation in a landscape. It is achieved through the application of treatments, such as prescribed burning or mechanical clearing. To reduce the risk of large wildfires, fire management agencies in Australia (McCaw, 2013; Boer et al., 2009) and the USA (Ager et al., 2010; Collins et al., 2010) have initiated extensive fuel management programs in fire-prone areas. Fuel load or biomass accumulation is a continuous ecosystem process. Each year parts of the landscape are treated to reduce the overall fuel load for subsequent fire seasons. Treatment frequency is partially dictated by the vegetation community. Reducing the fuel load in the landscape in this way helps to prevent or minimise the spread and intensity of wildfire.

Similarities exist between the fuel treatment problem described here and the planning problem for forest harvesting. Both of these problems consider vegetation dynamics and can be seen as a 'timing problem', meaning that the risk and values change over time as the vegetation grows. In the fuel treatment problem, an area is treated to reduce fuel load; in the forest harvesting problem, an area is harvested using mechanical clearing for timber production. Both activities have consequences for the habitat. Previous studies in the forest harvesting problem have taken into account some ecological requirements. For example, Bettinger et al. (1997) used a Tabu search algorithm to schedule timber harvest subject to spatial wildlife goals. Specifically, they maintained sufficient habitat of a certain maturity within a specified distance of a hiding or themal place. Ohman and Wikström (2008) proposed an exact method for long-term forest planning to maintain the biodiversity of the forest. They believe that biodiversity in the forest ecosystem can be maintained by minimising the total perimeter of old forest patches so that the fragmentation of old forest is reduced. Hence, compactness of the habitat for species can be achieved. The model was run in a five-yearly planning horizon across a landscape that comprised 924 stands. However, their model did not consider habitat connectivity across time. Addressing this shortcoming, Könnyű et al. (2014) proposed a model that ensures mature forest patches are temporarily connected between time-steps while scheduling forest harvesting. The model achieves this without substantial reduction in timber revenues. However, this model does not take into account the overall habitat connectivity of each period, nor does it track the habitat connectivity across the entire planning horizon, both of which are important for the persistence of species.

Various methods have been proposed for incorporating the effect of wildfires into harvest planning models. A comprehensive review is provided by Bettinger (2010). More recently Troncoso et al. (2016) showed that including wildfire risks into a harvesting planning model with adjacency constraints can yield improved outcomes. The spatial arrangement of fuel treatment planning plays a substantial role in providing better protection in the landscape (Rytwinski and Crowe, 2010). Fuel arrangement can modify fire behaviour and when fragmented, can lessen the chance of large wildfires (Kim et al., 2009). Considering the 'value at risk' Chung et al. (2013) used simulated annealing to determine a long-term schedule for the location and timing of prescribed burns on a landscape. An important factor that affects wildfire extent is the connectivity of 'old' untreated patches (Boer et al., 2009). Wei and Long (2014) proposed a single-period model to break the connectivity of high fuel load patches by considering the duration and speed of a future fire. Taking into account the vegetation dynamics over time is fundamental to accurate fuel treatment planning (Krivtsov et al., 2009). A multi-period model for fuel treatment planning that included the dynamics of a single vegetation type was formulated by Minas et al. (2014). The objective in this model was to break the connectivity of 'old' patches in the landscape over the entire solution period of a few decades.

The efficacy of the applications of fuel treatment remains debated among experts according to different perspectives (Penman et al., 2011). Fuel treatments reduce the overall fuel load in landscapes but at the same time may result in significant habitat modification for fauna living within the treated area. If the right mix of habitat availability in the landscape is not maintained, populations may be adversely affected, leading to local extinctions where minimum viable population thresholds are no longer met. For example, the Mallee emu-wren, a native bird of Australia, depends on 15-year-old mallee-Triodia vegetation for survival (Brown et al., 2009). This vegetation recovers very slowly after fuel treatments, and the Mallee emu-wren is unable to survive in vegetation aged less than 15 years. Another Australian example is the Southern Brown Bandicoot. They require 5-15 year old heathland (Southwell et al., 2008). Similarly, in California, frequent fires can destroy the mature coastal sage scrub habitat required for the coastal cactus wren and the California gnatcatcher on which these species rely (Conlisk et al., 2015). If we want to conserve these species, it is important to maintain the availability and connectivity of their habitats. In fact, more generally, habitat connectivity is vital to support the ecology and genetics of local populations (Rayfield et al., 2016). The question then arises: Can fuel treatments be scheduled to break the connectivity of high fuel load areas while maintaining

the availability and connectivity of habitats?

Here we significantly extend current models by tracking and maintaining defined levels of habitat connectivity over time, in addition to reducing and fragmenting high fuel loads across the landscape. The model we present is the first multi-period fuel treatment model that takes into account habitat connectivity and solved using exact optimisation. The proposed model is designed for fire-dependent landscapes so additional ecological constraints are imposed based on the concept of Tolerable Fire Intervals (TFI's) (Cheal, 2010). It is harmful for vegetation in an area to be subjected to another fire before a certain time (the minimum TFI) has elapsed since the last fire in that area. It is also desirable that a burn does take place before a certain time (the maximum TFI) has elapsed since the last fire. Thus fuel treatment in each area is constrained to occur in a time-window between the minimum and maximum TFI since the last burn in that area. The TFI's are vegetation-dependent.

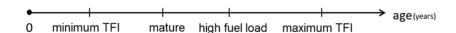
A Mixed Integer Programming (MIP) model is presented here for fuel treatment planning. Subject to the time-windows imposed by the TFI's, the objective is to fragment high fuel load areas as much as possible while maintaining habitat connectivity in the landscape. The model is illustrated with a single vegetation type and a single animal species. We assume that the animals can relocate to a neighbouring area that has similar habitat characteristics. The model is demonstrated on a series of hypothetical landscapes.

# 2. Model formulation

In this formulation, cells represent the candidate locations for fuel treatment in a landscape. The 'fuel age' (years) in each cell is defined as the time elapsed since the last treatment of that cell. The cell's fuel age is reset to zero if the cell is treated or incremented by one if untreated in any year. Each cell has its minimum and maximum tolerable fire intervals (TFIs) which depend on the vegetation type in that cell. Within the time-window defined by the minimum and maximum TFI, there is a time at which the vegetation is regarded as high risk from then on until the cell is treated. This time will be referred to as the 'high fuel load' threshold. Without being specific, for this formulation we shall consider a vertebrate that requires habitat offering 'mature' vegetation. The vegetation age (time since last burnt) at which vegetation is considered 'mature' will be referred to as the 'mature' threshold. In our example the mature threshold is less than the high fuel load threshold but the formulation is more general. The relationship between these thresholds is represented in Figure 1.

Reducing the connectedness of high fuel load cells through fuel treatment should reduce the risk of fire spreading over a large area. Fuel treatment, however, modifies habitat. For each cell treated

Figure 1: The relationship between the minimum TFI, mature, high fuel load, and the maximum TFI threshold values



in a given year, suitable neighbouring habitat should be available in the following year. Moreover, for metapopulation persistence, to the extent possible we require the neighbouring habitat to be connected to other cells of mature habitat.

The following mixed integer programming model is formulated to determine a multi-period optimal schedule for treatment of cells. The objective is to break the connectivity of high fuel load cells in the landscape each year while providing continuity of habitat for the species of concern.

# Sets:

 ${\cal C}$  is the set of all cells in the landscape

 $\Phi_i$  is the set of cells connected to cell i

T is the planning horizon

# **Indices:**

$$i = \text{cell}$$

$$t = \text{year}, t = 0, 1, 2, \dots T$$

#### Parameters:

 $a_i = \text{initial fuel age of cell } i$ 

R =the total area of cells in the landscape

 $\rho$  = treatment level (percentage), i.e. the maximum fraction of R that can selected for treatment in any one year

 $c_i = \text{area of cell } i$ 

 $d_i = \text{high fuel load threshold for cell } i$ 

 $m_i = \text{mature threshold for cell } i$ 

 $G_t =$ desired target of mature cell connectivity in year t

 $MaxTFI_i = maximum tolerable fire interval (TFI) of cell i$ 

 $MinTFI_i = minimum TFI of cell i$ 

M is a "big M" parameter (must be greater than the maximum fuel age)

### Decision variables:

 $A_{i,t}$  = fuel age of cell i in year t

$$x_{i,t} = \begin{cases} 1 & \text{if cell } i \text{ is treated in year } t \\ 0 & \text{otherwise} \end{cases}$$

$$x_{i,t} = \begin{cases} 0 & \text{otherwise} \end{cases}$$

$$Mature_{i,t} = \begin{cases} 1 & \text{if cell } i \text{ is classified as 'mature ' in year } t \\ 0 & \text{otherwise} \end{cases}$$

$$HabitatConn_{i,j,t} = \begin{cases} 1 & \text{if connected cells } i \text{ and } j \text{ are both 'mature' cells in year } t \\ 0 & \text{otherwise} \end{cases}$$

$$High_{i,t} = \begin{cases} 1 & \text{if cell } i \text{ is classified as high fuel load cell in year } t \\ 0 & \text{otherwise} \end{cases}$$

$$HighConn_{i,j,t} = \begin{cases} 1 & \text{if connected cells } i \text{ and } j \text{ are both high fuel load cells in year } t \\ 0 & \text{otherwise} \end{cases}$$

$$Old_{i,t} = \begin{cases} 1 & \text{if the fuel age in cell } i \text{ is classified as over the maximum TFI in year } t \\ 0 & \text{otherwise} \end{cases}$$

### The model

The objective is to minimise z, the connectivity of high fuel load cells

$$\min z = \sum_{t=1}^{T} \sum_{i \in C} \sum_{j \in \Phi_{i}, i < j} HighConn_{i,j,t}$$

$$\tag{1}$$

subject to

$$\sum_{i \in C} c_i x_{i,t} \le \rho R, \ t = 1 \dots T \tag{2}$$

$$A_{i,0} = a_i, \ \forall i \in C \tag{3}$$

$$A_{i,t} \ge A_{i,t-1} + 1 - Mx_{i,t}, \ t = 1 \dots T, \forall i \in C$$
 (4)

$$A_{i,t} \le M(1 - x_{i,t}), \ t = 1 \dots T, \forall i \in C$$

$$\tag{5}$$

$$A_{i,t} \le A_{i,t-1} + 1, \ t = 1 \dots T, \forall i \in C$$
 (6)

$$A_{i,t} - d_i \le M \operatorname{High}_{i,t} - 1, \ t = 1 \dots T, \forall i \in C$$

$$(7)$$

$$A_{i,t} \ge d_i \operatorname{High}_{i,t}, \ t = 1 \dots T, \forall i \in C$$
 (8)

$$High_{i,t} + High_{j,t} - HighConn_{i,j,t} \le 1, \ t = 1 \dots T, \forall j \in \Phi_i, i < j, \forall i \in C$$

$$\tag{9}$$

$$A_{i,t} - m_i \le M \ Mature_{i,t} - 1, \ t = 1 \dots T, \forall i \in C$$
 (10)

$$A_{i,t} \ge m_i \ Mature_{i,t}, \ t = 1 \dots T, \forall i \in C$$
 (11)

$$\sum_{i \in \Phi_i} Mature_{j,t} \ge x_{i,t}, \ t = 1 \dots T, \forall i \in C$$
(12)

$$Mature_{i,t} + Mature_{j,t} - HabitatConn_{i,j,t} \le 1, \ t = 1 \dots T, \forall j \in \Phi_i, i < j, \forall i \in C$$
 (13)

$$Mature_{i,t} + Mature_{j,t} \ge 2HabitatConn_{i,j,t}, \ t = 1 \dots T, \forall j \in \Phi_i, i < j, \forall i \in C$$
 (14)

$$\sum_{i \in C} \sum_{j \in \Phi_i, i < j} HabitatConn_{i,j,t} \ge G_t, \ t = 1 \dots T$$
(15)

$$A_{i,t} - MaxTFI_i \le M Old_{i,t} - 1, \ t = 0 \dots T - 1, \forall i \in C$$

$$(16)$$

$$A_{i,t} \ge MaxTFI_i Old_{i,t}, \ t = 0 \dots T - 1, \forall i \in C$$

$$\tag{17}$$

$$Old_{i,t-1} + \frac{1}{|\Phi_i|} \sum_{j \in \Phi_i} Mature_{j,t} \le 1 + x_{i,t}, \ t = 1 \dots T, \forall i \in C$$

$$(18)$$

$$A_{i,t-1} \ge MinTFI_i \ x_{i,t}, \ t = 1 \dots T, \forall i \in C$$

$$\tag{19}$$

$$x_{i,t}, High_{i,t}, HighConn_{i,j,t}, Mature_{i,t}, Old_{i,t} \in \{0,1\}$$
 (20)

The objective function (1) minimises the connectivity of high fuel load cells in a landscape across the planning horizon. Constraint (2) specifies that the total area selected for fuel treatment each year should not exceed a fixed proportion of the totalarea of the landscape. Constraint (3) sets the initial fuel age in a cell. Constraints (4) to (6) track the fuel age of each cell. Constraints (4) and (6) increment fuel age by exactly one year if the cell is not treated. Constraint (5) forces the fuel age to be reset to zero if the cell is treated. Note that the  $A_{i,t}$  are continuous variables although only integer values are assigned to them.

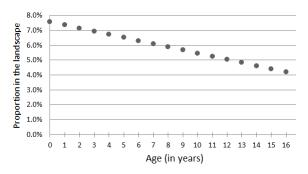
Constraints (7) and (8) use binary variable  $High_{i,t}$  to classify a cell as a high fuel load cell if and only if the fuel age exceeds a threshold value. In Constraint (9),  $HighConn_{i,j,t}$  takes the value one if connected cells i and j are both classified as high fuel load cells in year t.

Constraints (10) to (11) classify a cell to be a 'mature' cell, if and only if the fuel age is over the mature age threshold. Constraint (12) states that we cannot treat a cell in this period unless there is at least one neighbouring mature cell in the following year.

In this model, we also ensure that sufficient habitat (mature-cell) connectivity in the landscape as a whole is available each year. Constraints (13) and (14) ensure that  $HabitatConn_{i,j,t}$  takes the value one if and only if connected cells i and j are both classified as mature cells in year t. Constraint (15) ensures that the number of habitat connections each year is greater than the desired target,  $G_t$ .

Constraints (16) to (17) classify a cell as 'Old' if and only if the fuel age is over the maximum TFI. Constraint (18) ensures that a cell must be treated if the cell's fuel age is over maximum TFI, and there is at least one neighbouring mature cell in the following period. This constraint avoids a deadlock that may occur when the cell's fuel age is over the maximum TFI and there are no neighbouring mature cells for the next period. In this study, we break the deadlock in favour of mature cell availability. Constraint (19) ensures that the cell with fuel age less than the minimum TFI cannot be treated. Constraint (20) ensures that the decision variables take binary values.

Figure 2: Initial proportion of cells in the landscape of each fuel age group for the computational experiments



#### 3. Model illustration

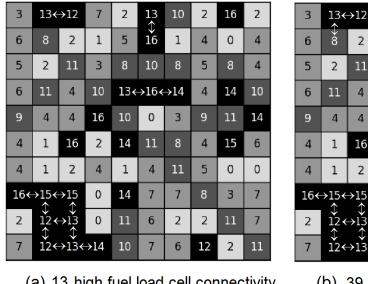
In this section, we demonstrate the model formulated in Section 2 using hypothetical random landscapes comprising 100 grid cells, generated using the NLMpy package (Etherington et al., 2015). (Note that the model does not require a regular grid. Cells can be any shape and all that is needed is that the neighbours of each cell are specified.) For this illustration we assume that there is a single fuel type in the landscape, with the thresholds of mature (suitable habitat) and high fuel load ages set as 8 and 12 years old, respectively. The minimum and the maximum TFIs are chosen as 2 and 16 years. The initial fuel ages in the landscape are between 0 and 16 years, this means that not all the cells are categorised as high fuel load. Figure 2 represents the assumed distribution of the initial cell fuel age. For this illustration a cell is assumed to be connected to its immediate neighbouring cells that have shared boundaries (Figure 3). Suppose that there are at most ten cells to be treated each year (ten percent of the total area in the landscape), and the length of planning horizon is 13 years.

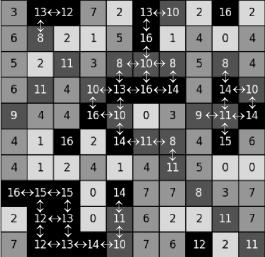
Figure 3: The definition of connected cells. Cell 5 is considered connected to cells 6 (right) , 4 (left), 2 (up) and 8 (down)

1	2	3
4	5	6
7	8	9

As shown in Figure 4, initially the landscape has 13 high fuel load cell connections that we want to reduce with time. It also has 39 habitat connections that we want to maintain over the planning horizon. In this model illustration, we compare four different settings (Table 1).

Figure 4: Illustration of initial high fuel load cell and habitat connectivity in the landscape, the arrow  $(\leftrightarrow)$  represents





(a) 13 high fuel load cell connectivity

(b) 39 habitat connectivity

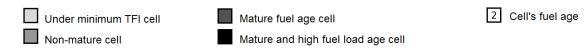


Table 1: Four settings for the model illustration and the computational experiments

		Neighbouring habitat
	Limit on overall habitat connectivity	cell requirement for
		treatment
Setting 1	$G_t$ is set to the initial number of habitat connectivity of the landscape	yes
Setting 2	$G_t$ is set to the initial number of habitat connectivity of the landscape	no
Setting 3	$G_t$ is set to zero	yes
Setting 4	$G_t$ is set to zero	no

In the first and second settings, we maintain the initial habitat connectivity, at a minimum level of 39 connections. In the first setting we enforce the requirement that a cell can only be treated if there is a neighbouring cell forming a suitable habitat, but in the second setting that requirement is relaxed. In the third setting, only the neighbouring habitat cell requirement is enforced without maintaining the overall habitat connectivity. Setting 4 represents the base case with the only aim of fragmenting high fuel load cells without habitat considerations.

### 4. Illustration Results

A sequence of landscape mosaics for the solution to setting 1 is given in Figure 5. At t = 0 note that the fuel age of cell (1,9) has reached its maximum TFI. It is not selected for treatment as there is no neighbouring cell with suitable habitat i.e. no neighbouring mature cell (age  $\geq 8$ ). Recall that, for this illustration, only cells that share a common boundary are regarded as neighbours. Thus even at t = 5 this cell is not considered for treatment. At this stage, however, the two row neighbours both have a fuel age of 7 and so at t = 6 will provide suitable 'mature' habitat and the cell is in fact treated at this time (not shown but can be deduced from the fuel age shown at t = 11).

It is also worth noting the four cells in the bottom right hand corner. Initially two of these cells are occupied. At t = 5 the animals have moved to suitable neighbouring habitat and the cells remain unoccupied until t = 13 when recolonisation has begun. It appears that the model is achieving the conservation goals. It is easy to see that the fragementation of high fuel cells has also been achieved. None of the high fuel load cells (in red) have a high fuel load neighbour.

A comparison of the results for all four settings is shown in Figure 6. The high fuel load cells in the landscape are fully fragmented more quickly for settings 3 and 4 than settings 1 and 2. This is to be expected as the habitat constraints are relaxed for settings 3 and 4 and habitat connectivity drops rapidly as a consequence. Nevertheless, from t=4 on settings 1 and 2 do achieve similar fuel fragmentation while maintaining habitat connectivity throughout. In this case, however, Figure 7 shows that the landscapes comprise a greater number of high fuel load cells. On the other hand settings 3 and 4 not only perform poorly with regard to habitat connectivity but habitat availability (mature cells) also declines as seen in Figure 7.

The location of animals in mature cells in the landscape can be tracked over the planning horizon for the four settings. It is assumed that initially all mature cells (includes high fuel load cells) are populated by a particular vertebrate of interest. In any given year the vertebrate can only move to a neighbouring cell with suitable habitat. If a cell that is treated has no suitable neighbouring cell then any animals in that cell will die. An unoccupied mature cell can be (re)colonised from an occupied neighbour. An analysis for the four settings can be undertaken using Figure 5 for setting 1 and similar graphs (not shown) for the other three settings. The results are shown in Figure 8. The value of the connectivity constraints is now even more apparent. By the end of the planning horizon only 17% of the landscape is occupied in setting 4 as opposed to 41% for setting 1. Furthermore, setting 2 which includes the connectivity constraint but not the neighbourhood constraint ends up with 39% of the

Figure 5: Fuel treatment schedule with ten percent treatment level and thirteen-year planning horizon for the first setting,  $G_t$ = initial




Figure 6: Habitat connectivity and high fuel load connectivity for the illustrative example

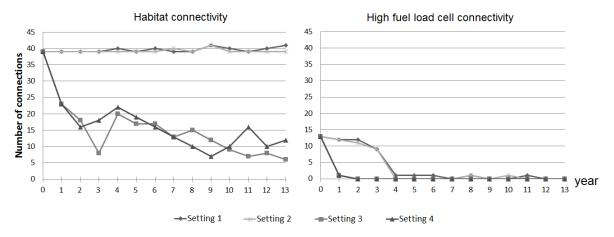


Figure 7: The percentages of high fuel load cells and mature cells in the landscape for the model illustration

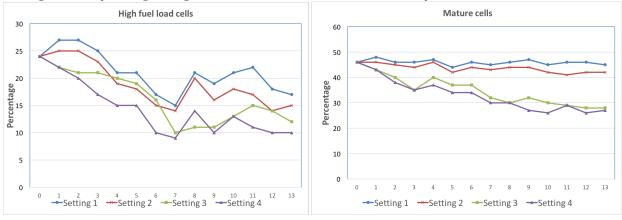
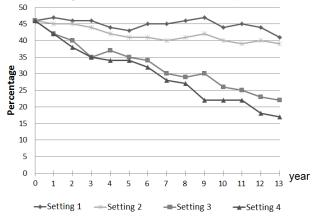


Figure 8: The percentage of mature cells in the landscaape with animals present.



landscape occupied compared with only 22% for setting 3. Recall that setting 3 imposes neighbourhood but not connectivity constraints.

### 5. Computational experiments

The illustration in the previous section was for a particular configuration of initial fuel age of cells in a 10x10 landscape. Were the previous findings simply a consequence of the initial configuration? In this section we explore landscapes with randomly generated initial configurations but with the same proportions of initial fuel age cells as given in Figure 2.

We consider landscape sizes of 10x10 and 15x15 cells. In each case 30 landscapes were generated using the NLMpy package. The model was solved for each of the four settings given in Table 1. A ten percent treatment level was applied with a planning horizon of 10 years. For the first two settings, we evaluated the initial number of connected mature cells for each landscape. This value of habitat connectivity,  $G_t$ , was then maintained over the planning horizon by constraint (15). We found, however, that for some landscapes it is impossible to maintain the initial extent of habitat over the planning horizon. To deal with this infeasibility, we ran the model by assigning a lower value of  $G_t$  for the first years of a planning horizon, and setting the higher value (the initial level of habitat connectivity) of  $G_t$  for the remainder of the planning horizon only once it was feasible.

The computational experiments were conducted using ILOG CPLEX 12.6.2 with the Python 2.7.2 programming language using PuLP modeller. The experiments were ran on Trifid, a computer cluster of V3 Alliance. A single node with 16 cores of Intel Xeon E5-2670 and 64 GB of RAM was used.

# 6. Results of computational experiments

Overall this more comprehensive analysis does not reveal any surprising differences from that observed in the model illustration. Figure 9 shows that, on average, settings 1 and 2 do reduce the high fuel load connectivity but more slowly than in the case of the model illustration. On the other hand settings 3 and 4 achieve a rapid reduction in high fuel load connectivity but to the detriment of habitat connectivity. Figure 10 shows, not unexpectedly, that settings 1, 2 and 3 all leave a greater proportion of high fuel load cells in the landscape compared with setting 4. Given that the difference between setting 2 and setting 3 is that the former is concerned only with habitat connectivity and

Figure 9: High fuel load connectivity and habitat connectivity with 95% confidence intervals for the computational experiments

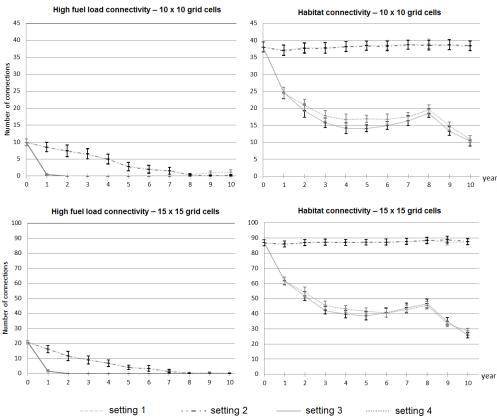


Figure 10: Proportions of high fuel load cells and mature cells in the landscape with 95% confidence intervals for the computational experiments

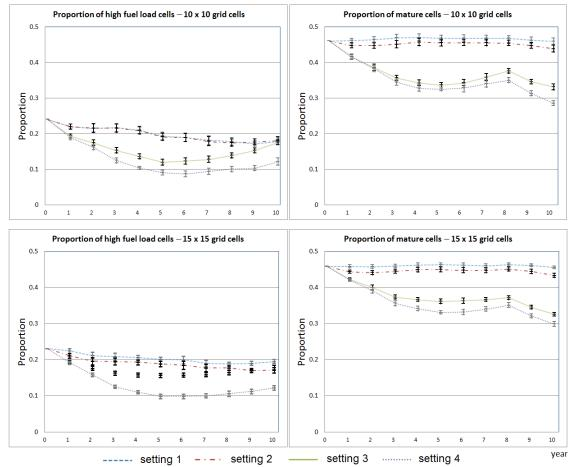
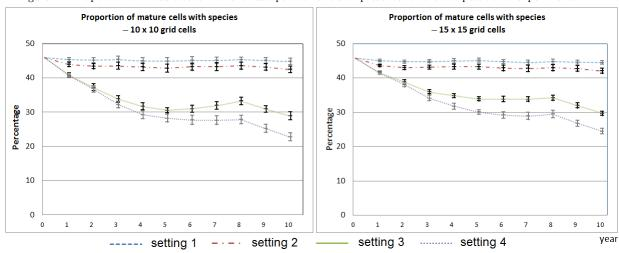


Figure 11: Proportion of mature cells in the landscape with a faunal presence for the computational experiments



the latter with only with suitable neighbouring sites Figure 11 reveals a remarkable difference between their performance in maintaining sites with a faunal presence.

#### 7. Discussion

The model results show that it is possible to achieve reductions in the number and connectivity of high fuel load cells in the landscape while simultaneously ensuring habitat indices are maintained at their initial levels. While the reduction in the number of high fuel load cells is not as good when habitat connectivity constraints are imposed, even in this case there is still a significant reduction in the overall *connectivity* of high fuel load cells. The work of Wei and Long (2014) indicates that this fragmentation of high fuel load areas is likely to reduce the risk of large wildfires.

Two methods were considered to meet conservation goals. One method was to maintain habitat connectivity and the other was to ensure that no cell was treated unless there was suitable habitat in its neighbourhood. This latter method is closely related to considering suitable habitat or forage in the neighbourhood of hiding places for a vertebrate (see for example Bettinger et al. (1997). The results clearly suggest, however, that the habitat connectivity contraints we used for setting 1 and 2 produced a significantly better outcome in terms of the fraction of the landscape occupied by our representative faunal species.

In our model we defined the neighbourhood set to be the same for both high fuel load as well as habitat. In practice, the set of habitat cells and the set of high fuel load cells forming the neighbourhood of a given cell will differ. In the case of a high fuel load cell the neighbouring cells could be weighted to take fire spread dynamics into account. In the case of habitat, neighbouring cells would need to be defined in terms of the particular requirements and mobility of denizens living in a cell selected for treatment. In both cases of high fuel load and habitat, 'neighbourhoods' might comprise more than just adjacent cells. Mathematically, this is easy to accommodate. The sets  $\Phi_i$  used in constraints (13), (14) and (18) would simply be replaced by another set  $\Psi_i$ , say, specifying the sites that form the neighbourhood of site i.

The model presented in this paper comprises hypothetical landscapes with a single vegetation type and a single faunal species. The model was developed particularly for a fire-dependent vegetation type in a fire-prone landscape. An extension of the model to multiple vegetation types without the habitat connectivity has already been demonstrated on a real landscape (Rachmawati et al., 2016). In

principle, extensions to include multiple groups of faunal species can be achieved with the inclusion of additional constraints of the type (13), (14) and (18). In practice habitat connectivity would need to be limited to a few groups of species. The needs of keystone species and vulnerable or endangered species would require particular attention. To some extent the problem is a dynamic version of the Reserve Design Problem (Wang and Önal, 2016; Jafari and Hearne, 2013). In this case the landscape from which areas for the reserve are to be selected change each year. Moreover decisions made in one period affect the subsequent landscape and hence the actions to be taken in future periods.

#### 8. Conclusion

In this paper, we proposed and tested a mixed integer programming model that aimed to simultaneously fragment areas of high fuel load while maintaining the initial level of habitat connectivity. The model was tested on a hypothetical landscape with a single vegetation type and a single faunal species with the same habitat needs. Some reduction in high fuel load areas could still be achieved after imposing a habitat connectivity constraint. Perhaps more importantly it was possible to achieve significant overall reductions in high fuel load connectivity while maintaining habitat connectivity. The model, designed for fire-dependent landscapes achieves these outcomes whilst also ensuring that the vegetation is subject to fire of a necessary and sufficient frequency within tolerable limits.

The approach was based on a theoretical perspective and has not yet been applied to real landscapes. Nevertheless, a model based on a similar concept with mulitple vegetation types but without the habitat connectivity considerations has been successfully applied to a real landscape and closely related problems in harvest planning have successfully applied heuristics such as simulated annealing and Tabu search.

The development of optimised solutions for conflicting objectives has the potential to improve planning and operational decision making of prescribed burning strategies. It is hoped that our approach can assist fire and land management agencies in making their decisions about the timing and locations of future fuel treatments while considering critical ecological requirements. For this purpose we plan to extend the model to include multiple types of habitat and species in the landscape.

Spatial optimisation models addressing 'connectivity' have been developed before for various purposes. Such models are useful, for example, when parcels of land need to be acquired for a particular purpose such as an airport or golf course. In the problem addressed here not only is 'connectivity' in the landscape required for one attribute but also required in the same landscape is disconnectedness or fragmentation for another attribute. This new class of problem could prove useful for other purposes such as designing a connected reserve for an endangered species while fragmenting the habitat needs for an invasive species.

# Acknowledgment

The first author is supported by the The Directorate General of Resources for Science, Technology and Higher Education, the Ministry of Research, Technology and Higher Education of Indonesia (1587/E4.4/K/2012). The second author is supported by the Australian Research Council under the Discovery Projects funding scheme (project DP140104246).

### References

# References

- Agee, J., Skinner, C., 2005. Basic principles of forest fuel reduction treatments. Forest Ecology and Management 211 (1-2), 83–96.
- Ager, A., Vaillant, N., Finney, M., 2010. A comparison of landscape fuel treatment strategies to mitigate wildland fire risk in the urban interface and preserve old forest structure. Forest Ecology and Management 259 (8), 1556–1570.
- Ascoli, D., Catalanotti, A., Valese, E., Cabiddu, S., Delogu, G., Driussi, M., Esposito, A., Leone, V., Lovreglio, R., Marchi, E., Mazzoleni, S., Rutigliano, F., Strumia, S., Bovio, G., 2012. Prescribed burning experiences in italy: an integrated approach to prevent forest fires. Forest@ Journal of Silviculture and Forest Ecology 9 (1), 20–38.
- Bettinger, P., 2010. An overview of methods for incorporating wildfires into forest planning models.

  Mathematical and Computational Forestry and Natural-Resource Sciences 2 (1), 43–52.
- Bettinger, P., Sessions, J., Boston, K., 1997. Using tabu search to schedule timber harvests subject to spatial wildlife goals for big game. Ecological Modelling 94 (2-3), 111–123.

- Boer, M., Sadler, R., Wittkuhn, R., McCaw, L., Grierson, P., 2009. Long-term impacts of prescribed burning on regional extent and incidence of wildfires-evidence from 50 years of active fire management in SW Australian forests. Forest Ecology and Management 259 (1), 132–142.
- Brown, S., Clarke, M., Clarke, R., 2009. Fire is a key element in the landscape-scale habitat requirements and global population status of a threatened bird: The Mallee Emu-wren (*Stipiturus mallee*). Biological Conservation 142 (2), 432–445.
- Cheal, D., 2010. Growth stages and tolerable fire intervals for Victoria's native vegetation data sets.

  In: Fire and adaptive management report no. 84. Department of Sustainability and Environment,
  East Melbourne, Victoria, Australia, pp. 1–257.
- Chung, W., Jones, G., Krueger, K., Bramel, J., Contreras, M., 2013. Optimising fuel treatments over time and space. International Journal of Wildland Fire 22 (8), 1118–1133.
- Collins, B., Stephens, S., Moghaddas, J., Battles, J., 2010. Challenges and approaches in planning fuel treatments across fire-excluded forested landscapes. Journal of Forestry 108 (1), 24–31.
- Conlisk, E., Syphard, A. D., Franklin, J., Regan, H. M., 2015. Predicting the impact of fire on a vulnerable multi-species community using a dynamic vegetation model. Ecological Modelling 301, 27–39.
- Etherington, T., Holland, E., O'Sullivan, D., 2015. Nlmpy: A python software package for the creation of neutral landscape models within a general numerical framework. Methods in Ecology and Evolution 6 (2), 164–168.
- Jafari, N., Hearne, J., 2013. A new method to solve the fully connected reserve network design problem. European Journal of Operational Research 231 (1), 202–209.
- Kates, R. W., Travis, W. R., Wilbanks, T. J., 2012. Transformational adaptation when incremental adaptations to climate change are insufficient. Proceedings of the National Academy of Sciences 109 (19), 7156–7161.
- Keane, R. E., Karau, E., 2010. Evaluating the ecological benefits of wildfire by integrating fire and ecosystem simulation models. Ecological Modelling 221 (8), 1162 1172.

- Kim, Y.-H., Bettinger, P., Finney, M., 2009. Spatial optimization of the pattern of fuel management activities and subsequent effects on simulated wildfires. European Journal of Operational Research 197 (1), 253–265.
- King, K., Bradstock, R., Cary, G., Chapman, J., Marsden-Smedley, J., 2008. The relative importance of fine-scale fuel mosaics on reducing fire risk in South-West Tasmania, Australia. International Journal of Wildland Fire 17 (3), 421–430.
- Könnyű, N., Tóth, S. F., McDill, M. E., Rajasekaran, B., 2014. Temporal connectivity of mature patches in forest planning models. Forest Science 60 (6), 1089–1099.
- Krivtsov, V., Vigy, O., Legg, C., Curt, T., Rigolot, E., Lecomte, I., Jappiot, M., Lampin-Maillet, C., Fernandes, P., Pezzatti, G., 2009. Fuel modelling in terrestrial ecosystems: An overview in the context of the development of an object-orientated database for wild fire analysis. Ecological Modelling 220 (21), 2915–2926.
- Martell, D. L., 2015. A review of recent forest and wildland fire management decision support systems research. Current Forestry Reports 1 (2), 128–137.
- McCaw, W. L., 2013. Managing forest fuels using prescribed fire a perspective from southern Australia. Forest Ecology and Management 294, 217–224.
- Minas, J. P., Hearne, J. W., Martell, D. L., 2014. A spatial optimisation model for multi-period landscape level fuel management to mitigate wildfire impacts. European Journal of Operational Research 232 (2), 412–422.
- Öhman, K., Wikström, P., 2008. Incorporating aspects of habitat fragmentation into long-term forest planning using mixed integer programming. Forest Ecology and Management 255 (3), 440–446.
- Penman, T., Christie, F., Andersen, A., Bradstock, R., Cary, G., Henderson, M., Price, O., Tran, C., Wardle, G., Williams, R., et al., 2011. Prescribed burning: how can it work to conserve the things we value? International Journal of Wildland Fire 20 (6), 721–733.
- Rachmawati, R., Ozlen, M., Reinke, K. J., Hearne, J. W., 2016. An optimisation approach for fuel treatment planning to break the connectivity of high-risk regions. Forest Ecology and Management 368, 94 104.

Rayfield, B., Pelletier, D., Dumitru, M., Cardille, J. A., Gonzalez, A., 2016. Multipurpose habitat networks for short-range and long-range connectivity: a new method combining graph and circuit connectivity. Methods in Ecology and Evolution 7 (2), 222–231.

URL http://dx.doi.org/10.1111/2041-210X.12470

Rytwinski, A., Crowe, K. A., 2010. A simulation-optimization model for selecting the location of fuelbreaks to minimize expected losses from forest fires. Forest Ecology and Management 260 (1), 1 – 11.

Southwell, D. M., Lechner, A. M., Coates, T., Wintle, B. A., 2008. The sensitivity of population viability analysis to uncertainty about habitat requirements: Implications for the management of the endangered southern brown bandicoot. Conservation Biology 22 (4), 1045–1054.

URL http://dx.doi.org/10.1111/j.1523-1739.2008.00934.x

Troncoso, J. J., Weintraub, A., Martell, D. L., 2016. Development of a threat index to manage timber production on flammable forest landscapes subject to spatial harvest constraints. INFOR: Information Systems and Operational Research 54 (3), 262–281.

URL http://dx.doi.org/10.1080/03155986.2016.1197543

Wang, Y., Önal, H., 2016. Optimal design of compact and connected nature reserves for multiple species. Conservation Biology 30 (2), 413–424.

Wei, Y., Long, Y., 2014. Schedule fuel treatments to fragment high fire hazard fuel patches. Mathematical and Computational Forestry & Natural-Resource Sciences (MCFNS) 6 (1), 1–10.