THE DUNHUANG CHINESE SKY: A COMPREHENSIVE STUDY OF THE OLDEST KNOWN STAR ATLAS

JEAN-MARC BONNET-BIDAUD

Commissariat à l'Energie Atomique ,Centre de Saclay, F-91191 Gif-sur-Yvette, France E-mail: jean-marc.bonnet-bidaud@cea.fr

FRANÇOISE PRADERIE

Observatoire de Paris, 61 Avenue de l'Observatoire, F- 75014 Paris, France E-mail: francoise.praderie@obspm.fr

and

SUSAN WHITFIELD

The British Library, 96 Euston Road, London NWI 2DB, UK E-mail: susan.whitfield@bl.uk

Abstract:

This paper presents an analysis of the star atlas included in the medieval Chinese manuscript (Or.8210/S.3326), discovered in 1907 by the archaeologist Aurel Stein at the Silk Road town of Dunhuang and now held in the British Library. Although partially studied by a few Chinese scholars, it has never been fully displayed and discussed in the Western world. This set of sky maps (12 hour angle maps in quasi-cylindrical projection and a circumpolar map in azimuthal projection), displaying the full sky visible from the Northern hemisphere, is up to now the oldest complete preserved star atlas from any civilisation. It is also the first known pictorial representation of the quasi-totality of the Chinese constellations.

This paper describes the history of the physical object – a roll of thin paper drawn with ink. We analyse the stellar content of each map (1339 stars, 257 asterisms) and the texts associated with the maps. We establish the precision with which the maps are drawn (1.5 to 4° for the brightest stars) and examine the type of projections used. We conclude that precise mathematical methods were used to produce the atlas. We also discuss the dating of the manuscript and its possible author and confirm the dates 649-684 (early Tang dynasty) as most probable based on available evidence. This is at variance with a prior estimate around +940. Finally we present a brief comparison with later sky maps, both in China and in Europe.

Keywords: Chinese astronomy, star atlas, star catalogues, Silk Road

1. INTRODUCTION

The Dunhuang star atlas is one of the most spectacular documents of the history of astronomy. It is a complete representation of the Chinese sky including numerous stars and asterisms depicted in a succession of maps covering the full sky (Figure 1). Apart its aesthetic appeal, the document found on the Silk Road is remarkable as it is the oldest star atlas known today from any civilization.

The Dunhuang star atlas is unique in the information it gives, which is discussed in more detail below: a) more than 1300 individual stars in the total sky are represented, as could be observed by eye from the Chinese imperial observatory; b) the sky is displayed as in the most modern charts with twelve hour-angle maps, plus a North polar region; c) the Chinese constellations are indicated with their names; d) the atlas is drawn in two inks on the finest paper and accompanied with complementary text; e) the document is shown to date from the early Tang period (618-907), while the oldest other star atlases in China date from the eleventh century.

The manuscript is very often quoted in encyclopaedic and popular publications as an illustration of Chinese astronomical knowledge. However, despite its crucial historical and scientific importance, we realized that no extensive description and analysis of the atlas existed in Western literature. Needham reproduced part of the manuscript and gave only a very short description (Needham, 1959, 264). Since then it has received only brief mentions in other studies (Sun Xiaochun and Kistemaker, 1997, 29; Deng Wenkuan and Liu Lexian, 2003, 76).

We decided to undertake a detailed study of the star atlas after the exhibition on the Silk Road organised in 2004 by the British Library where the document was shown and a preliminary analysis was given (Bonnet-Bidaud and Praderie, 2004). In the present paper, we shall first give a full review of the Chinese sources (sect. 2), then give a general description of the star atlas (sect. 3), examine the accuracy and the type of planar projection used and also present a method to give a date from astronomical arguments (sect. 4). We then discuss the date of the star atlas, compare the Dunhuang star atlas to other Chinese atlases and further comment on the status of these documents (sect. 5). In a monographic appendix, we also include the in-depth description of two representative sections of the document. This study was made possible by the use of high resolution digital copies of the star atlas made available to us by the International Dunhuang Project. This first publication in Western language is aimed at making available basic information on this important document.

1.1. The "Discovery" of the star atlas

Inscribed on a roll of Chinese paper, the manuscript star atlas is surprisingly well preserved. The conditions in which the document was found are well known and leave no doubt about its antiquity. It was discovered by the British-nationalised but Hungarian-born archaeologist Aurel Stein in 1907 among the pile of at least 40,000 manuscripts (Hamilton, 1986) enclosed in the so-called Library Cave (Cave 17) in the Mogao ensemble, also known as the 'Caves of the Thousand Buddhas' near Dunhuang (Gansu). The Mogao caves are a set of several hundred Buddhist temples cut into a cliff and heavily decorated with statues and murals. The site was active from about $+360^2$ to the end of the Mongol period. In about +1000, one cave was apparently sealed (Rong Xinjiang, 1999) to preserve a collection of precious manuscripts and some printed material including the world's earliest dated complete printed book (Whitfield and Sims-Williams, 2004). The sealed cave was rediscovered by accident and re-opened only a few years before the arrival of Stein in 1907. He was therefore the first European visitor to see the hidden library.

These circumstances, together with the dry desert climate of Dunhuang, contributed to excellent conservation of the cave's contents. Most of the Dunhuang documents are religious texts on Buddhism but there are some socio-economic documents and a few concern medicine, divination and astronomy (Kalinowski, 2003). The astronomical texts are all calendars or almanacs except for two star charts. One of them contains the representation of the whole sky as it could be observed from a latitude of $\sim 34^{\circ}N$. This is now known as the Dunhuang star atlas. The other (probably only a fragment) represents incompletely the polar region but not the rest of the sky. This other chart (DB 76) is preserved in the Dunhuang City Museum in China.

After the visit of Stein and the subsequent visits of other foreigners such as Paul Pelliot, Otani Kozui and Sergei Oldenburg, as well as the clearing of the cave by the Chinese government, the manuscripts were dispersed to England, France, China, Russia and Japan.³ Stein's collections were transferred to the British Museum, where the Dunhuang star atlas received the registration number Or.8210/S.3326 (S. for Stein, hereafter referred to as S.3326).⁴

S.3326 did not receive much attention at the time of its discovery. This manuscript, which is in two sections, was catalogued by Lionel Giles (Giles, 1957). He listed it under the classification "divination" (cat. no. 6974) for the first section and described the second section as "13 star-maps with explanatory text." He did not estimate a date. His catalogue was published in 1957 but it had been ready for publication since 1947.⁵ Around the earlier date, Joseph Needham and Chen Shixiang studied the Stein collection of astronomy-related manuscripts for their

volume on astronomy (Needham, 1959). In a footnote in the volume, Needham (1959: 264) claims to have been the one to recognize the worth of the star atlas: "I discovered this extremely interesting map in conjunction with my friend Prof. Chhen Shih-Hsiang." He is also probably responsible for the initial dating of this manuscript, quoted in most studies thereafter, as he continues: "Its probable date makes it about contemporary with the maps in the 'Book of the Fixed Stars' ... (+903 to +986...)" and he puts the date at "ca. +940" in his text and captions to the reproduced images (his Figs. 99 and 100).

Unfortunately, the Needham archives do not yield any further information about Needham's visit to the British Museum to view the manuscripts nor his research notes. The astronomy volume was published in 1959 but most of the work was carried out between 1949-56, when the manuscript for this volume was completed. It is probable therefore that the "discovery" was in the early 1950s. By this time, Giles had completed work on his catalogue, although it was still unpublished, and could have directed Needham to the astronomy-related manuscripts.

2. THE CHINESE CONTEXT

2.1. Chinese astronomical background

Although we know that the sky was carefully observed for at least four millennia in China, India and Mesopotamia, what remains in written or graphical form of these observations is very patchy. China is noticeable, though, since astronomical chapters can be found in every of the official dynastic historical records starting in the second century BCE with the *Historical Records* (*Shiji* 史记)⁷ of Sima Qian (司马迁) (Chavannes, 1895), generally considered to be the first history of China. The astronomical chapters of the *Shiji* include stellar catalogues, which are copies of older, lost ones composed during the Warring States period (-476 to -221). They are known to result from different schools led by three astronomers of ancient times Shi Shen (石申), Gan De (甘德) and Wu Xian (巫成) who composed reference books describing the stars and the different astrological predictions associated with them (Chavannes, 1895; Maspero, 1929). Though Sima Qian himself does not differentiate information from the three schools of astronomers, the three distinct catalogues were maintained through the Han period (-206-+220) and later combined by the astronomer Chen Zhuo 陈阜 (+220–280). The tradition of attributing each asterism (or Chinese constellation) to a different school survived because of the demands of astrological prediction.

The most complete and detailed description of the Chinese sky, including positions, given by coordinates in Chinese degrees, is later found in the *Astrological Treatise of the Kaiyuan Period (Kaiyuan Zhanjing* 开元占经), a compilation attributed to the astronomer Qutan Xida (瞿坛悉达) in +729. Part of this information is also present in the astronomical chapters of the *History of the Jin (Jinshu* 晋书) and *History of the Sui (Suishu* 隋书), both probably written by the astronomer Li Chunfeng 李淳风 (+602–70) (Needham, 1959, 197, 201; Ho, 1966).

Chinese astronomy differs from the ecliptic-based Chaldeo-Greek tradition by its equatorial character, due to the central role of the polar star (Biot, 1862; de Saussure, 1930). The celestial region close to the equator is divided in 28 asterisms (group of stars), called *xiu* (宿), and often translated as "mansions" or "lunar lodges" (hereafter referred to as "mansions"), which can be considered as an equatorial Chinese zodiac.⁸ A mansion is defined by an hourly interval corresponding to the meridian passage of two successive leading stars. The grouping of the stars in China is also totally different from the Greek tradition. Beside the equatorial region, the rest of the sky is divided in very numerous small asterisms (nearly three hundred), most associated with practical objects or persons of the Chinese empire, leading to astrological predictions. Lists of the Chinese constellations were maintained all through Chinese history and did not change much over time. They make the basis of the astronomical Chinese tradition (Ho, 1966; Sun and Kistemaker, 1997).

2.2. Review of the Chinese sources on S.3326

Based on different photographic reproductions, Chinese scholars, both historians and astronomers, have produced several papers in Chinese on S.3326 since the 1960s.

Xi Zezong first published an article with complete images (1966). He probably used facsimile images of S.3326 taken from the microfilm. He emphasizes the progress represented for the first time by the representation of the sky charts not on a circular plan but in a way similar to the Mercator projection, several hundred years before Mercator. He notes that the column texts accompanying each hour-angle map are similar to the ones found in the chapter 64 of the *Kaiyuan Zhanjing* and he provides more completed versions based on this text. He then describes the hour-angle maps and the circumpolar map, giving the number of stars by asterism, with asterisms being ordered according to the mansions. He counts 1359 stars in total and compares it to the Chen

Zhuo list giving 1464 stars following a compilation of the catalogues of Shi Shen, Gan De and Wu Xian (Needham, 1959, 265).

Ma Shichang (1983) paid particular attention to the dating of S.3326. While Needham mentions without any argument a date of ca. \pm 940, Ma Shichang analyzes three elements in the document: a) the style of writing, b) the clothing of the bowman whose drawing ends the manuscript, and c) the taboo characters in the text. He cites the taboo form of the character \pm (min) to infer that the manuscript was copied after the reign of Li Shimin (李世 \pm), the personal name of the Taizong emperor (r. \pm 626-49). He argues further that since the character \pm (min) occurs several times, the manuscript was written before the reign of the Ruizong emperor (i.e. before \pm 710), who had this character as his personal name, Li Dan (李旦). Starting with his reign, the character \pm should have been replaced. Ma Shichang narrows the time gap further by using the type of clothes worn by the bowman (see also sect. 5.1), saying that this type was in use only since the time of Empress Wu Zetian (r. \pm 690-705). Since the manuscript has no Empress Wu taboo characters, it had to be written after her reign, i.e. after \pm 705. From this evidence he concludes that S.3326 was written in \pm 705-710. His argument, however contains inconsistencies (see sect. 5.1).

Pan Nai also produced a description of S.3326 with a valuable discussion on its date (Pan, 1989, 148). He is careful to point out the distinction between the original star atlas and copies and he notes that in the section of S.3326 devoted to divination, there is a possible reference to Li Chunfeng. He refutes the claim (Xia, 1982) that S.3326 was inspired by *Songs of Pacing the Heavens (Bu Tian Ge* (歩天歌) (Iannaccone, 2002; Zhou, 2004), a book in verses including some sky illustrations which is dated +590-600. Pan Nai supports the idea that there was an original star atlas prepared by Li Chunfeng from which S.3326 was copied. Considering the style of writing of the accompanying text, he proposes without any further argument that the copy may date from the tenth century, thus concurring with Needham (see also sect. 5.1).

Deng Wenkuan, in the context of a study of astronomical texts and calendars found in Dunhuang, reproduces the S.3326 star atlas with explanatory notes and punctuated versions of the text (Deng, 1996). In a more recent book (Deng, 2002), he dedicates a chapter to S.3326 and finds similarity with several other texts such as the astronomical chapters of the Jinshu, another text by Li Chunfeng ($Yisi\ Zhan\ Z\ E\ E$) and the $Kaiyuan\ Zhanjing$.

In a book on ancient Chinese star atlases, Feng Shi also gives a brief survey of S.3326 (Feng, 2001, 330).

3. GENERAL DESCRIPTION OF S.3326

3.1. Physical characteristics of the manuscript

S.3326, now held at the British Library, is a paper scroll of total length 3940mm and width 244mm. It is in reasonable condition. The thickness of the original paper is about 0.04mm (0.16mm with the modern lining). The manuscript is currently wrapped in a silk wrapper and supported by a wooden roller, both being later additions. The Chinese paper is very fine and a recent analysis revealed that it is made of pure mulberry fibres. The scroll is fully lined with a brown Kraft paper. The lining on the object is a treatment performed in the 1950s, its style and materials being consistent with the type of interventions performed during that period and the following decade at the British Museum. The microfilm provides further evidence. This was shot in 1953 and shows the manuscript already lined. It is possible that the Kraft paper lining was only added to the manuscript after Needham's discovery. It is clear that those items in the Stein collection receiving the most attention from scholars were those that received conservation treatment. The remainder were largely left in their original condition.

The scroll is inscribed on one side only. The beginning of the scroll is however missing so that there is no title or names of the authors. The bottom section is also missing at the beginning of the document. In some parts, there are traces of replication marks by contact due to the long conservation in a rolled state. The document is divided in two different parts. From right to left, the first section is an uranomancy/meteoromancy text containing 80 extant columns of text below 26 drawings of clouds of different shapes. In this part there is an interesting citation under column 43 which can be translated as "according to your servant Chunfeng" (Pan, 1989; Deng and Liu, 2003), a possible direct reference to the astronomer Li Chunfeng. Lü Buwei 呂不韋 (c.-291-235), advisor to the First Emperor of China, Qin Shihuangdi, is also mentioned (Figure 2; see also sect. 5.1).

The star atlas follows this first section without a break. The atlas is 2100 mm in length and consists of 12 vertical maps, each with accompanying texts in columns on the left, followed with one map of the circumpolar region with no text, and one column at the end, making 50 columns and 13 maps in total. The full star atlas is presented in Figure 1. The very last part is the drawing of a bowman shooting an arrow in traditional clothes and, judging by the caption to his right, is the god of lightning (see Figure 8). The drawing is followed by what appears to be a title (to the left), transliterated in some recent Chinese publications as 'Qi jie meng ji dian jing yi

juan' and with a suggested translation as 'Interpreting Dreams and Book of Lightning in One Chapter' (Deng and Liu, 2003). However, this interpretation is very problematic. Firstly, it ignores the first character 'qi', which makes no sense in this context. Secondly, it reads the third character, which is in a non-standard form, as 'meng' - dreams - even though this is not a attested variant of 'meng'. A more probably reading would be 蔑 or 'mie' (scorn, villify). And two titles like this joined with 'ji' (and) is not a form seen in China. It is common in Chinese manuscripts to note the title at the beginning and end of the document so it is probable, therefore, that this text refers to the previous parts. However, the meaning of this title remains a mystery and it has not yet been possible to find any references in Chinese historical and bibliographical sources to a similar title

3.2. The astronomical content

3.2.1. The star maps

The twelve star maps are arranged in separate hour-angle sections, beginning with the mansions of Xu (\mathbb{E}) and Wei (\mathbb{E}) and covering the entire sky, namely the 28 mansions and their North and South prolongations, by slots of about 30° in the East-West direction. In each map, the Chinese asterisms with their names are drawn from stellar declination about - 40° to about + 40°. The stars are shown as coloured dots, the majority of which encircled in black. All dots are of similar size. Black lines joining the dots materialize the constellations or asterisms. The orientation is such that North is up and West is at right so that the star right ascensions (or celestial longitudes) grow from right to left in the direction of the document. The celestial equator and the ecliptic are not represented and the Milky Way is not apparent. There is no coordinate grid either. The thirteenth and last map is the North circumpolar region, represented as a planisphere of radius about ~40° i.e. covering the declination zone from 90° to 50°. Obviously, the 12 maps are limited towards South by the visibility above the horizon of the night sky, from the Imperial Observatory which might have been in Chang'an (present-day Xi'an) or Luoyang, both at latitude of ~34° N.

Noticeably, S.3326 records however the presence of several very southern objects, hardly observable from Chang'an or Luoyang. On the map corresponding to the fifth lunar month (map 6), the star Laoren 老人 (α Car-Canopus) is displayed, though misplaced towards the north and closer to the equator than it is in reality. Despite its southern position, the star is also included in Sima Qian's astronomical chapter. He indicates it symmetrically about $Tian\ Lang\ \mathcal{R}$ 狼 (α CMa-Sirius) as "a big star called 'the old man of the south pole' ($Nanji\ Laoren\$ 南极老人)". Also shown, are the very southern stars, $Seiluo\ shimen\$ 北落柿门 (map 1- α PsA) and $Nanmen\$ 南门 (map 9 - two stars of Centaurus), also reported by Sima Qian. This shows that Chinese astronomers explored the Southern sky and had done so long before the known southern expedition of +724-725. It was led by Yi Xing 一行 (+683-727), a Tang astronomer who re-measured the positions of many stars in the Chen Zhuo list and established at least eleven observation stations, down to latitude 17.4° near Hué in present-day Vietnam (Beer et al, 1961).

The individual stars appear to have been taken from a composite catalogue, established by the astronomer Chen Zhuo by merging the observations of the "Three Schools" astronomical tradition (see sect. 2.1). Although the Chen Zhuo catalogue, which is also said to have contained a star atlas (Ho, 1966, 67) is lost, *Kaiyuan Zhanjing* has preserved the list of constellations of the Three Schools, with 1464 stars grouped in 283 asterisms. S.3326 contains similar information and is the first known document which shows stars as different coloured dots to differentiate between the astronomers of the Three Schools: Shi Shen (red), Gan De (black) and Wu Xian (white and/or yellow). Here the colour conventions are *grosso modo* followed. There are many changes however, which suggests that this tradition was less rigidly followed at the time S.3326 was drawn. We have counted 1339 stars grouped in 257 asterisms, although some overlapping or some non-encircled dots prevent an accurate census. Xi Zezong (1966) gives for the same chart a number of stars of 1359. We were able to identify all but fifteen asterisms as their Chinese names are given on the map.

Out of the 28 mansions, 27 are shown on S.3326, as a belt roughly following the celestial equator, and all show up with their leading star. The only missing one is Wei (胃) or belly which may be present in the east part of map 3 but with a character including a mistake. As in the description given by Li Chunfeng in the astronomical chapters of the Jinshu (Ho, 1966), the Chinese sky exhibited by S.3326 displays the three yuan (垣 enclosures or wall systems), namely Ziwei (紫微), Taiwei (太微) and Tianshi (天市), which encircle different groups of stars. These are regions of the present pole star α UMi and stars in Draco and Cassiopeia for Ziwei; β Vir and stars in Virgo for Taiwei; ζ Oph and stars in Ophiucus for Tianshi. All the bright stars visible from latitude 34°N are found on the map. As to the faintest ones, they correspond to eye observations of astronomers with very sharp eyesight. It is puzzling, and noted for a long time, that Chinese astronomers did not pay attention to visual magnitudes when drawing star atlases. This is the case in S.3326, where we estimate that stars as faint as visual magnitude 6.5 are present.

The document, drawn by hand and possibly a copy, shows the positions of the stars with, in general, good precision (see sect. 4.1). In Chinese astronomy, the large number of asterisms (257 as compared to the 88 modern constellations) allows to specify fairly well the "co-ordinates" of mobile heavenly bodies such as the Sun, Moon and five planets or of unexpected events such as "guest stars" (comets or novae). None of the latter appears on S.3326.

We have noted some misplacements of stars or asterisms, which are either errors or show lack of attention on the part of the copyist. For instance on map 6, the asterism Liu 柳 (part of Hydra) should be at the same declination as Nanhe 南河 (containing containing α CMi) while on the map Liu is too far to the North. We also note that the same name appears for different groups of stars, but this is in accordance with the Chinese tradition. For instance, Tiantian 天田 denotes an asterism south of the mansion Niu 牛 (map 12) as well as an asterism of 3 stars north of the mansion Jiao 角 (map 9). On map 13, there are also two groups of 3 stars with the same name, Sangong 三公 (Three excellencies), one to the south of the handle of Beidou 北斗 , the other near the star α UMa also in Beidou, but this appears here to be a faulty duplication. Finally there is some confusion between left (Tuo 左) and right (Tuo 右) when denoting east and west relative to a given star or asterism. An example is found on map 3, with Tuo west of Tuo when denoting east and Tuo west of Tuo and on map 8 with Tuo and Tuo and Tuo west of Tuo west of Tuo and Tuo and Tuo Tuo

Two representative maps, the Orion stellar region (map 5) and the circumpolar region (map 13) are shown respectively in Figures 3 and 4 and are fully described in the Appendix.

3.2.2. The calendar texts (Jupiter stations)

Each of the twelve hour-angle maps comes with an explanatory text in one or two columns located to the left. The north polar map has no such text.

The texts are a description of the twelve divisions of the Chinese year with their associated astrological predictions. In each map, the equatorial zone (including classically 2 or 3 mansions) is defined precisely by its extension in Chinese degrees ¹² and related to the corresponding station of Jupiter (the so-called 'year star'). The sidereal period of Jupiter being 11.86 tropical years, it was approximated to 12 years in Chinese tradition. The sky was therefore divided in twelve sectors, successively occupied by Jupiter in 12 years, and named Jupiter stations ($ci \not\approx$). Moreover each column text gives two more indications: the name of each terrestrial branch (one element in the enumeration of days in the Chinese calendar) associated with the Jupiter station and the name of the state within the Chinese empire supposedly influenced by that region of the sky (see Table 1).

As an example, the first map refers to the Jupiter station *Xuan Xiao*. The text reads:

From the 8th degree of $N\ddot{u}$ to the 15th degree of Wei, associated with [the terrestial branch] zi, is [the Jupiter station] $Xuan\ Xiao$. The colour of the North direction is the black. When Xu [appears], [it will be] a bad harvest. At the 11th month, the spirit yang contracts, the spirit yin expands, the ten thousand beings [all the creation] disappears into the darkness, there is no life, sky and earth are without consistence, the Sun [goes] into $Xuan\ Xiao$. This division corresponds to [the state of] Qi.

These texts are mainly of astrological use but the scientific notation in degrees reveals that they are based on astronomical observations and have been produced with the attempt to be as precise as possible for this period. Interestingly, a reduced version of similar texts is found in the astronomical chapters of the *Jinshu* with a later redaction commonly attributed to Li Chunfeng. This shortened version includes only the station extensions in degrees, the terrestrial branch and a more detailed association with Chinese states but without any astrological predictions.¹³ We have checked the S.3326 extensions and found them almost exactly the same to those of the *Jinshu*, with only very minor one-degree variations in three cases (Table 1).

We also note that in five cases (maps 1, 4, 5, 7 and 9), the texts refer to a lunar month different from the corresponding map, in reference with the long astrological tradition of considering a "shadow planet" moving in the opposite direction of Jupiter (see Needham, 1959, 402).

The astrological comments were found by previous authors analogous to texts in the section *Fenye Lueli* (分野略例) of the astronomical treatise (chapter 64) of the later *Kaiyuan Zhanjing*. Based on this complementary information, a completed version in Chinese of the twelve calendar texts was produced, restoring the punctuation and the missing characters since some of the texts seem abbreviated on S.3326 (Xi, 1966; Deng, 1996, 58). The S.3326 texts appear therefore more developed than those found in *Jinshu* but also a somewhat earlier preliminary version of those of the *Kaiyuan Zhanjing*.

Analysis of the stations' equatorial extensions on S.3326 shows that their lengths are approximately equal, with a mean value of 29.0° and a total range from 29.1° to 31.4° (for an equator at date +700). A major difference occurs however for the Jupiter stations *Chun Huo* (month 6) and *Chun Wei* (month 7) with

respectively an extension of 36.7° and 19.7° (Table 1). This appears to be an error of 10° in the extension of the mansion *Zhang* that is given as 18° while the mansion total extension is only 8° (the effect of the precession will not vary this value by more than a fraction of a degree even for dates back to -500).

Table 1 shows that the correspondence between Jupiter stations and Chinese mansions on the Dunhuang atlas is almost exactly the same as that found on Figure 91 and Table 34 (Needham, 1959). Actually the repartition of the mansions with respect to the Jupiter stations is conventional and seems to go back to a very old tradition (de Saussure, 1930). As these calendar texts are based on Jupiter cyclic behaviour, they do not provide useful astronomical information on the production date of the document.

3.2.3. The culmination texts

At the bottom of the maps, an additional text gives the major tropical landmarks associated with the lunar month. One reads together with the number of the lunar month, the position of the Sun with respect to the mansions present on the map and the culminating constellations at dusk and at dawn during the month. The first map is labelled "12th lunar month". For three maps (8, 10 and 12), these indications are absent or erased.

As an example, at the bottom of the map 1 (12th lunar month), one reads:

The twelfth (lunar) month, the Sun meets the mansions $N\ddot{u}$ and Xu; at dusk the mansions Kui and Lou culminate; at dawn the mansion Di culminates.

The astronomical content of these texts is summarized in Table 2. According to different authors (Pan, 1989; Deng, 2002) these monthly texts are identical to those found in an early text, the *Monthly Ordinances* (Yueling 月令), that can be found both in the historical text *The Spring and Autumn Annals* (Lüshi Chunqiu 呂氏春秋), dated -240 and in a chapter of the Classic of Rites (Liji 礼记), dated approximately to the third or second century before the modern era. For comparison, the corresponding information from the Yueling texts is also given in Table 2, according to Legge's translation (Legge, 1885; also Couvreur, 1913). Despite an overall similarity, there are notable small differences between Yueling and S.3326. For the culminations of mansions at dusk and dawn, the differences only affect months 2, 6 and 10 (out of the 9 months for which these texts are present on S.3326), with at least one obvious copying error (see Table 2).

Interestingly enough, for the Sun conjunction with the mansions, the months 3, 4, 5, 10 and 12 are given with two mansions instead of one, the second one always with a higher right ascension than the mansions in *Yueling*. If interpreted as corrections to take into account the effect of precession for a period later than that of the *Yueling*, this is opposite to what would be expected. The culmination texts on the maps can however be dated by comparing with known astronomical configurations (see sect. 4.2).

3.3. The polar star

The circumpolar map is fully described in the Appendix and shown in Figure 3. As was usual in the Chinese sky representations, the North Polar region features the central Purple Palace with the Celestial Emperor at the pole, surrounded by his family, servants, military officers and the corresponding housing.

According to Gaubil, also quoted by de Saussure (Gaubil, 1819; de Saussure, 1930), the star β UMi was adopted as polar star by the Chinese about -1000, and named Di (the first ancestor), but it was distant by 6°30' from the real pole. Due to the precession of equinoxes, the astronomical North pole describes a circle around the ecliptic pole in 25800 years. Recognising the North polar star would therefore be a means of dating the sky map. On S.3326 the asterism Beiji is clearly drawn, with four stars red encircled by a black line (γ U Mi, β UMi, 5 UMi, 4 UMi). Another star is red and pale, not encircled in black, and is located near 4 UMi. It is not easily identifiable in modern terms. The polar star is not indicated as such on the map. It could be that red, pale spot, but it would be strange that the star figuring the supreme ruler be so little prominent on the map. At the difference of the Suzhou sky map (see sect. 5.2), the polar star on S.3326 cannot be seen within the asterism Sifii (the four advisors). We therefore conclude that for some reason the polar star is not shown on S.3326. However, the type of projection used to represent the polar region in S.3326 allows to date the map, even if there is no graphic representation of the pole itself (see sect. 4.1).

4. SCIENTIFIC EVALUATION OF S.3326

4.1. Accuracy and projection study

S.3326 is a unique document as it presents a display of the full sky in a very "modern" way, including a set of hour-angle maps in cylindrical-type projection, combined with a circumpolar region in azimuthal projection. This is the way most geographical maps are still presented today. Unlike most other ancient astronomical artefacts (i.e. the Denderah zodiac or the Farnese globe, see sect. 5.2) which only show constellations figures without individual stars, it also provides a large number of star positions, grouped in asterisms each clearly labelled so that only few ambiguities remain. In this sense, it can be considered as a scientific document and its accuracy can be tested.

To evaluate the accuracy of the star positions in the maps, we made use of only the brightest stars (magnitude $m_v < 3$). Identifications were made using mainly the list provided from the study of the Han catalogues (Sun and Kistemaker, 1997, 44) as well as other traditional compilations (Ho, 1962) as a check. We have further selected only the stars for which no ambiguity exists on their identification by name though, in some cases, slightly different positions are still possible, adding probable systematic errors. The star positions on the maps were measured from the high-resolution scans provided by the British Library. A ruler is present in each scan that allows the conversion to the physical size. The scan scale (204.8 pixel/cm) yields a precision an order of magnitude better than the size of the symbols on the maps. The typical size of the dots marking the stars (\sim 0.2 cm) is indeed the limiting factor, so that the measurements accuracy can therefore be estimated to less than \sim 0.1 cm. The star positions on the maps were compared to the star equatorial (right ascension RA, declination DEC) coordinates, corrected for proper motion and precessed to the date +700 (ESA, 1997 for proper motions). As no absolute references are present in the document, the effect of the precession is not fully relevant here (see however below for the pole position).

To evaluate the maps' accuracy, some assumption has to be made on the projection used. We tested the hour-angle maps with the two simplest versions of the cylindrical projection (pure-cylindrical and Mercator) and the circumpolar map with two azimuthal projections (equidistant and stereographic). In each case, the accuracy in the two coordinates (RA and DEC) was evaluated separately to judge for the effect of different scales.

The best parameters of the projections consistent with the measured positions (X,Y) were determined by least-square fits with fitted function as :

for the hour-angle maps

- pure-cylindrical projection

$$RA = a + b.X$$
 and $DEC = c+d.Y$

- cylindrical-Mercator projection

RA = a + b.X and
$$DEC = c + d.\ln\left[tg\left(\frac{\pi}{4} + \frac{Y}{2}\right)\right]$$

for the circumstellar map,

- azimuthal equidistant

RA = a + b*arctg(Y/X) and
$$\frac{\pi}{2} - DEC = c + d(X^2 + Y^2)^{\frac{1}{2}}$$

- azimuthal stereographic

RA = a + b*arctg(Y/X) and
$$tg\left(\frac{\pi}{2} - DEC\right) = c + d\left(X^2 + Y^2\right)^{\frac{1}{2}}$$

where (RA,DEC) are the star predicted position, (X,Y) the star measured position and (a,c) and (b,d) respectively the zero points and scale factors for each projection.

Table 3 gives representative results of the fits for three selected hour-angle maps (maps 1, 2 and 5) and for the circumpolar map (map 13).

The general quality of the document is illustrated by the mean residuals (in degrees) and the associated correlation factor R. 14 For the hour-angle maps, the regression factor is always quite good ranging from 0.91 to 0.99 with a marked better correlation in the vertical (declination). The residuals are of the order of a few degrees only, with the best accuracy ($\sim 1.6^{\circ}$) achieved in map 5. One notices also a significant difference between the horizontal (right ascension) and the vertical (declination) scales, the last one being always larger. This means that the projection is not strictly conformal (equal scales) but the scales are consistent from one map to another. The typical scale is $\sim 4.5^{\circ}$ /cm (horizontal) and $\sim 5.5^{\circ}$ /cm (vertical). The extensions and the geometrical centre of the maps have been computed from the star extreme fit positions. From one map to the other, they are very similar ($\sim 50^{\circ}$) in right ascension but more variable in declination (70 to 100°) though more or less centred at the

horizon. The comparison of the different types of projection, 'pure cylindrical' vs 'Mercator' does not yield a significant difference in the quality of the fit as shown by the corresponding similar regression factors. Within the uncertainties, both projections are therefore in equal agreement with the maps. For illustration, Figures 5a and b give the correlation results for the map 5 as well as the reconstructed positions using the fitted scales.

For the circumpolar map (map 13), the results are also given in Table 3 in terms of the azimuthal fit (hourangle) and radial fit (polar distance). The azimuthal fit is extremely good with a correlation factor of 0.995 and mean residuals of 1.7°. With a scale factor of 1.05±0.03, there is also no significant distortion from the theoretical value (1.0) for the azimuthal projection. Comparatively, the radial fit is notably poorer (R=0.92) with mean residuals at 3°3 and significant distortions in the polar distances (see Table 3 and Figure 6). The comparison of the 'pure equidistant' projection with the 'stereographic' gives a slightly better fit to the 'stereographic' (R=0.93) but not strictly significant with respect to the statistics. Though some distortions obviously exist (Fig. 6b, see also the Appendix), the overall accuracy of the projection is well preserved.

Interestingly, the correlation study also provides an indication of the expected position of the pole on the map with respect to the reference position at date +700. The measured shift in polar distance of the pole reference point (0, 90°) between the S.3326 map and the sky at date +700 is only marginally significant with a difference of $(3.9\pm2.9)^\circ$. This position and associated uncertainty is compared in Figure 5 to the stars close to the pole at different dates, α UMi (\sim +2000), κ Dra or β UMi (\sim -1000) and α Dra (\sim -2500). Within the above uncertainties, the pole is fully consistent with a + 700 date.

The numerical study of the S.3326 document yields important results. The atlas is not a simple hastily handmade reminder but is established according to precise geometrical rules. The projection methods used are consistent with either a pure-equidistant or the Mercator projection for the rectangular maps and with the azimuthal-equidistant or stereographic projection for the circular one. This is in line with similar results obtained on two later Song period maps, the Suzhou 苏州 planisphere and the *Xin yixiang fayao* 新仪象法要 rectangular map (Miyajima, 2002).

In all cases, the correlations are very good, which eliminates any random coincidence. Based on the brightest stars, the general positional accuracy of the maps is of the order of ~ 1.5 to 4°. The layout of the rectangular maps is reasonably good with similar scales from one to another but with $\pm 5^{\circ}$ variation in the location of the equator. The map appears therefore as a probable hand copy of a previous more accurate document although the method of reproduction is not clear. The fineness of the original paper might have allowed for the maps to be traced from a clear original. It has nevertheless preserved a remarkable accuracy. It should be noted however that this accuracy study is based on selected bright stars only. The overall accuracy is well preserved but with local significant differences in the positions of individual stars (see for instance β CMa in map 5 or α Car (*Laoren*) in map 6). In some parts, the geometrical shape of numerous asterisms appears also highly approximate and even fantastical.

1.2. Analysis of the culmination texts: an attempt at dating

Temporal information can also be extracted from the Dunhuang maps using the culmination data contained in the texts added to at least 8 out of 12 maps. In these texts, the given information is the number of the month, the name of the mansions through which the Sun passes during that month, and the names of the mansions which culminate (i.e. cross the meridian) at dusk and dawn during the month. This information does not change appreciably from one year to another but on longer timescale, the slow effect of the precession of the equinoxes introduces a significant shift in the position of the stars defining the mansions with respect to the Sun.

We have calculated the effect of the precession in a period ranging from -500 to +900, which corresponds to the most likely interval where the information could have been produced. The definition of the mansions and more precisely their leading stars, have been taken from the list by Needham (table 24, Needham, 1959, 234-237). Standard precession has been applied without introducing proper motion, which is negligible for this list of stars.

The Sun position through the Chinese zodiac formed by the mansions was computed for each chart at midmonth and a common Chinese year starting on 5 February was assumed. This is the exact middle date for the variable Chinese luni-solar calendar (see Aslaksen 2003, 27). For each month, the equatorial Sun coordinates (right ascension RA, declination DEC) were computed from astronomical formulae as well as using a planetarium software (Voyager v. 4.0.3) and three different indicators have been computed.

The Sun position indicator, H_{sun} , was defined as the difference in RA between the Sun and the leading star of the mansions indicated in the map. In the case when two mansions are indicated in the map, the mean RA of the two mansions was used. Two other parameters, the rise (H_{rise}) and set (H_{set}) indicators, are defined as the difference in RA between the culminating RA and the mansions indicated respectively for the rising and setting time in the maps.

The culminating RA is simply the sidereal time (ST) at sunrise and sunset and can be computed using standard formulae as:

$$ST_{rise} = 24 - \frac{1}{15}ar\cos[-tg\phi.tg(DEC)] + RA$$
$$ST_{set} = \frac{1}{15}ar\cos[-tg\phi.tg(DEC)] + RA$$

where RA and DEC are the Sun equatorial coordinates at date and ϕ is the observer's latitude. In the following, a latitude of 34° was used, corresponding to the city of Chang'an (present-day Xi'an) but also compatible with Luoyang, the eastern capital of China. For each epoch, from -500 to +900 with a 100 year step, the indicators were computed for each month and their mean value and standard deviation for each epoch was evaluated.

The H_{sun} mean value is shown in Figure 7 along time. Due to the effect of precession, it shows a continuous decrease, starting from +0.25 hr at -500 to -0.27hr at +900. A best date for a minimum shift can therefore be interpolated and is computed to be +85 with an interval (-40 to +220) according to the mean statistical errors. An important dispersion around the mean value is present from month to month (up to 0.5hr) which is reflected in the significant error bars.

Some caution has to be made about this absolute dating of the chart texts since there is no clear indication that our basic assumptions that the Sun position is considered at mid-month and that the mansions are given by their leading star (the starting point of the mansions) are correct. In other situations however, if the mansion positions are identified with their mid-extension or the Sun considered at beginning of the month, the absolute dates will be shifted in the past by quite a large amount, not consistent with the supposed period.

2. STATUS OF S.3326

2.1. Dating the document

The exact dating of S.3326 is a difficult task. It is necessary to distinguish between the following factors:

- the date of the paper support itself. The nature of the paper makes it similar to those used in China up to and including the Tang dynasty (618-907), though its extreme thinness and long pure mulberry fibres makes it an expensive and not an everyday paper. Such paper was almost certainly made in Central China and probably under imperial order in the capital, Chang'an. More precise dating by means of C¹⁴ radioactive carbon should be possible but has not been attempted yet.
- the date indicated by its possible author. The scroll S.3326 lacks its original front cover that could have guided us for this purpose. However, there is a phrase in the initial uranomancy section which reads: "chen Chunfeng yan …" (臣淳风言). This translates literally as "your servant Chunfeng said…". It is a part of a paragraph which reads (see Figure 2):

Lü Buwei said that, as a general principle, when you approach a mound on a plain and there is an air in the shape of a staff reaching high up into the sky, straight and firm; if it is yellow, it is the colour of the Son of Heaven (i.e. the emperor). Blue, red, white and black all mean the presence of tears and grief. Your servant Chunfeng says that as a general principle such commanderies and cities produce dukes and knights. With regard to colours, blue means deliverance from sickness, white that an army is being raised, black that robbers and thieves are increasing in the city.¹⁵

This is an argument for considering Chunfeng as a possible author of either the S.3326 manuscript itself or its original if it is a copy. The only person mentioned in historical records at this time who had the right expertise with this name was Li Chunfeng, an outstanding figure of astronomy and mathematics. The phrase « Your servant... says » is formulaic and the absence of the family name is a sign of modesty when referring to oneself in company with a famous man, here Lü Buwei, but it obviously makes the attribution to Li Chunfeng less certain. The statement is however extremely similar to the one used to introduce the commentaries by Li Chufeng in the mathematical treaty "The Nine Chapters on the Mathematical Art" (Jiuzhang Suanshu, 九章算术)¹⁶. As Li Chunfeng was also a highly skilled mathematician, it is quite reasonable to think that he had all the expertise to design the projection methods used in the chart. The mention of Li Chunfeng would therefore put the period of the document to about +650-670, when he was active.

- the date suggested by the style and form of the writing. Just as for European manuscripts, the style of the handwriting can be used to help date Chinese manuscripts. Pan (1989), in an article discussed above, suggests that the manuscript is a tenth-century copy, but Galambos (private communication) suggests that the handwriting is more typical of an earlier period, fitting with a seventh or early eighth-century date and Ma (1983) in the

article discussed above, also follows this view. The handwriting is not that of a professional scribe who would have written in a much neater and more regular hand and might, if required, have copied an earlier style. It is individualistic and this suggests that the writer was using his own hand and following the conventions of his time. This is relevant to the use of taboo characters, another clue to dating (see below).

- the date suggested by the taboo form or 'spelling' of the Chinese characters. Taboo characters are particular to Chinese texts (see footnote 9). As discussed above, Ma (1983) points out the use in the Star Chart of the taboo form of 'min', one part of the emperor Taizong's personal name, confirming a date after the end of his reign (649 onwards). He also points out that the character 'dan', forming the Ruizong emperor's personal name, is in its standard, non-taboo form. This suggests a date before this emperor came to the throne. Ma gives this as 710. However, Ruizong also ruled briefly in 684 and the taboo form should have been in effect from this earlier date. There are no other characters from later emperors' or empress's names appearing in the manuscript in either standard or taboo form. This is fairly strong evidence that the manuscript dates from between 649-684. The individualistic style of the handwriting supports this conclusion: it is not the handwriting of a scribe paid to make an exact copy of an earlier manuscript. These two pieces of evidence seriously challenge Needham's 940 dating.
- the date suggested by the drawing, which Ma Shichang argues is a style common during Empress Wu Zetian's reign. The clothing is fairly generic, but the official hat does provide some useful supporting evidence (see Figure 8). From the tenth century, it became common for officials to starch their hat flaps so that they stuck out horizontally. This image shows unstarched hat flaps, also suggesting an earlier date.
- the date of the sky epoch as it is graphically represented in the maps. This is provided by the astronomical analysis presented here. The sky configuration may be dated using a) the location of the equator in the stellar maps, b) the position of the pole in the circumpolar map. On the short stretch of each hour-angle map, the location of the equator is too imprecise to give useful constraint (see Table 3). The projection analysis of the circumpolar chart gives however a meaningful constraint on the pole position (Fig. 6). The configuration is fully consistent with a date around ~+650.
- the date corresponding to the additional culmination texts. The analysis of the Sun position among the mansions as indicated in the maps, points to a configuration at dates (-40, +220) which will put these texts at an earlier epoch than the maps. This indicates that the texts on the document may be a compilation of different sources.

From our analysis, it is likely that both the original document and its possible copies were produced in the +649-684 period, at the beginning of the Tang dynasty, a period rich in significant works in astronomy. The precise range is provided by the 'taboo characters' and is consistent will all other estimates. This range encompasses a time contemporary with Li Chunfeng and is earlier than the period when the important astronomical text *Kaiyuan Zhanjing* was produced. This also corresponds to the full apogee of the Tang domination in the Gobi region where the manuscript was found. The preliminary dating of ~+940 initially provided by Needham, on grounds that we were unable to trace, is certainly not confirmed by our analysis though it was still compatible with the closing date of the Dunhuang sealed library (c.1000). At this time China was divided and so the conditions were certainly less favourable for production of such a sophisticated scientific document.

2.2. A comparison with other sources

It is outside the scope of this paper to review all the different sources where a pictorial representation of the sky is included but we will consider S.3326 in relation to the important most ancient artefacts with related contents.

In China, before the Dunhuang map, only few objects give a graphical description of the sky and none of its totality. Among the oldest is the lacquer box found in 1978, in Sui county (Hubei), in the tomb of the Marquis of Yi. Dated from –430 (Warring States period), it is decorated with the first known representation of the 28 mansions encircling the central *Bei Dou* (Ursa Majoris) but with no other detail on the sky (Li Changhao, 1987; Rawson, 1997). Later sky representations were also found in the ceiling of different tombs such as the Jiatong tomb, dated -25 (Stephenson, 1993) or the Luoyang tomb, dated +526 (CASS, 1980) but all with a very limited fraction of the sky. The closest comparable document is the already cited *Bu Tian Ge* (Iannaccone, 2002; Zhou, 2004). The book, dating from +590-600, includes sky illustrations with stars and asterisms, comparable to the Dunhuang map but limited only to the mansions at the equator and the North circumpolar region. Though it may be considered as a preliminary version, it is by no means as complete and accurate as S.3326.¹⁸

Later, i.e. after 700, the production of star atlases continued, in China, Korea and finally in Europe. Different known Chinese maps immediately follow S.3326. They of course largely benefited from the improvement of observation methods during the Song dynasty (960-1279). Two outstanding Chinese star charts with a complete coverage of the observable sky are quoted by Needham (1959, 277-279) and are still the only available ones from the Song period.

The Su Song atlas, included in the book Xin Yixiang Fa Yao (新仪象法要, New Design for an Armillary

Clock) written by the astronomer Su Song, is dated +1092 by Needham. It is a set of five maps, more elaborate and more complete (1464 stars) than S.3326, comprising two (instead of twelve) rectangular maps where the mansions, the equator and the ecliptic are conspicuously drawn, one circumpolar map and two North and South polar projection maps. All five maps are reproduced in *Zhongguo Heng Xing Guance Shi (History of the Observation of Fixed Stars in China)* (Pan, 1989, 436-438)

The Suzhou map (Suzhou Tian Wen Tu 苏州天文图) is a planisphere engraved in stone in +1247 and is still visible in a temple in Suzhou (Jiangsu). Astronomer Huang Shang prepared it in +1193 for the instruction of a future emperor of the Song dynasty. It is remarkable since it is accompanied by an explanatory text which is a full astronomical treaty. This text has been translated by Chavannes (1913). The Suzhou planisphere is more elaborate than S.3326 in the sense that it shows radial grids converging on the North Pole and corresponding to the equatorial mansions. It also displays the equator, the ecliptic and the Milky Way. Like S.3326, it extends up to the declination limit beyond which stars are no more visible from the observing place.

Those two star atlases allow an assessment of the astronomical quality of S.3326, which is 400 and 500 years earlier respectively. It is interesting that all three maps are based on the same "Three Schools" list of stars and asterisms. Progress in sky observation under the Song – but within the frame of the same objects observed as before the Han – originates from documents like S.3326. It is a valuable witness of the advancement of ancient Chinese astronomy.

In western civilisations, there are no known extant sky charts before the early Islamic work by the Persian astronomer, Al-Sufi (+903–986), the *Book of Fixed Stars*, illustrated with constellation pictures with stars. Unfortunately, apart from a unique copy kept in Oxford possibly dated from (1009-1010) (Wellesh 1959, Brend 1994), no contemporary documents survived and the earliest other copies are from the twelfth century. The sky is displayed through independent panels showing stars in separate constellations but without indication of the constellation relative positions. Among the other related works in Europe, only the Farnese globe is older than the above documents. It is considered to be a Roman copy of the second century AD of a Greek original dating from before the modern era (Schaefer, 2005; Duke, 2006). Though the major constellations of the Greek sky are carved on marble, no individual stars are positioned on the sphere; therefore it is hardly comparable to a full star atlas such as S.3326. Similarly, the other most famous source, the Denderah zodiac, dated -50 (Aubourg, 1995) and preserved in the Louvre Museum, shows only constellations with no identifications and no individual stars. In the same way, a Carolingian manuscript (dated +818), drawn according to Aratus, and sometimes referred as the earliest European star atlas, shows only naïve drawings of a few constellation figures, without stars (Whitfield, 1995).

The tradition of representing the sky finally came to Europe during the early Renaissance. The oldest true star atlas in Europe is probably the Vienna manuscript (c.+1440, Oesterreichische Nationalbibliotek MS 5415) which contains the main northern constellations with a limited number of stars, plotted in a polar projection from the ecliptic pole (Whitfield, 1995), dating some seven centuries after the Dunhuang map.

An extensive compendium of astronomical maps, mostly from the western world can be found in Gingerich (1983). As to Chinese star atlases, they are collected by Feng Shi (Feng, 2001).

2.3. Purpose of S.3326

S.3326 lacks its cover and start which might have guided us to its purpose. The first section on the extant document is concerned with uranomancy The star atlas follows and completes the manuscript. The scroll is also lacking its end sheet so we have no way of knowing whether it originally consisted of only these two texts or more. What could be the use of a star atlas just following this first section of the manuscript? We can only make conjectures.

Dunhuang was an important strategic town for the Chinese for much of the first millennium and was administered by imperially-appointed officials, the senior ones from Central China. The administrative office kept archives of important documents. It is hypothesized that, because of the shortage of paper during the Tibetan rule of Dunhuang (c.+781-868), documents from the Chinese administrative archive were recycled — with Buddhist sutras being inscribed on the backs or versos. At other times, the back of Buddhist texts was used. Such documents came to be stored in the Library Cave, a Buddhist library. Documents like S.3326 with no Buddhist text on the back could have been kept there for future use.

A manuscript such as S.3326 contains however very important and valued official knowledge. Astronomy in China was an essential imperial science as the divination based on the sky events taking place in the celestial mirror image of the empire was the way to rule the state. S.3326 was either copied in Dunhuang or originally produced at the Imperial Observatory, and brought to Dunhuang. There is no evidence that Li Chunfeng, a possible author of the original of S.3326, ever went to Dunhuang. As a high official under the early Tang dynasty he would have lived in Chang'an, the capital. He remained in office in the Imperial Observatory to at least +664, occupying from about +648 the position of *Taishiling* (太史令) i.e. Director of the Astrological Service (Chemla and Guo Shuchun, 2004; Hockey, 2007).

We can also focus on the portable character of the document. It is possible that we have in hands not a scientific text intended for scientists only but a product of more general use which existed in several copies for several users. This would suggest that the version found in Dunhuang is one example among others of the copied original. As we have noted, the calligraphy is not of imperial standard. Since the manuscript found in Dunhuang has two consecutive sections on the same paper support, the purpose of such scroll could have been to help travellers or warriors on the Silk Road who needed both predictions of the future from the aspect of the clouds and assistance in their travel from the aspect of the night sky. But the high quality of the paper and the importance and sensitivity of the subject-matter argues against this. It is a mystery and, unless we discover similar documents, we might never know its original purpose.

3. CONCLUSION

At the end of this paper, it is legitimate to underline again the importance of the Dunhuang star atlas, S.3326.

It has a special position in the history of astronomy, as it is the oldest extant graphical star atlas known from any civilisation. There is no equivalent either in Western Europe or in any other civilisation. Though it was found at the edge of the central Chinese empire, a region open to different influences and not always controlled by the Chinese, the precious document is conceived in the purest Chinese astronomical tradition. It is probably one of the most synthetic documents that encompasses information of different origins for the use of scientific astronomy as well as divination purposes.

First, it is the first known pictorial presentation of the traditional Chinese constellations. Individual stars, more numerous than in Ptolemy catalogues, are represented and grouped in constellations. It gives us a full representation of the Chinese sky, in strict accordance with all previous known catalogues, retaining, by use of different colours, the old tradition of attributing to three different schools the naming and description of the different asterisms. The information on the star positions is delivered using a careful systematic method that makes use of accurate projection methods. This is unique considering the period of the document and in all points similar to present-day techniques. The overall accuracy (of the order of a few degrees) is surprising for a document from an early epoch and considering the relatively small dimension of the paper roll.

It also includes additional texts with information relative to a conventional calendar (the position of each lunar month in the seasons and within the Jupiter cycle) as well as some specific astronomical conjunctions within each month. These texts are also part of the ancient Chinese astronomical tradition as they are only slightly different versions of known separated sources, respectively the *Yueling* (not older than -240), the *Jinshu* (with a redaction around +635) and the probably later *Kaiyuan Zhanjing* (dated +729).

The source of S.3326 is probably the early Chinese lists of stars such as those compiled in the third century Chen Zhuo catalogue. Based on different arguments, the dating of the star atlas (649-684) shows that it could have been originally drawn by Li Chunfeng around ~+650, though the lack of its front cover and any other evidence does not allow us to confirm this.

Nonetheless S.3326 as we have it today was serendipitously preserved in a hidden cave for almost a millennium and this makes it a unique witness of the sky as it was represented under the Tang.

4. APPENDIX

7.1 The Orion stellar region (map 5)

The sky region displayed on map 5 (fourth lunar month) extends from -30° to $+40^{\circ}$ in declination (Fig. 3 and Table 4). Right ascension increases from ~ 50 to 100° , right to left, i.e. west is to the right of the map, east to the left. At the difference of most of the other maps, a major constellation can be recognised: *Shen* \approx or Orion, a rare case where a constellation seen by the ancient Chinese is similar to what we are used to in the Western world.

The map contains 109 stars, grouped in 20 Chinese asterisms (see Table 4). The northern feature is Wuche 五车 and Sanzhu 三炷, both forming Auriga. The two mansions Zui 觜 and Jing 井 are easily found south of it. Shenqi 参 簱 and, more South, Shen (also a xiu) comprise the brightest stars of Orion. Three not encircled, hazy, red stars form the group named Fa 伐, but here no label is present; they represent the multiple star θ Ori and maybe also the M 42 (Orion) nebula visible by naked eye. To the southeast of Shen , but located too far north by about 10° , one finds the star Yeji (β CMa), surrounded by a crown of 11 stars. It is noticeable that this crown (asterism Junshi 军市) is formed of faint stars that a modern naked eye could hardly distinguish (visual magnitude around 6). However the very bright star Lang 猿 (α CMa or Sirius) is not related to Yeji and is found on map 6. The modern constellation Lepus is here spread into several small asterisms, all at about the same declination, which is not correct. Finally two groups of two stars (Zi $\mathit{\Xi}$ and $\mathit{Zhangren}$ $\mathit{\pm}$ L) are identified

as belonging to constellation Columba, but in this case they are also drawn too far north as compared to Ce 厕, Junjing 军井 and Ping 屏.

This chart, the drawing of which is quite clear, shows nevertheless that the author had difficulties placing the southernmost stars of the zone. The constellations which are best represented are those along the celestial equator (declination 0°). Several stars and asterisms which are described in the *Jinshu* are absent from this map: within *Wuche* the asterisms *Tianhuang* 天潢 and *Xianchi* 咸池; south of *Wuche* the star *Tianguan* 天关; the asterisms *Siguai* 司怪 and *Wuzhuhou* 五渚候.

Calendar text (2 columns left)

From the 12^{th} degree of Bi to the 15^{th} degree of Jing, the astral position is Shen. It is Shichen, the sinking (or fructification). It is said that at the 7^{th} lunar month, the ten thousands livings are full of force and blossoming, the yin spirits deepen and are heavy; the ten thousands livings fructify. For this, it is called Shichen. It is part (of the state) of Wei.

自毕(?) 十二度 至井十五度, 。。。

Culmination text (3 columns bottom)

The fourth (lunar) month, the Sun meets the mansions Bi and Zhu, at dusk the mansion Yi culminates, at dawn the mansion Nii culminates.

四月 - 日會畢觜 - 昏翼中 - 旦女中

7.2 The circumpolar map (map 13)

The circumpolar map (Fig. 4) is the richest in terms of the number of objects it displays, namely 144 stars. This marks the attention with which Chinese astronomers observed this northern part of the sky, supposed to be seat of the emperor, his family, court and officials. On the Dunhuang maps, the names of all asterisms are easily read therefore identification is not dubious, insomuch as the author of the map is correct.

The map extends over 40° in declination (from about 50° to 90°). A major role is played by the polar (or pivot) star, around which the sky seems to be revolving. On the S.3326 atlas, this star is not specially indicated. A red, hazy spot, not encircled in black, could be it. The asterism Sifu 四辅, a group of four stars representing the four advisors to the Emperor is close to this spot, on its west side, but does not surround it. The emperor sits in the Purple Palace (Zigong). The palace is surrounded by an eastern (7 stars, left on the map) and a western (8 stars, right on the map) wall, constituting Ziwei, one of the three enclosures (yuan) of the Chinese sky. A number of high officials, commodities such as grains, or rooms such as kitchens or bedrooms are also represented in the sky (see Table 5). Over the three asterisms named kitchen (chu) in the Chinese sky, two are found on the circumpolar map: Tianchu 天厨 and Neichu 内厨 (the latter without a name on the map, see below).

The Northern Dipper (*Beidou*, 北斗) is well recognised at the bottom of the map. Contrarily to the situation corresponding to the present epoch, the alignment between α and β UMa does not lead to the polar star and even does not enter the *Ziwei* region. Some ambiguity also exists for the one-star asterisms *Xiang* 相 and *Taiyangshou* 太陽 守, which are not located accurately south of the Dipper if they are identified with χ and ψ UMa respectively, as suggested by Sun & Kistemaker (Sun and Kistemaker, 1997). They are better identified respectively with 5 CVn and χ UMa as proposed by Ho (Ho, 1966).

Near the Southern gate of *Ziwei*, a group of six stars raises a question: they are labelled *Tianyi* (天一) and *Taiyi* (太一), *Tian* (天) and *Tai* (太), plus two unnamed stars just "above" δ UMa which we identify with *Neichu* (内厨). The stars *Tianyi* and *Taiyi*, North of ϵ UMa, translated literally as "celestial unique or celestial unity" and "great unique or supreme unity" respectively. Their names refer to a supreme quality, indicating they were once polar stars ¹⁹. Two stars, *Tai* and *Tian*, North East of ϵ UMa, are not mentioned in previous catalogues. ²⁰ Is the confusion on the Dunhuang atlas a copying error? Suggestions have been made of an inversion with two other asterisms but also of a misinterpretation with two different positions of the pole in the past (Maeyama, 2002).

An unnamed asterism is located between Tianhuang 天潢 and Gouchen 狗陈 (upper part of the map), it is red, circled in black. Thus it may belong to the Shi Shi catalogue, and is likely δ UMi. The name Gouchen on the map refers to a single star (in red), α UMi, (the present-day polar star) and not, as usual, to an asterism of 5 stars. Within Beiji 北极, an important asterism since it represents the North Pole office, the second red star, named Di (emperor) by the Chinese, but without name on the map, is identified with β UMi, which was also once approximately the polar star (together with κ Dra) around -1000.

Altogether, the S.3326 circumpolar map is well documented. There are however several imperfections: - the shape of Beidou with respect to the Ziwei walls differs from that displayed on the Suzhou map or from any modern map of the sky. The largest displacements affect the extreme stars, η UMa and α UMa (see Figure 6b). It

is because of this wrong position that the alignment α - β UMa is poorly oriented.

- the asterism *Gouchen* is not represented in full and the star we identify with α UMi is here the bottom star of the handle (Gang) of *Huagai* 華蓋 instead of being the brightest star of *Gouchen*. Some asterisms (*Wudi* 五帝, *Zhaofu*) also listed in the *Jinshu* are absent on S.3326.

5. ACKNOWLEDGEMENTS

We are indebted for their remarks and contributions to: Barbara Borghese, Karine Chemla, Vincent Durand-Dastets, Imre Galambos, Isaia Iannaccone, Marc Kalinowski, Zhang Guangda, Bernadette Zhu.

6. NOTES

1

¹ The International Dunhuang Project (IDP) was started in 1994 to promote the study and preservation of the archaeological legacy of the Eastern Silk Road through international cooperation. Its directorate is based at the British Library (see http://idp.bl.uk).

² The dates are given in the so-called astronomical system where year -1 corresponds to 2 BC (or 2 BCE) and year +1 to AD 1 (or 1 CE).

³ The Chinese government cleared only the Chinese manuscripts leaving the remaining Tibetan manuscripts behind, and they are now in collections throughout Gansu Province. The Stein collection was divided between the British Museum and the Government of India, co-sponsors of his expedition, and part of the Dunhuang collection is in the National Museum, India. The Japanese collections were dispersed and a large part are now in the National Museum of Korea in Seoul.

⁴ The manuscripts in the British Museum became part of the British Library collection at the establishment of the latter institution in 1972. S.3326 is now preserved in the Asian, Pacific and African Collections of the British Library.

⁵ Following Giles's retirement in 1940 and the initial offering of the manuscript for publication in 1947, see Frances Wood. "Two Thousand Years at Dunhuang" in S. Whitfield and F. Wood (eds.), 1996. Dunhuang and Turfan: contents and conservation of ancient documents from Central Asia. London. 5.

⁶ Personal correspondence with John Moffett of the Needham Research Institute, 9 January 2007.

⁷ Chinese characters are given here in their simplified form together with their standard 'pinyin' transcription in latin alphabet (marked in italics)

⁸ Their precise origin is still an enigma and their relation to the Moon is not documented. However, these constellations are constantly used throughout Chinese history as precise markers of the positions of heavenly bodies during the seasons.

⁹ For those not familiar with the convention, during the reign of any emperor, characters that made up the emperor's personal name were not allowed to be used in their standard form. The characters were changed slightly – usually by omitting or adding a stroke. This is known as the 'taboo' form of the character. After this death, the 'taboo' forms of any of the characters in his name – not just his whole name - were used until the end of the dynasty. The consistent use of taboo characters in all documents is not absolutely certain, but the fact that a taboo form is used in this document suggests the rule was being followed.

¹⁰ From a study carried out by Anna-Grethe Rischel (National Museum of Denmark) who remarks that the fibres are "particularly long and fine ".Complete images of the manuscript and fiber images are shown on IDP, direct link http://idp.bl.uk/database/oo_loader.a4d?pm=Or.8210/S.3326

The roller has been lined with acid-free Japanese tissue paper to protect the object from acid migration. The Kraft lining extends to both end maps. Due to the lack of written surviving documentation it is impossible to trace the history of conservation of the object, so our remarks can only be based on transmitted knowledge and visual observation. Using transmitted light it is possible to observe a long patch running along the whole length of the scroll. This patch has an irregular shape with non-defined margins. This might suggest that the patch is contemporary with the object, and was obviously not removed when the lining was applied. Other evidence to support this is represented by the fold lines, which can be observed in some areas. This fold runs through the patch and along the objects in a continuous manner suggesting that the patch has indeed been in place for a long time although not conclusive in respect to a precise dating. There is evidence of other small patches along the manuscripts although some were removed as we could only observe their shape in the imprint they left in the paper." Description by Barbara Borghese, IDP UK and European Project Manager (private communication).

¹² The Chinese degrees are defined according to the mean year duration (325,25 days) and therefore 365,25 Chinese degrees corresponding to 360 European degrees.

¹³ Ho, 1966, *Jinshu*, Chap XI, 113-120.

¹⁴ The correlation coefficient R is the Pearson least-square fit parameter with value R=1 for a perfect fit and R=0.76 and 0.68 for a random probability of 0,01% and 0,1% respectively.

¹⁵ Translation by Imre Galambos (British Library). He also notes that the first part of the compilation of *Lushu Chunqiu*, sponsored by Lü Buwei in the mid-third century BC, is concerned with the correlation of colours and the workings of the universe.

The mention found here only differs from the one in the "*Nine Chapters*" by the use of "*yan*" (says) instead of "*an*" (comments) and the absence of "with respect" (K. Chemla, private communication)

¹⁸ A star catalogue, previously part of Shi Shen's works, a copy of which is preserved in Kyoto, seems to contain illustrations of asterisms within the Chinese mansions. We have not seen this manuscript and can only quote Fung Kam Wing (2003).

¹⁹ An early discussion of ancient North pole stars can be found in de Saussure (1930), 494-525.

²⁰ No mention is made in the *Jinshu* (Ho, 1966) nor in the Han catalogues (Sun and Kistemaker, 1997).

9. REFERENCES

Aslaksen, H., 2003, The Mathematics of the Chinese Calendar, http://www.math.nus.edu.sg/aslaksen/calendar/Aubourg, E., 1995. La date de conception du temple d'Hathor à Dendérah. *Bulletin de l'Institut français d'archéologie orientale*, 95, 1-10.

Beer, A.,. Ho, Peng Yoke, Lu, G. D., Needham, J., et al., 1961. Vistas in Astronomy, 4, Oxford. 3-38.

Biot, J. B., 1862. Etudes sur l'astronomie indienne et sur l'astronomie chinoise. Paris, (new ed. 1969), 229-32

Bonnet-Bidaud, J. M., and Praderie, F., 2004. Star charts on the Silk Road: astronomical star maps in ancient China. In Whitfield, S., with Sims-Williams, U. (eds.). *The Silk Road: Trade, Travel, War and Faith.* London, The British Library. 81-90

Brend, B., 1994. A Reconsideration of the Book of Constellations of 400/1009-10 in the Bodleian Library. Mazda Pub., Costa-Mesa, 89-93

CASS (Chinese Academy of Social Sciences, Institute of Archaeology), 1980. *Zhongguo Gudai Tianwu Wenwu Tuji*, Album of Relics of Ancient Chinese Astronomy. Beijing. 8, 57.

Chavannes, E., 1895. Les Mémoires Historiques de Se-Ma Ts'ien, Paris, Maisonneuve (new ed. 1967)

Chavannes, E., 1913. L'instruction d'un futur empereur de Chine en l'an 1193. *Mémoires concernant l'Asie Orientale*, **1**, 16-64.

Chemla, K., and Guo Shuchun, 2004. Les Neuf Chapitres. Paris, Dunod. 66.

Couvreur, S., 1913. Li Ki. Ho Kien Fu, Imprimerie de la mission catholique.

de Saussure, L., 1930. Les origines de l'astronomie chinoise. Paris, Maisonneuve.

Deng Wenkuan, 1996. Dunhuang tianwen lifa wenxie ji xiao. Jiangsu guji chubanshe. 58ff

Deng Wenkuan, 2002. Dunhuang Tulufan tianwen lifa yanjiu. Lanzhou, 25-37.

Deng Wenkuan and Liu Lexian, 2003. Uranomancie. In Kalinowski, M. (ed.). *Divination et société dans la Chine médiévale*. Paris, Bibliothèque Nationale de France. 76-77.

Duke, D. W., 2006. Analysis of the Farnese Globe. Journal for the History of Astronomy, 37, 87-100.

ESA, 1997. The Hipparcos and Tycho Catalogues. ESA SP-1200

Feng Shi, 2001. Archeoastronomy in China. Beijing, China Social Science Documentation Publishing House.

Fung Kam Wing, 2003. 'A critical study of the Shi shi xing guan bu zan'. Study of Ancient Chinese Books and Records of Science and Technology. Zhengzhou. 124-131

Gaubil, A., 1819. Histoire de l'astronomie chinoise depuis le commencement de la monarchie jusqu'en l'an 206 avant J.-C.. In *Lettres Edifiantes*, **XIV**. Lyon. 347.

Giles, L., 1957. Descriptive catalogue of the Chinese manuscripts from Tunhuang in the British Museum. London

Gingerich, O., 1983. *The New Encycopaedia Britannica* (15th edition). Chicago, Encyclopedia Britannica., 223 Hamilton, J., 1986. Introduction. In *Manuscrits ouïgours des IXe-Xe siècles de Touen-houang*. Peeters-France Ho Peng Yoke, 1962. *Vistas in Astronomy*, **5**, Oxford. 127-225.

Ho Peng Yoke, 1966. *The astronomical chapters of the Chin Shu*. Paris, Mouton & Co. The astronomical chapters of the *Jinshu* are a unique case where a full translation is available.

Hockey, T. (ed.). 2007. Biographical Encyclopedia of Astronomers. New York, Springer. 695-696.

Iannaccone, I., 2002. A Jesuit scientist and ancient Chinese heavenly songs. In Chan, A.K.L., Clancey, G.K. and Hui-Chieh Loy. (eds.), *Historical perspectives on East Asian science, technology and medicine*. Singapore, World Scientific. 299-316.

Kalinowski, M. (ed.). 2003. Divination et Société dans la Chine médiévale. Paris, Bibliothèque Nationale de France

Legge, J., 1885. The Li Chi. New York, University Books (new ed. 1967).

Li Changhao, 1987. Zhongguo Tianwenxue Shi (History of Chinese Astronomy). Beijing. Science Publishing House, 45.

Ma Shichang 马世长, 1983. Dunhuang xingtu de niandai (Dating of the Dunhuang chart). Dunhuang Wenwu yanjiusuo, 367-372.

Maeyama, Y., 2002. The Two Supreme Stars, Thien-i and Thai-i and the Foundation of the Purple Palace. In Ansari, S.M. (ed,). History of Oriental Astronomy. Dordrecht. 3-18.

Maspero, H., 1929. L'astronomie chinoise avant les Han, *T'oung Pao* (Tong Bao), **26**, 267-356. The lost texts were titled *Tian Wen* (天文) for Shi Shen and *Tian Wen Xing Zhan* (天文星占) for Gan De.

Miyajima, K., 2002. Projection Methods in East Asian Star Maps. In Ansari, S.M. (ed.). *History of Oriental Astronomy*. Dordrecht. 59-65.

Needham, J., 1959. Science and Civilisation in China: Mathematics and the Sciences of the Heavens and the Earth (Vol. III). Cambridge, Cambridge University Press.

Pan Nai 潘鼐, 1989. Zhongguo hengxing guance shi. Shanghai, Scholar Press.

Rawson, J. (ed.). 1997. Mysteries of Ancient China. London, 17, 132, 139.

Rong Xinjiang, 1999-2000. The Nature of the Dunhuang Library Cave and the Reasons for its Sealing. *Cahiers d'Extreme Asie*, **11**, 247-275.

Schaefer, B. E., 2005. The Epoch of the Constellations on the Farnese Atlas. *Journal for the History of Astronomy*, **36**, 168-96.

Stephenson, R., 1993. Stargazers of the Orient, New Scientist, 1854, 32-34.

Sun Xiaochun, and Kistemaker, J.,1997. The Chinese Sky during the Han: Constellating Stars and Society. Leiden, Brill.

Wellesh, E., 1959. An Early al-Sufi manuscript in the Bodleian Library in Oxford: a Study in Islamic Constellation Images. *Ars Orientalis* III, 1-26

Whitfield, P., 1995. Mapping the Heavens. London. 22-24.

Whitfield, S., with Sims-Williams, U. (eds.), 2004. *The Silk Road: Trade, Travel, War and Faith.* London, The British Library. 300.

Xi Zezong, 席泽宗, 1966. Dunhuang xingtu 敦煌星圖 (The Dunhuang star chart). Wenwu, 3, 27-38.

Xia Nai 夏鼐, 1982. Zhongguo keji shi tansuo, Guo ji ban.

Zhou Xiaolu, 2004. Bu Tian Ge Yan Jiu. Beijing, Zhongguo shu dian.

11. TABLES

11.1 Table 1.

The calendar texts and comparison to Needham (1959).

11.2 Table 2.

The culmination texts.

11.3 Table 3.

The projection results.

11.4 Table 4.

Content of map 5 (the Orion region).

11.5 Table 5

Content of map 13 (the North circumpolar region).

12. FIGURES

12.1 Figure 1

The complete star atlas. The last section of the Or.8210/S.3326 British Library manuscript, showing the 12 star maps (from right to left, top to bottom), followed by the circumstellar map and ending with the drawing of a bowman in traditional clothes. The total dimension is 2100 mm in length and 244 mm in width.

12.2 Figure 2

Part of the S.3326 first section (cloud divination texts). Columns 41 to 44 are shown, 41 to the right. The text (fully translated in the sect. 5.1 of the present paper) includes a reference to the possible author of S.3326, the astronomer Li Chunfeng (text in frame).

12.3 Figure 3

The Orion star map (map 5, lunar month 4th). The map shows the recognizable western constellation, Orion, and includes additional calendar texts (on left) and culmination texts (at bottom).

12.4 Figure 4

The North circumpolar region (map 13). The map displays the polar region down to celestial latitude of $\sim +50^{\circ}$.

12.5 Figure 5

- a- The regression factors and residuals (Orion, map 5). Least-square fit of the measured X-Y positions with a pure cylindrical-projection. Note the very good correlation in the vertical scale (Y-declination)
- b- Computed vs Measured positions (Orion, map 5). The measured positions from the best fit cylindrical projection (filled circles) are compared to star positions for +700 (open circles with cross). Note the good accuracy in declination.

12.6 Figure 6

- a- The regression factors and residuals (North polar region, map 13). Least-square fit of the measured polar distance (radius) and azimuth with an azimuthal equidistant projection. Note the good azimuth correlation.
- b- Computed vs Measured positions (polar region, map 13). The measured positions from the best fit azimuthal projection (filled circles) are compared to star positions for +700 (open circles with cross). Also shown is the measured uncertainty on the pole position from the best fit (dotted circle) and the different positions of the pole (open squares with cross) at date ~+2000 (α UMi), ~ -1000 (κ Dra) and ~ -2500 (α Dra).

12.7 Figure 7

Datation from the culmination texts. Time difference between the Sun position and the mansion (xiu) indicated in the culmination texts as a function of time. Shown is the mean Sun position indicator, H_{sun} , an average value over the 12 months for each epoch. Note the large error bars reflecting the important dispersion of the monthly values around the mean value. From a polynomial interpolation (thick line), the minimum difference is found at date \sim +85 with an interval (-40 to +220) according to the mean errors (shown by vertical lines).

12.8 Figure 8

The last section of the S.3326 document showing the image of a bowman shooting an arrow in traditional clothes. Judging by the caption to the right of the image, the figure is the god of lightning (Dian Shen 电神). The drawing

is followed by what appears to be a title (to the left). The clothing is typical of an imperial functionary and the official hat provides some evidence of the epoch. After the tenth century, it became common for officials to starch their hat flaps so that they stuck out horizontally. This image shows unstarched hat flaps, also suggesting an earlier date.

Table 1: Correspondence between Jupiter stations and Chinese mansions according to the S.3326 maps

Map ¹	Month	S.3326	S.3326	S.3326	S.3326	Needham	Needham
		Jupiter stations	Jupiter Stations Extensions	Chinese mansions ²	Month/	Jupiter stations ⁴	Lunar mansions 4
				(from West to East)	Branch/State ³		
1	12	Xuan Xiao	from 8 th ° of Nü to 15 th ° of Wei	Xu, Wei(12)	11 / zi / Qi	5. Xuan Xiao	Nü, Xu, Wei
2	1	Zou Zi	from 16 th ° of Wei to 4 th ° of Kui	Shi, Bi(14)	- / hai/Wei	6. Qu Zi	Shi, Bi
3	2	Jiang Lou	from 5 th ° of Kui to 6 th ° of Wei	Kui, Lou	- / xu/Lu	7. Jiang Lou	Kui, Lou
4	3	Da Liang	from 7 th ° of Wei to 11 th ° of Bi	Mao, Bi(19)	8 / yu / Zhao	8. Da Liang	Wei ⁵ , Mao, Bi
5	4	Shi Chen	from 12 th ° of Bi to 15 th ° of Jing	Zui, Shen, Jing	7 / shen/ Wei	9. Shi Chen	Zui, Shen
6	5	Chun Shou	from 16 th ° of Jing to 8 th ° of Liu	Gui, Liu	- / wei / Qin	10.Chun Shou	Jing, Gui
7	6	Chun Huo	from 9 th of Liu to 17 th o of Zhang ⁶	Xing, Zhang	5 / wu / Zhou	11. Chun Xin	Liu, Xing, Zhang
8	7	Chun Wei	from 18 th ° of Zhang to 11 th ° of Zhen	Yi, Zhen	- / si / Chu	12. Chun Wei	Yi, Zhen
9	8	Shou Xing	from 12 th ° of Zhen to 4 th ° of Di	Jiao, Kang	3/chen/Zheng	1. Shou Xing	Jiao, Kang
10	9	Da Huo	from 5 th ° of Di to 9 th ° of Wei	Di,Fang,Xin,Wei(6)	- / mao / Song	2. Da Huo	Di, Fang, Xin
11	10	Xi Mu	from 10 th ° of Wei to 12 th ° of Dou ⁷	Ji, Dou	- / yin / Yan	3. Xi Mu	Wei, Ji
12	11	Xing Zhi	from 12 th ° of Dou ⁶ to 7 th ° of Nü	Niu, Nü	-/chou/Wu-Yue	4. Xing Ji	Dou, Niu

,

¹ The Dunhuang S.3326 maps are numbered 1 to 12, according to their order in the document, map 1 corresponding to the Winter solstice.

² Chinese mansions (*xiu*) with same pinyin names [as Bi(14), Bi(19)] are distinguished by their order number as in Needham (1959), Fig. 91, p. 243.

³ Lunar month used for predictions and name of the corresponding state as indicated in the astrological text

⁴ Correspondence between Jupiter stations (ci) and Chinese mansions (xiu) from Needham (1959), Fig. 91 (p. 243) and Table 34 (p. 403)

⁵ The *xiu* Wei(17) is absent from the S.3326 map

⁶ Apparent copyist error introducing a very unequal station (see text)

⁷ Between month 10 and 11, the station extension is noted with the same degree on the map (from 12th ° of Dou) instead of increasing by one degree as in the other extensions.

Table 2. Culmination texts: positions of the sun and culminations in lunar months

Map	1	2	3	4	5	6	7	8	9	10	11	12
Lunar Month	12	1	2	3	4	5	6	7	8	9	10	11
Major Western	Cygnus-	Andromeda-	Aries –	Perseus-	Auriga-	Cancer-	Leo -	Virgo -	Bootes-	Serpens-	Herculus-	Lyra-
Constellations	Pegasus-	Pegasus-	Cetus -	Taurus-	Orion-	Canis	Hydra	Corvus	Virgo	Ophiucus-	Ophiucus-	Aquila-
on S.3326	Aquarius	Pisces	Andromeda	Eridanus	Lepus	Major - Gemini		CanesVenatici	Lupus	Scorpius	Sagittarius	Capricornus
S.3326												
Chinese mansions	Xu	Shi	Kui	Mao	Zui	Gui	Xing	Yi	Jiao	Di	Ji	Niu
(xiu) ¹ on S.3326	Wei (12)	Bi (14)	Lou	Bi (19)	Shen Jing	Liu	Zhang	Zhen	Kang	Fang Xin Wei (6)	Dou	Nü
Sun conjunction	Nü Xu	Shi	Kui	Wei(17) ² Mao	Bi (19) Zui	Jing Gui	Xing	no text	Jiao	no text	Wei (6) Ji	no text
Dusk culmination	Kui Lou	Shen	Liu Xing	erased?	Yi	?? Kang	Fang	no text	Niu	no text	Kang ³	no text
Dawn culmination	Di	Wei (6)	Niu	erased?	Nü	Wei(12)	Kui	no text	Zui	no text	Xing	no text
YUELING ⁴												
Sun conjunction	Nü	(Ying)Shi	Kui	Wei (17)	Bi (19)	Jing	Liu	Yi	Jiao	Fang	Wei(6)	Dou
Dusk	Lou	Shen	??	Xing	Yi	Kang	Huo/Xin ⁵	JianXing	Niu	Xu	Wei(12)	Bi(14)
Dawn	Di	Wei (6)	Dou	Niu	Nü	Wei(12)	Kui	Bi(14)	Zui	Liu	Xing	Zhen

¹ Chinese mansions (xiu) in pinyin transcriptions are given from West to East on the maps (right to left). Mansions with same pinyin names [as Bi(14), Bi(19)] are distinguished by their order number as in Needham (1959), Fig. 91, p. 243.

² Wei (17) is the only *xiu* missing graphically in the star atlas. A character in the eastern part of panel 3 could be *Wei* but with a mistake.

³ Does not correspond to a possible astronomical configuration, possible copying error

⁴ From J. Legge, « The Li Chi », (1885, new edition 1967), Univ Books, New-York; see also F. Couvreur (1913), « Le Li Ki », ed. Ho Kien Fu

⁵ The term « huo » (火) also designates the xiu « xin » (心)

Table 3. Computed scales and projections of the Dunhuang maps

	Map 1	Map 2	Map 5	Map 13
Input stars ¹	19	12	17	22
Selected stars ²	16	10	15	19
Right Ascension (RA) fit	Horizontal	Horizontal	Horizontal	Azimuthal
Scale factor (d°/cm)	4.40	4.24	4.56	1.05
Mean residuals (d°)	3.54	4.63	2.26	1.67
Correlation factor ³	0.947	0.957	0.907	0.995
Declination (DEC) fit	Vertical	Vertical	Vertical	Radial
Scale factor (d°/cm)	5.40	7.66	5.28	5,10
Mean residuals (d°)	3.57	4.07	1.61	3.29
Correlation factor	0.974	0.975	0.996	0.919
Correlation factor Mercator	0.972	0.974	0.994	-
Correlation factor Stereographic	-	-	-	0.932
Map dimensions				
Map centre (RA)	308°	344°	73°	-
Map limits (RA)	284 to 332°	321 to 366°	49 to 97°	-
Map extension (RA)	48°	45°	48°	-
Map centre (DEC)	+0.3°	+10°	+8°	87.6°
Map limits (DEC)	-44° to +45	-41° to +61°	-27° to +43°	+90°to +52°
Map extension (DEC)	89°	102°	70°	48°
Geometrical centre (DEC)	-14°	-8°	+5°	

Input stars selected according to their magnitude.

Selected stars for the fit after rejection of largest deviations

The correlation coefficient R is the Pearson least-square fit parameter with value R=1 for a perfect fit and R=0.76 and 0.68 for a random probability of 0,01% and 0,1% respectively

Table 4. Content of the map 5 (Orion region)

MAP: 5

MONTH: 4 (wu yue) XIU: Zhi, Shen, Jing

(The fourth lunar month), the Sun meets with the mansions (xiu) Bi and Zhi (Zui), at dusk the mansion Yi culminates, at dawn the mansion Nü culminates

Note: R= red, list of Shi shi (I); B= black, list of Gan shi (II); W = white, list of Wu Xian shi (III). The lists, labelled I,II,III are found in the book by Sun Xiaochun et Kistemaker (The Chinese Sky during the Han). This book name is abbreviated as SXC. IAU= International Astronomical Union.

	Asterism (pinyin)	Asterism (common	IAU Constella-	Identifi- cation in	Colour (R,B,W) On	Nb of *	Nb of *	Ident. of one	Remarks (between quotes, comments by	Conf. Index
	by α† and from N to S	Chinese name)	tion	SXC	map	(SXC)	on map	star (SXC)	SXC)	(ident.)
1	Wuche + Sanzhu	Five chariots+three poles	Aur	I 37	R	14	14	ι Aur		5
2	Zhuwang	Several princes		II 60	R	6	5	τTau	« 6 * S of Wuche »	5
3	Zuoqi	Left banner	Aur	II 62	В	9	8	κ Aur	« 9 * NE of Siguai »	5
4	Tian zun	Celestial wine cup	Gem	II 59	В	3	3	δ Gem	« 3 * N of xiu Jing »,E of Zuoqi	1
5	Tiangao	Celestial high terrace	Tau	II 63	W	4	4	97 Tau	« 4 * close to xiu Bi ». Note that Bi is on S 3326 map 4	4
6	Jing	Eastern well	Gem	I 114	W	8	8	μ Gem		5
7	Shenqi	Shen banner	Ori	I 82	R	9	6	π Ori		5
8	Zui	Bird beak	Ori	I 112	W	3	3	φ Ori		5
9	Shuifu	Water palace	Mon	II 106	В	4	4	v Ori	« 4 * S of xiu Jing ». Labels are interchanged for Shuifu and Sidu	4
10	Sidu	Four rivers	Ori	II 107	В	4	4	ε Mon	« 4 * S of xiu Jing ». Labels are interchanged for Shuifu and Sidu	4
11	Shen	Warrior-hunter	Ori	I 113	R circled black and red alone	10	10	δ Ori	No label for Shen on the map. The three hazy red stars are Fa, the dagger (no specific label)	5

12	Jiuliu	Nine flags	Ori	I 104	В	9	9	54 Eri?	« 9 * SW of Yujing ». No label on	5
									the map	
13	Yujing	Jade well		I 83	R	4	4	β Eri	A circle of stars close to β ori	5
14	Yeji	Phaesant cock	C Ma	I 88	R	1	1	β C Ма		5
15	Junshi	Soldiers market	Lep	I 87	R	13	11	17 Lep	Surrounds Yeji	5
16	Ping	Toilet screen		I 84	W	2	2	μ Lep	The group is labelled but not at its	2
									place; should be S of Junjing	
17	Junjing	Soldiers well	Lep	II 105	В	4	4	к Lер	« 4 * SE of Yujing »	2
18	Ce	Toilet with a	Lep	I 85	W	4	4	β Lер		5
		shed								
19	Zhangren	Husband man	Col	II 110	В	2	2	ε Col	« 2 *SW of Junshi ». Zhangren and	5
									Zi should be more S of Ce and	
									Junjing	
20	Zi	Son	Col	II 111	W	2	2	β Col	"2 * E of Zhangren" Zhangren and	5
									Zi should be more S of Ce and	
									Junjing	

Total: 20 asterisms and 109 stars

Notes:

1. Asterisms are listed from North to South and from West to East (i.e. by increasing right ascension α)

NI= Unidentified, SXC = Sun Xiaochun, * means star
 Confidence index: from 1 to 5. 5 = very good, 1 = bad

Table 5. Content of the map 13 (North Circumpolar region)

MAP: 13

MONTH: North cicumpolar zone

XIU:

Note: R= red, list of Shi shi (I); B= black, list of Gan shi (II); W = white, list of Wu Xian shi (III). The lists, labelled I,II,III are found in the book by Sun Xiaochun et Kistemaker (The Chinese Sky during the Han). This book name is abbreviated as SXC. IAU= International Astronomical Union.

	Asterism (pinyin) by α↑ and from N to S	Asterism (common Chinese name)	IAU Constella- tion	Identifi- cation in SXC	Colour (R,B,W) On map	Nb of * (SXC)	Nb of * on map	Ident. of one star (SXC)	Remarks (between quotes, comments by SXC)	Conf. Index (ident.)
1	Tianchu	Celestial kitchen	Dra	II 15	В	5	6	δ Dra	" 5 * outside the NE wall of Ziwei"	5
2	Wudizuo	Seats of five Di	Сер	II 4	В	5	5	ү Сер?	« 5 * inside Ziwei below Huagai »; rather E of Huagai	5
3	Chuanshe	Guest rooms		II 17	В	9	7	3947 Cam	« 9 * above Huagai »	5
4	Tianzhu	Celestial pillars	Dra	II 6	В	5	5	? Dra	«5 * inside Ziwei close to the Eastern wall »	5
5	Liujia	Six jia	Cam	II 5	В	6	5	? Cep	« 6 * inside Ziwei near the handle of Huagai »	5
6	Huagai	Canopy of the emperor	Cas	II 3	В	7	7 (+ 6)	? Cas	« 7 * above Tianhuang »; what are the 6? is it Gang? character for Gang absent; see also below.	4
7	Gouchen		UMi	I 60	R	5	6		Classified with Beiji by SXC; could be the handle of UMi in modern terms, ending with α UMi, or the handle of Huagai	5
8	NI 1		UMi		R		1		1 * without character East of Gouchen; could be δ UMi	
9	Tianhuang	High God of Heaven	UMi	II 1	В	1	4	? UMi	« 1* inside Gouchen »; here 4 * two of which belonging to UMi	3
10	Ziwei	Celestial purple palace wall	Dra	I 59	14 R, 1 B	15	15	к Dra	Two walls, E and W, just as for Taiwei	5
11	Zhuxiashi	Officer in charge	Dra	II 7	R	1	1	χ Dra	"1 star inside Ziwei N-E of Beiji"	5

		of communication								
12	Nüshi	Woman officer	Dra	II 8	R	1	1	φ Dra	« 1 * N of Zhuxiashi »; it is rather W of Zhuxiashi	5
13	Tianpei	Celestial flail	Dra	I 7	5 R, 1B?	5	5 or 6	ι Her	Asterism to the extreme left (E) of the map	5
14	Shangshu	Secretary	Dra	II 9	В	5	5	15 Dra	"5 * in the SE of Ziwei"	5
15	Beiji	North Pole Office	UMi	I 60	R	5	4	βUMi	Beiji continues with 3 * drawn in B, without characters. Moreover a R non encircled star slightly erased could be the Pole star	4
16	Sifu	Four advisors	Cam and UMi	II 2	В	4	4	? UMa	« 4 * surrounding the N Pole »; is the N Pole visible?	
17	Neijie	Inner steps	UMa	II 14	В	6	6	2 Dra	« 6 * N of Wenchang »; asterism outside Ziwei to the right of the map (W)	
18	Bagu	Eight species of grains	Cam	II 65	В	8	8	β Cam	« 8 * N of Wuche »; the character after Ba is not easily read; Wuche is not on this map	3
19	Tianchuang	Celestial bed	Dra	II 11	В	6	4	? Dra	« 6 * outside the doors of Zi gong (= Ziwei); SXC likely include the 2 * which I identify as Taiyi et Tianyi. The latter maybe located further right, just above δ UMa	3-4
20	Taiyi	Supreme unity (L'archi-première)		I 62	В	1	1	8 Dra	Unambiguous character. But maybe wrong position. Star discussed by L. de S.aussure	3-4
21	Tianyi	Heavenly unity (La première du ciel)		I 61	В	1	1	7 Dra	Unambiguous character. But maybe wrong position. Star discussed by L. de S.aussure	3-4 cf supra
22	Tai			Not in SXC	В		1	?	1 character, 1* near the S border of the W part of Ziwei	
23	Tian			SXC	В		1	?	Idem On the Suzhou map, these two stars are Taiyi and Tianyi	
24	Sangong(2)	Three excellencies	UMa	SXC	В		3	?	East of Wenchang. Unambiguous character	
25	Tianqiang	Celestial spear	Boo	I 6	R	3	3	к Воо		5
26	Beidou	Northern Dipper	UMa	I 58	R	8	7	α UMa		5
27	Tianli	Great Judge for	UMa	II 12	В	4	4	? UMa	« 4 * inside the scoop of Beidou »	5

		Nobility								
28	Wenchang	Administrative center	UMa	I 57	R	6	5	o UMa	Note: o UMa is not on the map	5
29	Xuange	Halberd	Boo	I 5	R	1	1	λ Βοο	Small problem of declination on the map between η et ξ UMa	5
30	Sangong(1)	Three excellencies	CVn	II 39	В	3	3	24 CVn	« 3 * S of the handle of Beidou »	5
31	Xiang	Prime minister	UMa	I 54	R	1	1	χ UMa	Ident. as χ UMa not correct, should be S of γ UMa	5
32	Taiyangshou	General in charge of the yang valve	UMa	I 55	R	1	1	ψUMa	Ident.of SXC as ψ Uma dubious, ψ UMa should be S of β UMa	?
33	Shi	Eunuch Official	UMa	II 55	В	4	4	? UMa	"4 * N of Taiyangshou"; this star is not N of Taiyangshou, but W.	5
34	Tianlao	Celestial Prison	UMa	I 56	R	6	6	44 UMa		5

Total: 34 astérisms among which 1 unidentified. 142 étoiles (+ 3 in Beiji). All stars on this circumstellar map belong to Shi Shi or Gan Shi.

Notes:

- 4. Astérisms are listed from North to South and going from East to West
- 5. NI= Unidentified, SXC = Sun Xiaochun
- 3. Confidence index: from 1 to 5. 5 =very good, 1 = bad

unhuang

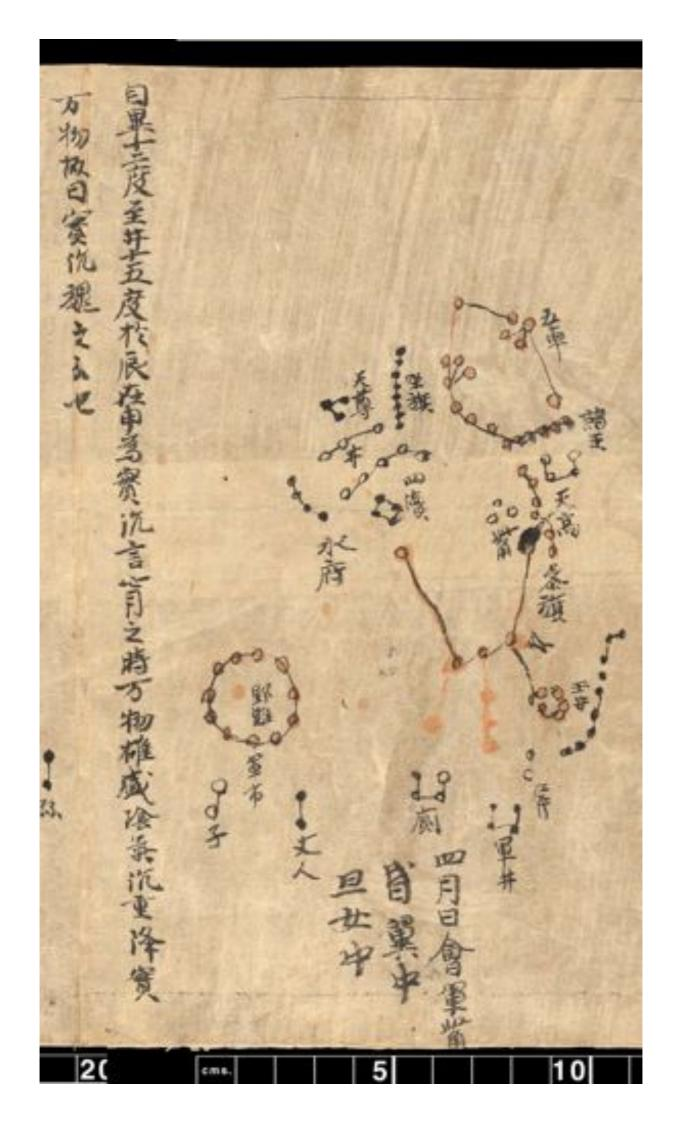


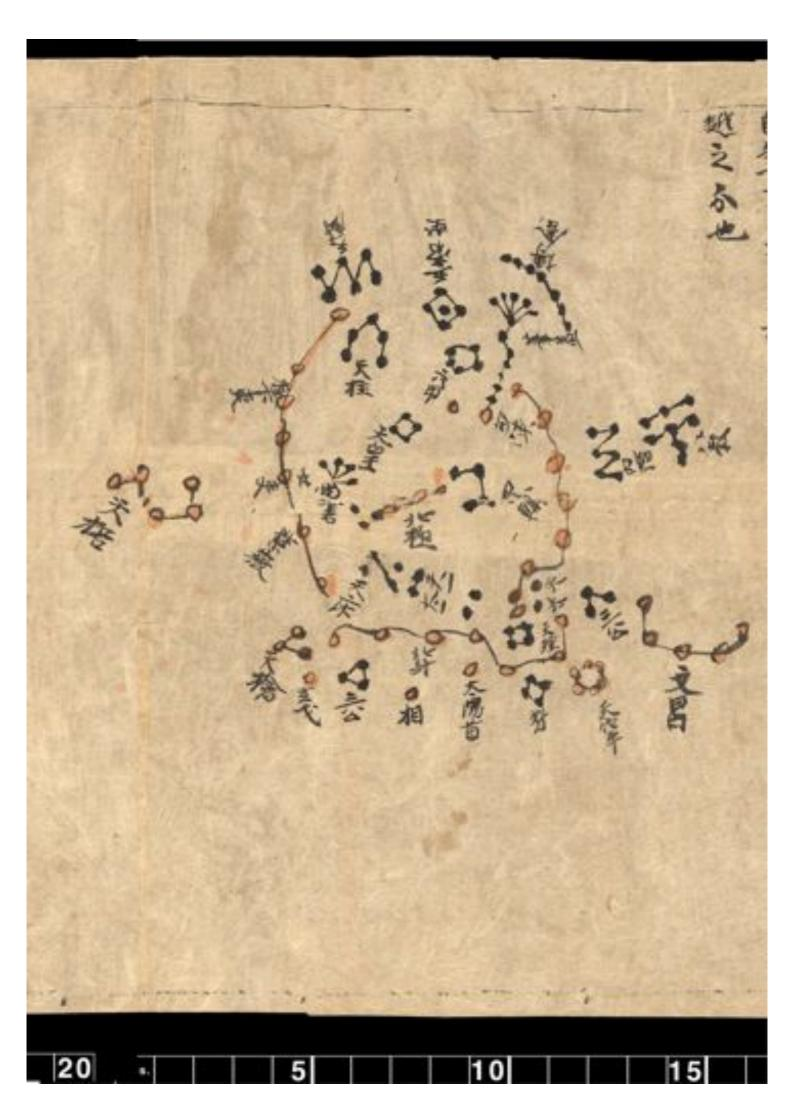


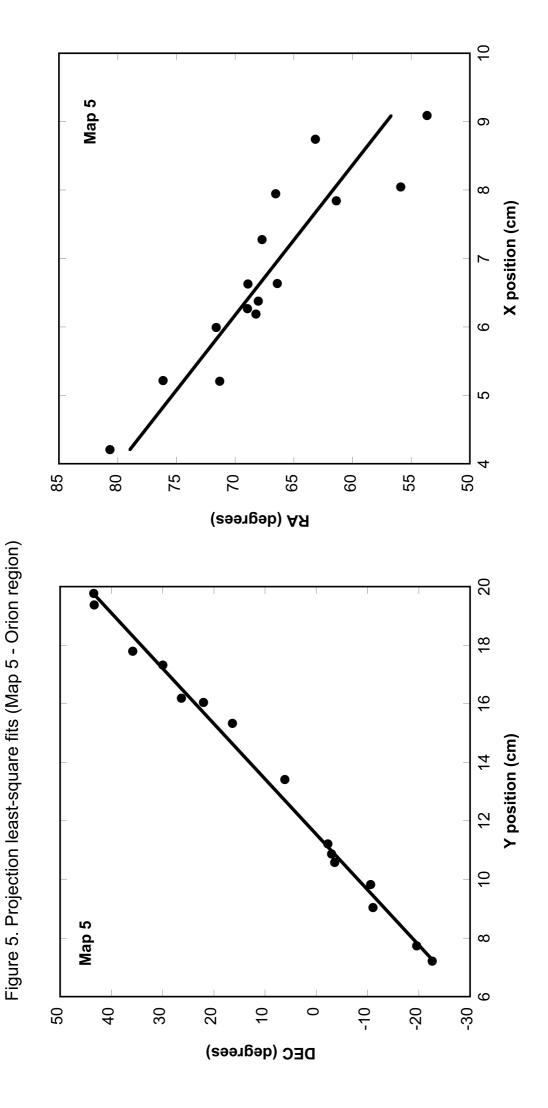
高习者有兵起黑者已有益

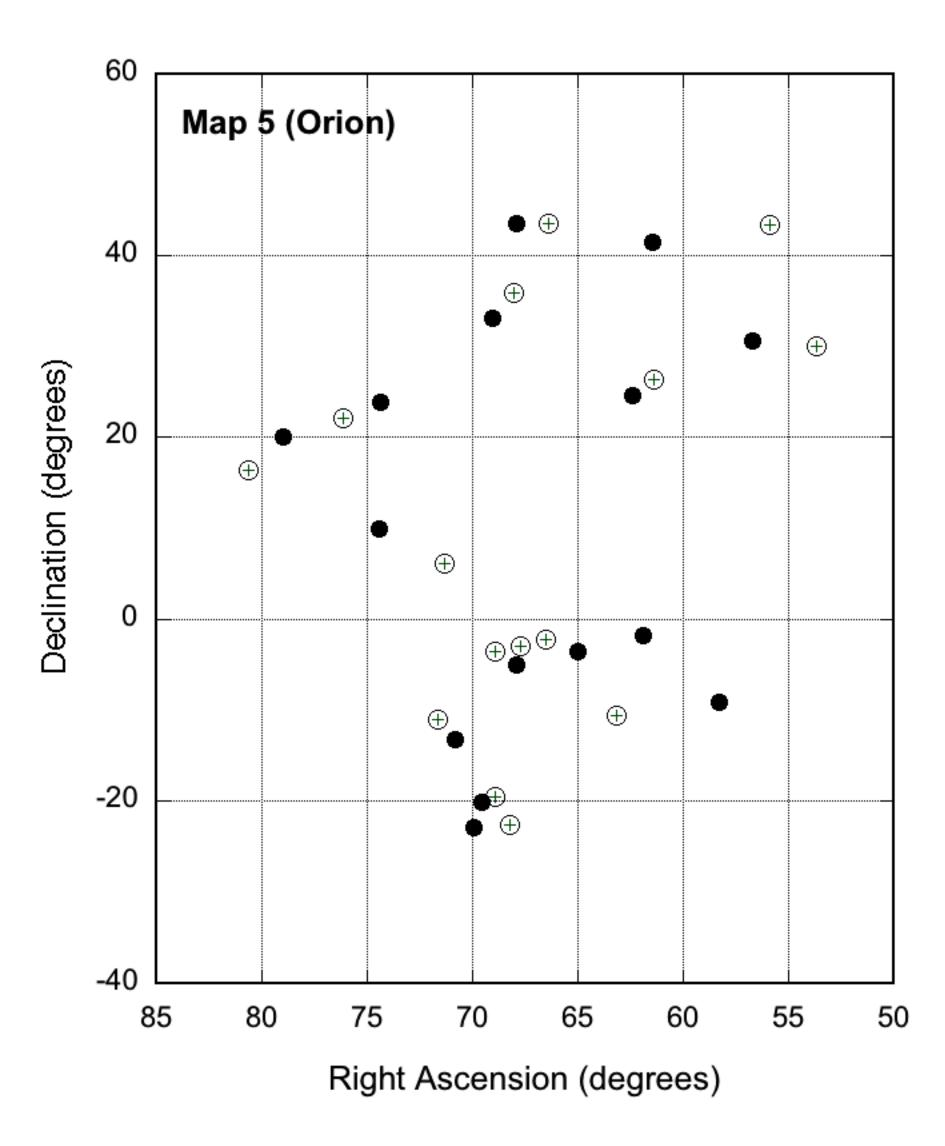
整首者天子之氣也青赤四黑者首主有尖 夏座運 風電化此群色出公及色青者在 一般與也

呂不連己凡近原厚有桑如万丈等斯天直









Map 13 Azimuth (degrees) RA (degrees) ∞ Radius (cm) Map 13 90-DEC (degrees)

Figure 6. Projection least-square fits (Map 13 - North circumpolar region)



